

# A38 Derby Junctions TR010022 Volume 4 4.3 Book of Reference

Regulations 5(2)(d)

Planning Act 2008

Infrastructure Planning (Applications: Prescribed Forms and Procedure) Regulations 2009

April 2019



# Infrastructure Planning

Planning Act 2008

# The Infrastructure Planning (Applications: Prescribed Forms and Procedure) Regulations 2009

A38 Derby Junctions
Development Consent Order 202[]

# **Book of Reference**

Regulation Number:	Regulation 5(2)(d),7
Planning Inspectorate Scheme	TR10022
Reference	
Application Document Reference	4.3
Author:	A38 Derby Junctions Project Team, Highways
	England

Version	Date	Status of Version
2	July 2019	DCO Application



# **Table of Contents**

1	INTRODUCTION14
1.1	Purpose of this document14
2	BOOK OF REFERENCE DESCRIPTION22
2.1	PART 1 DESCRIPTION22
2.2	PART 2 DESCRIPTION22
2.3	PART 3 DESCRIPTION33
2.4	PART 4 DESCRIPTION <u>3</u> 3
2.5	PART 5 DESCRIPTION <u>3</u> 3
3	BOOK OF REFERENCE NOTES44
4.	BOOK OF REFERENCE – PARTS 1 TO 5 <u>1</u> 4
PART	1: Names and addresses for service of each person within Categories 1 and 2 as defined in Section 57 of the 2008 Act
PART	2 (Land outside the Development Consent Order Boundary): Names and addresses for service of each person within Category 3 that would or might make a relevant claim as defined by Section 57 of the 2008 Act 235232
PART	Names and addresses of those persons whose entitlement to enjoy private easements or rights may be extinguished, suspended or interfered with
PART	4: Crown Land interests <u>382</u> 378
PART	5: Special Parliamentary Procedure, Special Category or Replacement Land 384380
List of	Tables
Table 3	1: Relationship with Land Plans and DCO44
Table 3	2: How to use this Book of Reference55



## 1. Introduction

## 1.1 Purpose of this document

- 1.1.1 This Book of Reference relates to an application made by Highways England ('the Applicant') to the Planning Inspectorate under the Planning Act 2008 (PA 2008) for a Development Consent Order (DCO). If made, the DCO would grant consent for the Applicant to undertake the A38 Derby Junctions (the 'Scheme).
- 1.1.2 This Book of Reference lists the plots of land over which the Applicant is seeking powers of compulsory acquisition and powers of temporary possession in the DCO for the purposes of the Scheme. For each plot it identifies whether the Applicant is seeking the power to acquire that plot outright, the power to create and/or acquire permanent rights, or the power to create and/or acquire temporary rights of possession and use. It also lists the persons with land outside the DCO boundary who may be entitled to make a relevant claim for compensation due to the effects of construction or when the new or altered road is in use.
- 1.1.3 This Book of Reference has been prepared and submitted in compliance with Regulation 5(2)(d) of the Infrastructure Planning (Applications: Prescribed Forms and Procedure) Regulations 2009 (the "2009 Regulations"), as amended, and in accordance with the Department for Communities and Local Government guidance 'Planning Act 2008: Guidance related to procedures for compulsory acquisition' (September 2013).
- 1.1.4 As this Book of Reference is part of the application documents it should be read in conjunction with the Lands Plans [TR010022/APP/2.2], the Crown Land Plans [TR010022/App/2.7)], Special Category Land Plans [TR010022/APP/2.3], the Statement of Reasons [TR010022/APP/4.1] and the draft DCO [TR010022/APP/3.1].
- 1.1.5 This Book of Reference is divided into five parts as prescribed by Regulation 7(1) of the 2009 Regulations. Each of the five Parts are summarised in the next chapter, together with a brief commentary on how the requirements in the Regulations have been interpreted and applied to the collation of each Part of the Book of Reference.
- 1.1.6 A detailed description of the Scheme can be found in the 'Introduction to the Application' [TR010022/APP/1.1] and in Chapter 2 of the 'Environmental Impact Assessment' (Part 14a) which forms part of the Environmental Statement [TR010022/APP/6.1].



# 2. Book of Reference description

## 2.1 Part 1 Description

2.1.1 Part 1 of the Book of Reference is described in Regulation 7(1)(a) of the 2009 Regulations, which states:

Part 1 contains the names and addresses for service of each person within Categories 1 and 2 as set out in section 57 (categories for purposes of section 56(2)(d)) in respect of any land which it is proposed shall be subject to:

- i. powers of compulsory acquisition;
- ii. rights to use land, including the right to attach brackets or other equipment to buildings; or
- iii. rights to carry out protective works to buildings.
- 2.1.2 Part 1 of this Book of Reference contains the names and addresses of each person within Categories 1 and 2, as set out in Section 57 of the 2008 Act, along with the area of each plot of land in which the development will be carried out.
- 2.1.3 A person is within Category 1 if the Applicant after making diligent inquiry, knows that they are an owner, lessee, tenant, or occupier of the land. A person is within Category 2 if they are interested in the land or have the power to sell and convey or release the land.
- 2.1.4 The Applicant has taken the cautious approach of seeking powers of compulsory acquisition (or rights of use) in respect of all plots of land required for the Scheme even where it already holds an interest or presumes it holds an interest in the land. This approach has been taken to ensure that it has the right to acquire the interests it needs in the whole of the DCO land even where an unidentified owner later asserts an interest in land which the Applicant believes it owns.

#### 2.2 Part 2 Description

2.2.1 Part 2 of the Book of Reference is described in Regulation 7(1)(b) of the 2009 Regulations, which states:

Part 2 contains the names and addresses for service of each person within Category 3 as set out in section 57

- 2.2.2 Part 2 of this Book of Reference contains the names and addresses (if known by the Applicant) of each person within Category 3, as defined by Section 57 of the 2008 Act. A person is within Category 3 if the Applicant believes that, if the DCO were to be made and fully implemented, they would or might be entitled to make a relevant claim as defined in section 57(6) of the 2008 Act. A relevant claim is a claim under section 10 of the Compulsory Acquisition Act 1965, a claim under part 1 of the Land Compensation Act 1973, or a claim under section 152(3) of the 2008 Act.
- 2.2.3 It is considered that Category 3 also includes:
  - · Certain Category 1 'Owners';
  - All Category 1 'Lessees and Tenants'; and



Any Category 2 interests for land within the DCO boundary.

#### 2.3 Part 3 Description

2.3.1 Part 3 of the Book of Reference is described in Regulation 7(1)(c) of the 2009 Regulations, which states:

Part 3 contains the names of all those entitled to enjoy easements or other private rights over land (including private rights of navigation over water) which it is proposed shall be extinguished, suspended or interfered with.

2.3.2 Part 3 of this Book of Reference contains the names of all those with easements or other private rights over land which it is proposed shall be extinguished, suspended or interfered with as part of the DCO.

#### 2.4 Part 4 Description

2.4.1 Part 4 of the Book of Reference is described in Regulation 7(1)(d) of the 2009 Regulations, which states:

Part 4 specifies the owner of any Crown interest in the land which is proposed to be used for the purposes of the order for which application is being made.

2.4.2 For the avoidance of doubt, any land held by the Applicant no longer constitutes Crown Land. A transfer scheme made pursuant to the Infrastructure Act 2015 states that the "Highways Agency Designated Undertaking" which is defined as the property and rights which were held for the purposes of Relevant Highway Agency Purposes (activities carried out by the Highways Agency or those which concerned functions relating to the highways) is transferred to the Applicant. This includes, for example, all highways in England previously under the jurisdiction of the Highways Agency unless they have been specifically excluded. As the Applicant is not a government department nor does it hold said interests on trust, these plots are not considered Crown Land (as per section 227 of the 2008 Act).

# 2.5 Part 5 Description

2.5.1 Part 5 of the Book of Reference is described in Regulation 7(1)(e) of the 2009 Regulations, which states:

Part 5 specifies land -

- i. the acquisition of which is subject to special parliamentary procedure;
- ii. which is special category land;
- iii. which is replacement land.
- 2.5.2 Part 5 of this Book of Reference specifies land that as part of the DCO is acquired subject to special parliamentary procedure, is special category land or is replacement land.



# 3. Book of Reference notes

- 3.1.1 Part 1 of this Book of Reference provides the area in square metres of all land included in the DCO. Areas have not been repeated in Parts 2 to 5 of this Book of Reference.
- 3.1.2 The term 'approximately' is used before all plot area measurements as these measurements are given in square metres and each measurement is rounded up to the nearest whole square metre.
- 3.1.3 Each plot of land shown in this Book of Reference has been given a unique reference. The first number relates to the Land Plans sheet on which the plot is located. The second number differentiates between different land owners on each plan. The numbers given to each land owner are assigned from west to east. Finally, the letters which suffix the land owner reference are used to differentiate between plots of the same unique owner on that Land Plan from west to east.
- 3.1.4 The description of each plot of land includes reference to the principal land use power(s) sought in the draft DCO in respect of that plot. The table below is provided to explain the relationship between this Book of Reference, the draft DCO [TR010022/APP/3.1], and the Land Plans [TR010022/APP/2.2] and to clarify the powers sought in relation to compulsory acquisition and temporary possession.

Table 3.1: Relationship with Land Plans and DCO

Colour of the plot on Land Plans	Description of the plot in the Book of Reference	Principal land use power sought	Principal relevant DCO Article
Pink	"All interests and rights in"	Compulsory acquisition of all interests and rights in land (including as required, subsoil, surface land or airspace).	Article 23
Blue	"Acquisition of rights over"	Creation and compulsory acquisition of new rights (including where necessary, a right to impose restrictive covenants)	Article 34
Pink and Blue hatched	"Acquisition of airspace above and acquisition of rights over"	Compulsory acquisition of airspace together with the creation and compulsory acquisition of new rights (including, where necessary, a right to impose restrictive covenants) below that airspace.	Article 31



Colour of the plot on Land Plans	Description of the plot in the Book of Reference	Principal land use power sought	Principal relevant DCO Article
Green	"Temporary possession and use of"	Temporary possession and use of land.	Article 33

# 3.2 How to use this Book of Reference

3.2.1 The table below provides a step by step guide to enable any person with an interest in the land to identify how the Applicant's proposals may affect the land in which they have an interest.

# Table 3.2: How to use this Book of Reference

#### Step One

Look at the Land Plans [TR010022/APP/2.2] and find the area (plot(s)) of land in which you have an interest.

#### Step Two

Note the colour and the number of the plot(s).

Using table 3.1 above, the colour of the plot(s) will tell you of the purpose for which it is required.

#### Step Three

Use the plot(s) number to identify where the land is referred to in other DCO Application documents:

#### This Book of Reference -

Which provides a brief description of each plot (including an approximate area measurement) and details of persons who own, lease or otherwise occupy or have an interest in the land.

# The Statement of Reasons [TR010022/APP/4.1] -

Particularly Annex A, which provides details of the purpose for which compulsory acquisition and temporary possession powers are sought and references each plot in the Book of Reference to these purposes.

# The draft DCO [TR010022/APP/3.1] -

Which contains the powers needed to carry out a scheme and includes the powers of compulsory acquisition to assemble the land required that are listed in Table 3.1.



# 4. Book of Reference – Parts 1 to 5



PART 1: Names and addresses for service of each person within Categories 1 and 2 as defined in Section 57 of the 2008 Act

Land	Plot Ref	Description of		Category 1		Category 2
Plans Sheet No.		Land	Owners	Lessees or Tenants	Occupiers	
1	1/1a	All interests in land comprising approximately 330 square metres of highway (A38) and verge	Highways England Company Limited Bridge House 1 Walnut Tree Close Guildford Surrey GU1 4LZ Title: DY74366	-	Highways England Company Limited Bridge House 1 Walnut Tree Close Guildford Surrey GU1 4LZ	-
1	1/1b	All interests in land comprising approximately 3,326 square metres of highway (A38) and verge	Highways England Company Limited Bridge House 1 Walnut Tree Close Guildford Surrey GU1 4LZ Title: DY273702	-	Highways England Company Limited Bridge House 1 Walnut Tree Close Guildford Surrey GU1 4LZ	Western Power Distribution (West MidlandsEast Midlands) Plc Avonbank Feeder Road Bristol BS2 0TB (Co. No. 0360057402366923) (in respect of a high voltage electricity cable and associated apparatus)  Severn Trent Water Limited Severn Trent Centre 2 St John's Street Coventry CV1 2LZ



Land	Plot Ref	Description of		Category 1		Category 2
Plans Sheet No.		Land	Owners	Lessees or Tenants	Occupiers	
						(Co. No. 02366686) (in respect of a water main and associated apparatus)
1	1/1c	All interests in land comprising approximately 9,837 square metres of highway (A38) and verge	Highways England Company Limited Bridge House 1 Walnut Tree Close Guildford Surrey GU1 4LZ Title: DY55584	-	Highways England Company Limited Bridge House 1 Walnut Tree Close Guildford Surrey GU1 4LZ	Western Power Distribution (West MidlandsEast Midlands) Plc Avonbank Feeder Road Bristol BS2 0TB (Co. No. 0360057402366923) (in respect of a high voltage electricity cable and associated apparatus)
1	1/1d	All interests in land comprising approximately 4,247 square metres of highway (A38) and verge	Highways England Company Limited Bridge House 1 Walnut Tree Close Guildford Surrey GU1 4LZ Title: DY273702	-	Highways England Company Limited Bridge House 1 Walnut Tree Close Guildford Surrey GU1 4LZ	Western Power Distribution (West Midlands) Plc Avonbank Feeder Road Bristol BS2 0TB (Co. No. 0360057402366923) (in respect of a high voltage electricity cable and associated apparatus)  Severn Trent Water Limited Severn Trent Centre 2 St John's Street Coventry CV1 2LZ



Land	Plot Ref	Description of		Category 1		Category 2
Plans Sheet No.		Land	Owners	Lessees or Tenants	Occupiers	
						(Co. No. 02366686) (in respect of a water main and associated apparatus)
1	1/1e	All interests in land comprising approximately 528 square metres of scrubland, shrubs, trees and Bramble Brook, south of the A38	Highways England Company Limited Bridge House 1 Walnut Tree Close Guildford Surrey GU1 4LZ Title: DY55584	-	Highways England Company Limited Bridge House 1 Walnut Tree Close Guildford Surrey GU1 4LZ Kier Partnership Homes Limited Tempsford Hall Sandy SG19 2BD	Derby Hospitals Foundation Trust London Road Derby DE1 2QY (in respect of a transfer of land under title number DY375132 containing covenants dated 31 March 2004)
1	1/1f	All interests in land comprising approximately 12,483 square metres of highway (A38) and verge	Highways England Company Limited Bridge House 1 Walnut Tree Close Guildford Surrey GU1 4LZ Title: DY273702	-	Highways England Company Limited Bridge House 1 Walnut Tree Close Guildford Surrey GU1 4LZ	Western Power Distribution (West MidlandsEast Midlands) Plc Avonbank Feeder Road Bristol BS2 0TB (Co. No. 0360057402366923) (in respect of a high voltage electricity cable and associated apparatus)



Land	Plot Ref	Description of		Category 1		Category 2
Plans Sheet No.		Land	Owners	Lessees or Tenants	Occupiers	
1	1/1g	All interests in land comprising approximately 3,503 square metres of highway (A38) and verge	Highways England Company Limited Bridge House 1 Walnut Tree Close Guildford Surrey GU1 4LZ Title: DY27372	-	Highways England Company Limited Bridge House 1 Walnut Tree Close Guildford Surrey GU1 4LZ	Western Power Distribution (West MidlandsEast Midlands) Plc Avonbank Feeder Road Bristol BS2 0TB (Co. No. 0360057402366923) (in respect of a high voltage electricity cable and associated apparatus)
1	1/2	All interests in land comprising approximately 151 square metres of highway (A38) and verge over Bramble Brook	Unregistered / Unknown Highways England Company Limited Bridge House 1 Walnut Tree Close Guildford Surrey GU1 4LZ	-	Highways England Company Limited Bridge House 1 Walnut Tree Close Guildford Surrey GU1 4LZ	Western Power Distribution (West MidlandsEast Midlands) Plc Avonbank Feeder Road Bristol BS2 0TB (Co. No. 0360057402366923) (in respect of a high voltage electricity cable and associated apparatus)  Severn Trent Water Limited Severn Trent Centre 2 St John's Street Coventry CV1 2LZ (Co. No. 02366686) (in respect of a water main and associated apparatus)



Land	Plot Ref	Description of		Category 1		Category 2
Plans Sheet No.		Land	Owners	Lessees or Tenants	Occupiers	
1	1/3a	Temporary possession and use of land and acquisition of rights over land comprising approximately 360 square metres of scrubland, shrubs, trees and culvert (Bramble Brook) south of the A38	Kier Partnership Homes Limited Tempsford Hall Sandy, SG19 2BD Title: DY284679	-	Kier Partnership Homes Limited Tempsford Hall Sandy SG19 2BD	Homes England Arpley House 110 Birchwood Boulevard Birchwood Warrington WA3 7QH (in respect of a restriction on title dated 13 September 2013)
1	1/3b	Temporary possession and use of land and acquisition of rights over land comprising approximately 15,439 square metres of scrubland, shrubs, trees and Bramble Brook, south of the A38	Kier Partnership Homes Limited Tempsford Hall Sandy SG19 2BD Title: DY284679	-	Kier Partnership Homes Limited Tempsford Hall Sandy SG19 2BD	Western Power Distribution (West Midlands East Midlands) Plc Avonbank Feeder Road Bristol BS2 0TB (Co. No. 0360057402366923) (in respect of high voltage electricity cable and associated apparatus)  Homes England Arpley House 110 Birchwood Boulevard Birchwood



Land	Plot Ref	Description of		Category 1		Category 2
Plans Sheet No.		Land	Owners	Lessees or Tenants	Occupiers	
1	1/3c	Temporary possession and use of land	Kier Partnership Homes Limited Tempsford Hall	-	Kier Partnership Homes Limited Tempsford Hall	Warrington WA3 7QH (in respect of a restriction on title dated 13 September 2013) Western Power Distribution (West MidlandsEast Midlands) Plc Avonbank
		comprising approximately 5,279 square metres of scrubland, shrubs and trees south of the A38	Sandy SG19 2BD Title: DY284679		Sandy SG19 2BD	Feeder Road Bristol BS2 0TB (Co. No. 0360057402366923) (in respect of a high voltage electricity cable and associated apparatus)
						Homes England Arpley House 110 Birchwood Boulevard Birchwood Warrington WA3 7QH (in respect of a restriction on title dated 13 September 2013)
1	1/4a	Temporary possession and use of land comprising approximately 74,908 square	Derby City Council The Council House Corporation Street Derby DE1 2FS	-	Derby City Council, The Council House Corporation Street Derby DE1 2FS	Severn Trent Water Limited Severn Trent Centre 2 St John's Street Coventry CV1 2LZ (Co. No. 02366686)



Land	Plot Ref	Description of		Category 1		Category 2
Plans Sheet No.		Land	Owners	Lessees or Tenants	Occupiers	
		metres of parkland (Mackworth Park) and cycleway	Title: DY434203		Sustrans 2 Cathedral Square College Green Bristol BS1 5DD (in respect of cycle way Mickleover Cycle Trail - NCN 54 and NCN 68)	(in respect of a water main and associated apparatus)
1	1/4b	Temporary possession and use of land and acquisition of rights over land comprising approximately 13,901 square metres of parkland and cycleway (Mackworth Park)	Derby City Council The Council House Corporation Street Derby DE1 2FS Title: DY116607	-	Derby City Council The Council House Corporation Street Derby DE1 2FS  Sustrans 2 Cathedral Square College Green Bristol BS1 5DD (in respect of cycle way Mickleover Cycle Trail - NCN 54 and NCN 68)	Western Power Distribution (West MidlandsEast Midlands) Plc Avonbank Feeder Road Bristol BS2 0TB (Co. No. 0360057402366923) (in respect of a high voltage electricity cable and associated apparatus)



Land	Plot Ref	Description of		Category 1		Category 2
Plans Sheet No.		Land	Owners	Lessees or Tenants	Occupiers	
2	2/1a	Temporary possession and use of land comprising approximately 112 square metres of parkland (Mackworth Park) and trees	Derby City Council Council House-The Council House Corporation Street Derby DE1 2FS  Title: DY434203	-	Derby City Council Council House The Council House Corporation Street Derby DE1 2FS	Department for Health and Social Care 39 Victoria Street London SW1H 0EU (in respect of a conveyance with rights relating to access and passage at former Humbleton Farm dated 28 December 1951 registered under title DY116007)
2	2/1b	Temporary possession and use of land and acquisition of rights over land comprising approximately 19,625 square metres of parkland (Mackworth Park), trees, cycleway and footways	Derby City Council Council House_The Council House Corporation Street Derby DE1 2FS Title: DY116607	-	Derby City Council Council House-The Council House Corporation Street Derby DE1 2FS Sustrans 2 Cathedral Square College Green Bristol BS1 5DD (in respect of cycle way Mickleover Cycle Trail - NCN 54 and NCN 68)	-





Land	Plot Ref	Description of		Category 1		Category 2
Plans Sheet No.		Land	Owners	Lessees or Tenants	Occupiers	
2	2/1c	Temporary possession and use of land and acquisition of rights over land comprising approximately 1,276 square metres of parkland (Mackworth Park) and trees	Derby City Council Council House_The Council House Corporation Street Derby DE1 2FS Title: DY116607	-	Derby City Council Council House The Council House Corporation Street Derby DE1 2FS	-
2	2/1d	Temporary possession and use of land comprising approximately 8 square metres of woodland and cycleway south of Greenwich Drive South and west of the A38 Kingsway roundabout	Derby City Council Council House-The Council House Corporation Street Derby DE1 2FS Title: DY116607	-	Derby City Council Council House-The Council House Corporation Street Derby DE1 2FS Sustrans 2 Cathedral Square College Green Bristol BS1 5DD (in respect of cycle way Mickleover Cycle Trail - NCN 54 and NCN 68)	-



Land	Plot Ref	Description of		Category 1		Category 2
Plans Sheet No.		Land	Owners	Lessees or Tenants	Occupiers	
2	2/1e	All interests in land comprising approximately 435 square metres of woodland and cycleway south of Greenwich Drive South and west of the A38 Kingsway roundabout	Derby City Council Council House_The Council House Corporation Street Derby DE1 2FS Title: DY116607	-	Derby City Council Council House The Council House Corporation Street Derby DE1 2FS  Sustrans 2 Cathedral Square College Green Bristol BS1 5DD (in respect of cycle way Mickleover Cycle Trail - NCN 54 and NCN 68)	Western Power Distribution (West MidlandsEast Midlands) Plc Avonbank Feeder Road Bristol BS2 0TB (Co. No. 0360057402366923) (in respect of a high voltage electricity cable and associated apparatus)
2	2/1f	Temporary possession and use of land and acquisition of rights over land comprising approximately 2,839 square metres of parkland, footways and cycleways between	Derby City Council Council House_The Council House Corporation Street Derby DE1 2FS Title: DY434670	-	Derby City Council Council House The Council House Corporation Street Derby DE1 2FS  Sustrans 2 Cathedral Square College Green Bristol BS1 5DD (in respect of cycle	Western Power Distribution (West MidlandsEast Midlands) Plc Avonbank Feeder Road Bristol BS2 0TB (Co. No. 0360057402366923) (in respect of a high voltage electricity cable and associated apparatus)  GTC Utility Construction Limited Energy House



Land	Plot Ref	Description of		Category 1		Category 2
Plans Sheet No.		Land	Owners	Lessees or Tenants	Occupiers	
		Greenwich Drive South and the A38 northbound carriageway			way Mickleover Cycle Trail - NCN 54 and NCN 68)	Woolpit Business Park Woolpit Bury St Edmunds Suffolk IP30 9UP (Co. No. 06271552) (in respect of a high voltage electricity cable and associated apparatus)  Severn Trent Water Limited Severn Trent Centre 2 St John's Street Coventry CV1 2LZ (Co. No. 02366686) (in respect of a sewer and associated apparatus)  Openreach Limited Kelvin House 123 Judd Street London United Kingdom WC1H 9NP (Co. No. 10690039) (in respect of an underground telecommunications cable and associated apparatus)



Land	Plot Ref	Description of		Category 1		Category 2
Plans Sheet No.		Land	Owners	Lessees or Tenants	Occupiers	
2	2/1g	All interests in land comprising approximately 20 square metres of footway, cycleway and parkland south of Greenwich Drive South	Derby City Council Council House The Council House Corporation Street Derby DE1 2FS  Title: DY434670	-	Derby City Council Council House The Council House Corporation Street Derby DE1 2FS	-
2	2/1h	All interests in land comprising approximately 549 square metres of footways, cycleway and parkland between Greenwich Drive South and the A38 northbound carriageway	Derby City Council Council House_The Council House Corporation Street Derby DE1 2FS Title: DY434670	-	Derby City Council Council House-The Council House Corporation Street Derby DE1 2FS  Sustrans 2 Cathedral Square College Green Bristol BS1 5DD (in respect of cycle way Mickleover Cycle Trail - NCN 54 and NCN 68)	Western Power Distribution (West MidlandsEast Midlands) Plc Avonbank Feeder Road Bristol BS2 0TB (Co. No. 0360057402366923) (in respect of a high voltage electricity cable and associated apparatus)  GTC Utility Construction Limited Energy House Woolpit Business Park Woolpit Bury St Edmunds Suffolk IP30 9UP (Co. No. 06271552) (in respect of a high voltage



Land	Plot Ref	Description of		Category 1		Category 2
Plans Sheet No.		Land	Owners	Lessees or Tenants	Occupiers	_
	2/1i	All interests in land comprising approximately 400 square metres of footway, trees and shrubs west of the A38 Kingsway roundabout	Derby City Council Council House The Council House Corporation Street Derby DE1 2FS Title: DY434670	-	Derby City Council Council House-The Council House Corporation Street Derby DE1 2FS	electricity cable and associated apparatus)  Western Power Distribution (West Midlands East Midlands) Plc Avonbank Feeder Road Bristol BS2 0TB (Co. No. 0360057402366923) (in respect of a high voltage electricity cable and associated apparatus)  GTC Utility Construction Limited Energy House Woolpit Business Park Woolpit Bury St Edmunds Suffolk IP30 9UP (Co. No. 06271552) (in respect of a high voltage electricity cable and associated apparatus)
						Severn Trent Water Limited Severn Trent Centre 2 St John's Street Coventry



Land	Plot Ref	Description of		Category 1		Category 2
Plans Sheet No.		Land	Owners	Lessees or Tenants	Occupiers	
	244					CV1 2LZ (Co. No. 02366686) (in respect of a sewer and associated apparatus)
2	2/1j	All interests in land comprising approximately 137 square metres of verge, scrubland, shrubs and trees (Kingsway roundabout A38)	Derby City Council Council House-The Council House Corporation Street Derby DE1 2FS Title: DY3437715		Highways England Company Limited Bridge House 1 Walnut Tree Close Guildford Surrey GU1 4LZ	Western Power Distribution (West Midlands East Midlands) Plc Avonbank Feeder Road Bristol BS2 0TB (Co. No. 0360057402366923) (in respect of a high voltage electricity cable and associated apparatus)  Severn Trent Water Limited Severn Trent Centre 2 St John's Street Coventry CV1 2LZ (Co. No. 02366686) (in respect of a water main and associated apparatus)  Openreach Limited Kelvin House 123 Judd Street London



Land	Plot Ref	Description of		Category 1		Category 2
Plans Sheet No.		Land	Owners	Lessees or Tenants	Occupiers	
2	2/1k	All interests in land comprising approximately 1,921 square metres of verge, footway, cycleway, scrubland, shrubs and trees (Kingsway roundabout A38)	Derby City Council Council House The Council House Corporation Street Derby DE1 2FS Title: DY437715	-	Derby City Council Council House The Council House Corporation Street Derby DE1 2FS  Highways England Company Limited Bridge House 1 Walnut Tree Close Guildford Surrey GU1 4LZ	WC1H 9NP (Co. No. 10690039) (in respect of an underground telecommunications cable and associated apparatus) National Grid Gas Plc 1-3 Strand London WC2N 5EH (Co. No. 02006000) (in respect of a gas pipeline and associated apparatus)  Western Power Distribution (West Midlands East Midlands) Plc Avonbank Feeder Road Bristol BS2 0TB (Co. No. 0360057402366923) (in respect of a high voltage electricity cable and associated apparatus)  Severn Trent Water Limited Severn Trent Centre 2 St John's Street Coventry CV1 2LZ





Land	Plot Ref	Description of		Category 1		Category 2
Plans Sheet No.		Land	Owners	Lessees or Tenants	Occupiers	
2	2/11	All interests in land comprising approximately 541 square metres of highway (westbound carriageway of A5111), verge, footway and cycleway	Derby City Council Council House The Council House Corporation Street Derby DE1 2FS Title: DY437715	-	Derby City Council Council House The Council House Corporation Street Derby DE1 2FS	(Co. No. 02366686) (in respect of a sewer, water main and associated apparatus)  Openreach Limited Kelvin House 123 Judd Street London United Kingdom WC1H 9NP (Co. No. 10690039) (in respect of an underground telecommunications cable and associated apparatus)  National Grid Gas Plc 1-3 Strand London WC2N 5EH (Co. No. 02006000) (in respect of a gas pipeline and associated apparatus)  Western Power Distribution (West Midlands East Midlands) Plc Avonbank Feeder Road Bristol BS2 0TB (Co. No. 0360057402366923)



Land	Plot Ref	Description of		Category 1		Category 2
Plans Sheet No.		Land	Owners	Lessees or Tenants	Occupiers	
						(in respect of a high voltage electricity cable and associated apparatus)  Severn Trent Water Limited Severn Trent Centre 2 St John's Street Coventry CV1 2LZ (Co. No. 02366686) (in respect of a water main, sewer and associated apparatus)  Openreach Limited Kelvin House 123 Judd Street London United Kingdom WC1H 9NP (Co. No. 10690039) (in respect of an underground telecommunications cable and associated apparatus)




Land	Plot Ref	Description of		Category 1		Category 2
Plans Sheet No.		Land	Owners	Lessees or Tenants	Occupiers	
2	2/1m	All interests in land comprising approximately 323 square metres of scrubland, footway, cycleway and trees east of A38 Kingsway roundabout	Derby City Council Council House-The Council House Corporation Street Derby DE1 2FS Title: DY437715	-	Derby City Council Council House-The Council House Corporation Street Derby DE1 2FS	National Grid Gas Plc 1-3 Strand London WC2N 5EH (Co. No. 02006000) (in respect of a gas pipeline and associated apparatus)  Western Power Distribution (West MidlandsEast Midlands) Plc Avonbank Feeder Road Bristol BS2 0TB (Co. No. 0360057402366923) (in respect of a high voltage electricity cable and associated apparatus)  Openreach Limited Kelvin House 123 Judd Street London United Kingdom WC1H 9NP (Co. No. 10690039) (in respect of an underground telecommunications cable and associated apparatus)



Land	Plot Ref	Description of		Category 1		Category 2
Plans Sheet No.		Land	Owners	Lessees or Tenants	Occupiers	
2	2/1n	Temporary possession and use of land comprising approximately 151 square metres of verge east of Kingsway Park Close	Derby City Council Council House The Council House Corporation Street Derby DE1 2FS Title: DY434426	-	Derby City Council Council House The Council House Corporation Street Derby DE1 2FS	Severn Trent Water Limited Severn Trent Centre 2 St John's Street Coventry CV1 2LZ (Co. No. 02366686) (in respect of a foul gravity sewer and associated apparatus)
2	2/10	Temporary possession and use of land and acquisition of rights over land comprising approximately 811 square metres of adopted highway (Lyttelton Street including junctions with Kingsway Park Close and Cheviot Street), cycleway and verge	Derby City Council Council House_The Council House Corporation Street Derby DE1 2FS Title: DY434426	-	Derby City Council Council House-The Council House Corporation Street Derby DE1 2FS Sustrans 2 Cathedral Square College Green Bristol BS1 5DD (in respect of cycle way Mickleover Cycle Trail - NCN 54 and NCN 68)	National Grid Gas Plc 1-3 Strand London WC2N 5EH (Co. No. 02006000) (in respect of a gas pipeline and associated apparatus) Western Power Distribution (West MidlandsEast Midlands) Plc Avonbank Feeder Road Bristol BS2 0TB (Co. No. 0360057402366923) (in respect of a high voltage electricity cable and associated apparatus)



Land	Plot Ref	Description of		Category 1		Category 2
Plans Sheet No.		Land	Owners	Lessees or Tenants	Occupiers	
						Severn Trent Water Limited Severn Trent Centre 2 St John's Street Coventry CV1 2LZ (Co. No. 02366686) (in respect of a water main, sewers and associated apparatus)  Openreach Limited Kelvin House 123 Judd Street London United Kingdom WC1H 9NP (Co. No. 10690039) (in respect of an underground telecommunications cable and associated apparatus)
						Virgin Media Limited Media House Bartley Wood Business Park Hook Hampshire
						RG27 9UP (Co. No. 02591237) (in respect of an underground





Land	Plot Ref	Description of		Category 1		Category 2
Plans Sheet No.		Land	Owners	Lessees or Tenants	Occupiers	
2	2/1p	Temporary possession and use of land and acquisition of rights over land comprising approximately 774 square metres of adopted highway (Lyttelton Street), footway, cycleway and verge	Derby City Council Council House-The Council House Corporation Street Derby DE1 2FS Title: DY434585	-	Derby City Council Council House The Council House Corporation Street Derby DE1 2FS  Sustrans 2 Cathedral Square College Green Bristol BS1 5DD (in respect of cycle way Mickleover Cycle Trail - NCN 54 and NCN 68)	telecommunications cable and associated apparatus)  CityFibre Limited 15 Bedford Street London England WC2E 9HE (Co no. 09759465) (in respect of telecommunications apparatus) National Grid Gas Plc 1-3 Strand London WC2N 5EH (Co. No. 02006000) (in respect of a gas pipeline and associated apparatus)  Western Power Distribution (West Midlands East Midlands) Feeder Road Bristol BS2 0TB (Co. No. 0360057402366923) (in respect of a high voltage electricity cable and associated apparatus)



Land	Plot Ref	Description of				Category 2
Plans Sheet No.		Land	Owners	Lessees or Tenants	Occupiers	
						Severn Trent Water Limited Severn Trent Centre 2 St John's Street Coventry CV1 2LZ (Co. No. 02366686) (in respect of a water main, sewer and associated apparatus)  Openreach Limited Kelvin House 123 Judd Street London United Kingdom WC1H 9NP (Co. No. 10690039) (in respect of an underground telecommunications cable and associated apparatus)  Virgin Media Limited Media House Bartley Wood Business Park Hook Hampshire RG27 9UP (Co. No. 02591237) (in respect of an underground



Land	Plot Ref	Description of	Category 1			Category 2
Plans Sheet No.		Land	Owners	Lessees or Tenants	Occupiers	
2	2/1q	All interests in land comprising approximately 1,760 square metres of A38 southbound carriageway, verge, footway,	Derby City Council Council House-The Council House Corporation Street Derby DE1 2FS Title: DY434631		Highways England Company Limited Bridge House 1 Walnut Tree Close Guildford Surrey GU1 4LZ	telecommunications cable and associated apparatus) Severn Trent Water Limited Severn Trent Centre 2 St John's Street Coventry CV1 2LZ (Co. No. 02366686) (in respect of a sewer and associated apparatus)
		cycleway and central reserve				Openreach Limited Kelvin House 123 Judd Street London United Kingdom WC1H 9NP (Co. No. 10690039) (in respect of an underground telecommunications cable and associated apparatus)



2	2/1r	Temporary possession and	Derby City Council Council House-The	-	Highways England Company Limited	National Grid Gas Plc 1-3 Strand
		use of land	Council House		Bridge House	London
		comprising	Corporation Street		1 Walnut Tree Close	WC2N 5EH
		1 0			Guildford	
		approximately	Derby			(Co. No. 02006000)
		1,159 square	DE1 2FS		Surrey	(in respect of a gas pipeline and
		metres of			GU1 4LZ	associated apparatus)
		highway (A38	Title: DY434631			
		northbound and			Derby City Council	Western Power Distribution (West
		southbound			Council House The	Midlands East Midlands) Plc
		carriageways			Council House	Avonbank
		over			Corporation Street	Feeder Road
		Brackensdale			Derby	Bristol
		Avenue) and			DE1 2FS	BS2 0TB
		cycleway				(Co. No. <del>03600574</del> 02366923)
					Sustrans	(in respect of a high voltage
					2 Cathedral Square	electricity cable and associated
					College Green	apparatus)
					Bristol	,
					BS1 5DD	Severn Trent Water Limited
					(in respect of cycle	Severn Trent Centre
					way Mickleover	2 St John's Street
					Cycle Trail - NCN 54	Coventry
					and NCN 68)	CV1 2LZ
					and NON 00)	(Co. No. 02366686)
						,
						(in respect of a water main, sewer
						and associated apparatus)
						Openraceh Limited
						Openreach Limited
						Kelvin House
						123 Judd Street
						London
						United Kingdom
						WC1H 9NP





Land	Plot Ref	Description of		Category 1		Category 2
Plans Sheet No.		Land	Owners	Lessees or Tenants	Occupiers	
						(Co. No. 10690039) (in respect of an underground telecommunications cable and associated apparatus)  Virgin Media Limited Media House Bartley Wood Business Park Hook Hampshire RG27 9UP (Co. No. 02591237) (in respect of an underground telecommunications cable and associated apparatus)  CityFibre Limited 15 Bedford Street London England WC2E 9HE (Co No. 09759465) (in respect of telecommunications apparatus)
2	2/1s	Temporary possession and use of land comprising	Derby City Council Council House Council House Corporation Street	-	Derby City Council Council House The Council House Corporation Street	Western Power Distribution (West MidlandsEast Midlands) Plc Avonbank Feeder Road
		approximately	Derby		Derby	Bristol



	t Ref Description of	f	Category 1		Category 2
Plans Sheet No.	Land	Owners	Lessees or Tenants	Occupiers	
	2,618 square metres of A38 northbound slip road, footway, grassland and trees (Brackensdale Avenue)	DE1 2FS Title: DY434631		DE1 2FS	BS2 0TB (Co. No. 0360057402366923) (in respect of a high voltage electricity cable and associated apparatus)  Severn Trent Water Limited Severn Trent Centre 2 St John's Street Coventry CV1 2LZ (Co. No. 02366686) (in respect of a sewer and associated apparatus)  Openreach Limited Kelvin House 123 Judd Street London United Kingdom WC1H 9NP (Co. No. 10690039) (in respect of an underground telecommunications cable and associated apparatus)  Virgin Media Limited Media House Bartley Wood Business Park





Land	Plot Ref	Description of		Category 1		Category 2
Plans Sheet No.		Land	Owners	Lessees or Tenants	Occupiers	
						Hook Hampshire RG27 9UP (Co. No. 02591237) (in respect of an underground telecommunications cable and associated apparatus)
2	2/1t	Temporary possession and use of land comprising approximately 14 square metres of grassland (Greenwich Drive North)	Derby City Council Council House The Council House Corporation Street Derby DE1 2FS Title: DY434904	-	Derby City Council Council House The Council House Corporation Street Derby DE1 2FS	-
2	2/1u	Temporary possession and use of land comprising approximately 77 square metres of footway (Greenwich Drive North)	Derby City Council Council House The Council House Corporation Street Derby DE1 2FS Title: DY434904	-	Derby City Council Council House The Council House Corporation Street Derby DE1 2FS	-
2	2/1v	All interests in land comprising approximately	Derby City Council Council House-The Council House	-	Highways England Company Limited Bridge House	Western Power Distribution (West Midlands East Midlands) Plc Avonbank



Land	Plot Ref	Description of		Category 1		Category 2
Plans Sheet No.		Land	Owners	Lessees or Tenants	Occupiers	
		3,714 square metres of northbound and southbound highway (A38), scrubland and trees	Corporation Street Derby DE1 2FS Title: DY434631		1 Walnut Tree Close Guildford Surrey GU1 4LZ	Feeder Road Bristol BS2 0TB (Co. No. 0360057402366923) (in respect of a high voltage electricity cable and associated apparatus)  Openreach Limited Kelvin House 123 Judd Street London United Kingdom WC1H 9NP (Co. No. 10690039) (in respect of an underground telecommunications cable and associated apparatus)
2	2/1w	All interests in land comprising approximately 505 square metres of verge and trees of the southbound A38 to the west of Kingsway	Derby City Council Council House The Council House Corporation Street Derby DE1 2FS Title: DY434631	-	Highways England Company Limited Bridge House 1 Walnut Tree Close Guildford Surrey GU1 4LZ	Western Power Distribution (West MidlandsEast Midlands) Plc Avonbank Feeder Road Bristol BS2 0TB (Co. No. 0360057402366923) (in respect of a high voltage electricity cable and associated apparatus)



Land	Plot Ref	Description of		Category 1		Category 2
Plans Sheet No.		Land	Owners	Lessees or Tenants	Occupiers	
						Openreach Limited Kelvin House 123 Judd Street London United Kingdom WC1H 9NP (Co. No. 10690039) (in respect of an underground telecommunications cable and associated apparatus)
2	2/2a	All interests in land comprising approximately 77 square metres of verge (A38)	Highways England Company Limited Bridge House 1 Walnut Tree Close Guildford Surrey GU1 4LZ Title: DY273702	-	Highways England Company Limited Bridge House 1 Walnut Tree Close Guildford Surrey GU1 4LZ	Western Power Distribution (West MidlandsEast Midlands) Plc Avonbank Feeder Road Bristol BS2 0TB (Co. No. 0360057402366923) (in respect of a high voltage electricity cable and associated apparatus)





2	2/2b	All interests in land comprising approximately 49,579 square metres of highway (A38 and Kingsway roundabout) together with scrubland, shrubs, Bramble Brook and trees between the carriageways and in the middle of the Kingsway roundabout	Highways England Company Limited Bridge House 1 Walnut Tree Close Guildford Surrey GU1 4LZ Title: DY273702		Highways England Company Limited Bridge House 1 Walnut Tree Close Guildford Surrey GU1 4LZ	Western Power Distribution (West MidlandsEast Midlands) Plc Avonbank Feeder Road Bristol BS2 0TB (Co. No. 0360057402366923) (in respect of a high voltage electricity cable and associated apparatus)  GTC Utility Construction Limited Energy House Woolpit Business Park Woolpit Business Park Woolpit Bury St Edmunds Suffolk IP30 9UP (Co. No. 06271552) (in respect of a high voltage electricity cable and associated apparatus)  Severn Trent Water Limited Severn Trent Centre 2 St John's Street Coventry CV1 2LZ (Co. No. 02366686) (in respect of a watercourse, sewer, water main and associated apparatus)
2	2/2c	All interests in land comprising	Highways England Company Limited	-	Highways England Company Limited	GTC Utility Construction Limited Energy House



Land	Plot Ref	Description of		Category 1		Category 2
Plans Sheet No.		Land	Owners	Lessees or Tenants	Occupiers	
		approximately 5,578 square metres of highway (A38 and Kingsway roundabout) together with scrubland, shrubs, Bramble Brook and trees between the carriageways and in the middle of the Kingsway roundabout	Bridge House 1 Walnut Tree Close Guildford Surrey GU1 4LZ Title: DY26142		Bridge House 1 Walnut Tree Close Guildford Surrey GU1 4LZ	Woolpit Business Park Woolpit Bury St Edmunds Suffolk IP30 9UP (Co. No. 06271552) (in respect of a high voltage electricity cable and associated apparatus)  Western Power Distribution (West MidlandsEast Midlands) Plc Avonbank Feeder Road Bristol BS2 0TB (Co. No. 0360057402366923) (in respect of a high voltage electricity cable and associated apparatus)  Severn Trent Water Limited Severn Trent Centre 2 St John's Street Coventry CV1 2LZ (Co. No. 02366686) (in respect of a culverted watercourse, water main and



Land	Plot Ref	Description of		Category 1		Category 2
Plans Sheet No.		Land	Owners	Lessees or Tenants	Occupiers	
						associated apparatus)  Openreach Limited Kelvin House 123 Judd Street London United Kingdom WC1H 9NP (Co. No. 10690039) (in respect of an underground telecommunications cable and associated apparatus)  Virgin Media Limited Media House Bartley Wood Business Park Hook Hampshire RG27 9UP (Co. No. 02591237) (in respect of an underground telecommunications cable and associated apparatus)



Land	Plot Ref	Description of		Category 1		Category 2
Plans Sheet No.		Land	Owners	Lessees or Tenants	Occupiers	
2	2/2d	All interests in land comprising approximately 5,106 square metres of highway (A5111), verge, trees and grassland	Highways England Company Limited Bridge House 1 Walnut Tree Close Guildford Surrey GU1 4LZ Title: DY273702	-	Derby City Council Council House The Council House Corporation Street Derby DE1 2FS  Highways England Company Limited Bridge House 1 Walnut Tree Close Guildford Surrey GU1 4LZ	GTC Utility Construction Limited Energy House Woolpit Business Park Woolpit Bury St Edmunds Suffolk IP30 9UP (Co. No. 06271552) (in respect of a high voltage electricity cable and associated apparatus)  Openreach Limited Kelvin House 123 Judd Street London United Kingdom WC1H 9NP (Co. No. 10690039) (in respect of an underground telecommunications cable and associated apparatus)
2	2/2e	All interests in land comprising approximately 763 square metres of scrubland, footway,	Highways England Company Limited Bridge House 1 Walnut Tree Close Guildford Surrey	-	Highways England Company Limited Bridge House 1 Walnut Tree Close Guildford Surrey GU1 4LZ	Western Power Distribution (West MidlandsEast Midlands) Plc Avonbank Feeder Road Bristol BS2 0TB (Co. No. 0360057402366923)



Land	Plot Ref	Description of		Category 1		Category 2
Plans Sheet No.	Land	Owners	Lessees or Tenants	Occupiers		
		cycleway and trees (A38 Kingsway roundabout)	GU1 4LZ Title: DY26142			(in respect of a high voltage electricity cable and associated apparatus)  National Grid Gas Plc 1-3 Strand London WC2N 5EH (Co. No. 02006000) (in respect of a gas pipeline and associated apparatus)  Severn Trent Water Limited Severn Trent Centre 2 St John's Street Coventry CV1 2LZ (Co. No. 02366686) (in respect of a culverted watercourse, water main and associated apparatus)  Openreach Limited Kelvin House 123 Judd Street London United Kingdom WC1H 9NP (Co. No. 10690039)



Land	Plot Ref	Description of		Category 1		Category 2
Plans Sheet No.	eet	Land	Owners	Lessees or Tenants	Occupiers	
	2/2f	All interests in land comprising approximately 22,457 square metres of public highway (A38 and Kingsway roundabout) together with scrubland, shrubs and trees between the carriageways and	Highways England Company Limited Bridge House 1 Walnut Tree Close Guildford Surrey GU1 4LZ Title: DY55584	Tenants	Highways England Company Limited Bridge House 1 Walnut Tree Close Guildford Surrey GU1 4LZ	(in respect of an underground telecommunications cable and associated apparatus) GTC Utility Construction Limited Energy House Woolpit Business Park Woolpit Bury St Edmunds Suffolk IP30 9UP (Co. No. 06271552) (in respect of a high voltage electricity cable and associated apparatus) Western Power Distribution (West
		in the middle of the Kingsway roundabout				MidlandsEast Midlands) Plc Avonbank Feeder Road Bristol BS2 0TB (Co. No. 0360057402366923) (in respect of a high voltage electricity cable and associated apparatus)  Severn Trent Water Limited Severn Trent Centre 2 St John's Street



Land	Plot Ref	Description of		Category 1		Category 2
Plans Sheet No.		Land	Owners	Lessees or Tenants	Occupiers	
						Coventry CV1 2LZ (Co. No. 02366686) (in respect of a sewer and associated apparatus)  Openreach Limited Kelvin House 123 Judd Street London Unite2/2fd Kingdom WC1H 9NP (Co. No. 10690039) (in respect of an underground telecommunications cable and associated apparatus)  Virgin Media Limited Media House Bartley Wood Business Park Hook Hampshire RG27 9UP (Co. No. 02591237) (in respect of an underground telecommunications cable and associated apparatus)





Land	Plot Ref	Description of		Category 1		Category 2
Plans Sheet No.	Land	Owners	Lessees or Tenants	Occupiers		
2	2/2g	All interests in land comprising approximately 54 square metres of scrubland and trees east of the southbound A38 carriageway	Highways England Company Limited Bridge House 1 Walnut Tree Close Guildford Surrey GU1 4LZ Title: DY7222	-	Highways England Company Limited Bridge House 1 Walnut Tree Close Guildford Surrey GU1 4LZ	Hutchison 3G UK Limited Star House 20 Grenfell Road Maidenhead Berkshire SL6 1EH (Co. No. 03918124) (in respect of a telecommunications mast and associated apparatus) Severn Trent Water Limited Severn Trent Centre 2 St John's Street Coventry CV1 2LZ (Co. No. 02366686) (in respect of a foul gravity sewer and associated apparatus)  Openreach Limited Kelvin House 123 Judd Street London United Kingdom WC1H 9NP (Co. No. 10690039) (in respect of an underground telecommunications cable and associated apparatus)



Land	Plot Ref	Description of		Category 1		Category 2
Plans Sheet No.		Land	Owners	Lessees or Tenants	Occupiers	
2	2/2h	All interests in land comprising approximately 682 square metres of scrubland and trees east of the southbound A38 carriageway	Highways England Company Limited Bridge House 1 Walnut Tree Close Guildford Surrey GU1 4LZ Title: DY7222		Highways England Company Limited Bridge House 1 Walnut Tree Close Guildford Surrey GU1 4LZ	National Grid Gas Plc 1-3 Strand London WC2N 5EH (Co. No. 02006000) (in respect of a gas pipeline and associated apparatus)  Western Power Distribution (West MidlandsEast Midlands) Plc Avonbank Feeder Road Bristol BS2 0TB (Co. No. 0360057402366923) (in respect of a high voltage electricity cable and associated apparatus)  Severn Trent Water Limited Severn Trent Centre 2 St John's Street Coventry CV1 2LZ (Co. No. 02366686) (in respect of a foul gravity sewer, water main and associated apparatus)



Land	Plot Ref	Description of		Category 1		Category 2
Plans Sheet No.		Land	Owners	Lessees or Tenants	Occupiers	
						Openreach Limited Kelvin House 123 Judd Street London United Kingdom WC1H 9NP (Co. No. 10690039) (in respect of an underground telecommunications cable and associated apparatus)  Hutchison 3G UK Limited Star House 20 Grenfell Road Maidenhead Berkshire SL6 1EH (Co. No. 03918124) (in respect of a telecommunications mast and associated apparatus)
2	2/2i	All interests in land comprising approximately 12 square metres of footway (Lyttelton Street)	Highways England Company Limited Bridge House 1 Walnut Tree Close Guildford Surrey GU1 4LZ	-	Derby City Council Council House The Council House Corporation Street Derby DE1 2FS	National Grid Gas Plc 1-3 Strand London WC2N 5EH (Co. No. 02006000) (in respect of a gas pipeline and associated apparatus)



Land	Plot Ref	Description of		Category 1		Category 2
Plans Sheet No.		Land	Owners	Lessees or Tenants	Occupiers	
			Title: DY55584			Western Power Distribution (West MidlandsEast Midlands) Plc Avonbank Feeder Road Bristol BS2 0TB (Co. No. 0360057402366923) (in respect of a high voltage electricity cable and associated apparatus)  Openreach Limited Kelvin House 123 Judd Street London United Kingdom WC1H 9NP (Co. No. 10690039) (in respect of an underground telecommunications cable and associated apparatus)  Virgin Media Limited Media House Bartley Wood Business Park Hook Hampshire RG27 9UP (Co. No. 02591237)



Land	Plot Ref	Description of		Category 1		Category 2
Plans Sheet No.		Land	Owners	Lessees or Tenants	Occupiers	
	2/2j	All interests in land comprising approximately 37 square metres of footway (Lyttelton Street)	Highways England Company Limited Bridge House 1 Walnut Tree Close Guildford Surrey GU1 4LZ Title: DY55584	Tenants	Derby City Council Council House The Council House Corporation Street Derby DE1 2FS	(in respect of an underground telecommunications cable and associated apparatus)  National Grid Gas Plc 1-3 Strand London WC2N 5EH (Co. No. 02006000) (in respect of a gas pipeline and associated apparatus)  Western Power Distribution (West Midlands East Midlands) Plc Avonbank Feeder Road Bristol BS2 0TB (Co. No. 0360057402366923)
						(in respect of a high voltage electricity cable and associated apparatus)  Severn Trent Water Limited Severn Trent Centre 2 St John's Street Coventry CV1 2LZ (Co. No. 02366686) (in respect of a water main and



Land	Plot Ref	Description of		Category 1		Category 2
Plans Sheet No.		Land	Owners	Lessees or Tenants	Occupiers	
						associated apparatus)  Openreach Limited Kelvin House 123 Judd Street London United Kingdom WC1H 9NP (Co. No. 10690039) (in respect of an underground telecommunications cable and associated apparatus)  Virgin Media Limited Media House Bartley Wood Business Park Hook Hampshire RG27 9UP (Co. No. 02591237) (in respect of an underground telecommunications cable and associated apparatus)
2	2/2k	All interests in land comprising approximately 42 square metres of adopted highway (Lyttelton Street)	Highways England Company Limited Bridge House 1 Walnut Tree Close Guildford	-	Derby City Council Council House The Council House Corporation Street Derby DE1 2FS	Severn Trent Water Limited Severn Trent Centre 2 St John's Street Coventry CV1 2LZ (Co. No. 02366686)



Land	Plot Ref	Description of		Category 1		Category 2
Plans Sheet No.		Land	Owners	Lessees or Tenants	Occupiers	
		footway, cycleway and verge	Surrey GU1 4LZ Title: DY55584		Sustrans 2 Cathedral Square College Green Bristol BS1 5DD (in respect of cycle way Mickleover Cycle Trail - NCN 54 and NCN 68)	(in respect of a water main and associated apparatus)
2	2/2	All interests in land comprising approximately 309 square metres of adopted highway (Lyttelton Street), verge, cycleway and trees	Highways England Company Limited Bridge House 1 Walnut Tree Close Guildford Surrey GU1 4LZ Title: DY55584	-	Derby City Council Council House The Council House Corporation Street Derby DE1 2FS  Highways England Company Limited Bridge House 1 Walnut Tree Close Guildford Surrey GU1 4LZ  Sustrans 2 Cathedral Square College Green Bristol	National Grid Gas Plc 1-3 Strand London WC2N 5EH (Co. No. 02006000) (in respect of a gas pipeline and associated apparatus)  Western Power Distribution (West MidlandsEast Midlands) Plc Avonbank Feeder Road Bristol BS2 0TB (Co. No. 0360057402366923) (in respect of a high voltage electricity cable and associated apparatus)



Land	Plot Ref	Description of		Category 1		Category 2
Plans Sheet No.		Land	Owners	Lessees or Tenants	Occupiers	
					BS1 5DD (in respect of cycle way Mickleover Cycle Trail - NCN 54 and NCN 68)	Severn Trent Water Limited Severn Trent Centre 2 St John's Street Coventry CV1 2LZ (Co. No. 02366686) (in respect of a water main, sewe and associated apparatus)  Openreach Limited Kelvin House 123 Judd Street London United Kingdom WC1H 9NP (Co. No. 10690039) (in respect of an underground telecommunications cable and associated apparatus)  Virgin Media Limited Media House Bartley Wood Business Park Hook Hampshire RG27 9UP (Co. No. 02591237) (in respect of an underground telecommunications cable and



Land	Plot Ref	Description of		Category 1		Category 2
Plans Sheet No.		Land	Owners	Lessees or Tenants	Occupiers	
2	2/2m	All interests in land comprising approximately 413 square metres of scrubland, footway, cycleway and trees to the east of the A38	Highways England Company Limited Bridge House 1 Walnut Tree Close Guildford Surrey GU1 4LZ Title: DY55584	-	Highways England Company Limited Bridge House 1 Walnut Tree Close Guildford Surrey GU1 4LZ	associated apparatus)  CityFibre Limited 15 Bedford Street London England WC2E 9HE (Co. No. 09759465) (in respect of telecommunications apparatus) National Grid Gas Plc 1-3 Strand London WC2N 5EH (Co. No. 02006000) (in respect of a gas pipeline and associated apparatus)  Western Power Distribution (West Midlands East Midlands) Plc Avonbank Feeder Road Bristol BS2 0TB (Co. No. 0360057402366923) (in respect of a high voltage electricity cable and associated apparatus)



Land	Plot Ref	Description of		Category 1		Category 2
Plans Sheet No.		Land	Owners	Lessees or Tenants	Occupiers	
						Severn Trent Water Limited Severn Trent Centre 2 St John's Street Coventry CV1 2LZ (Co. No. 02366686) (in respect of a sewer, water mains and associated apparatus)  Openreach Limited Kelvin House 123 Judd Street London United Kingdom WC1H 9NP (Co. No. 10690039) (in respect of an underground telecommunications cable and associated apparatus)
2	2/2n	All interests in land comprising approximately 393 square metres of scrubland, footway, cycleway and trees to the east	Highways England Company Limited Bridge House 1 Walnut Tree Close Guildford Surrey GU1 4LZ		Highways England Company Limited Bridge House 1 Walnut Tree Close Guildford Surrey GU1 4LZ	Western Power Distribution (West MidlandsEast Midlands) Plc Avonbank Feeder Road Bristol BS2 0TB (Co. No. 0360057402366923) (in respect of a high voltage electricity cable and associated



Land	Plot Ref	Description of		Category 1		Category 2
Plans Sheet No.		Land	Owners	Lessees or Tenants	Occupiers	
		of the A38	Title: DY55584			apparatus)  Openreach Limited Kelvin House 123 Judd Street London United Kingdom WC1H 9NP (Co. No. 10690039) (in respect of an underground telecommunications cable and associated apparatus)
2	2/20	All interests in land comprising approximately 311 square metres of adopted highway (Brackensdale Avenue) and cycleway	Highways England Company Limited Bridge House 1 Walnut Tree Close Guildford Surrey GU1 4LZ Title: DY55584	-	Highways England Company Limited Bridge House 1 Walnut Tree Close Guildford Surrey GU1 4LZ  Derby City Council Council House The Council House Corporation Street Derby DE1 2FS  Sustrans 2 Cathedral Square	National Grid Gas Plc 1-3 Strand London WC2N 5EH (Co. No. 02006000) (in respect of a gas pipeline and associated apparatus) Western Power Distribution (West Midlands East Midlands) Plc Avonbank Feeder Road Bristol BS2 0TB (Co. No. 0360057402366923) (in respect of a high voltage electricity cable and associated



Land	Plot Ref	Description of		Category 1		Category 2
Plans Sheet No.		Land	Owners	Lessees or Tenants	Occupiers	
					College Green Bristol BS1 5DD (in respect of cycle way Mickleover Cycle Trail - NCN 54 and NCN 68)	apparatus)  Sevem Trent Water Limited Sevem Trent Centre 2 St John's Street Coventry CV1 2LZ (Co. No. 02366686) (in respect of a water main, sewer and associated apparatus)  Virgin Media Limited Media House Bartley Wood Business Park Hook Hampshire RG27 9UP (Co. No. 02591237) (in respect of an underground telecommunications cable and associated apparatus)  CityFibre Limited 15 Bedford Street London England WC2E 9HE (Co No. 09759465) (in respect of telecommunications



Land	Plot Ref	Description of		Category 1		Category 2
Plans Sheet No.		Land	Owners	Lessees or Tenants	Occupiers	
2	2/2p	All interests in land comprising approximately 211 square metres of a38 northbound carriageway slip road, footways, grassland and trees (Brackensdale Avenue)	Highways England Company Limited Bridge House 1 Walnut Tree Close Guildford Surrey GU1 4LZ Title: DY55584	-	Derby City Council Council House-The Council House Corporation Street Derby DE1 2FS	apparatus)  Severn Trent Water Limited Severn Trent Centre 2 St John's Street Coventry CV1 2LZ (Co. No. 02366686) (in respect of a sewer and associated apparatus)
2	2/2q	All interests in land comprising approximately 1,375 square metres of A38 northbound slip road, footways, grassland and trees (Brackensdale Avenue)	Highways England Company Limited Bridge House 1 Walnut Tree Close Guildford Surrey GU1 4LZ Title: DY440622	-	Derby City Council Council House-The Council House Corporation Street Derby DE1 2FS	Openreach Limited Kelvin House 123 Judd Street London United Kingdom WC1H 9NP (Co. No. 10690039) (in respect of an underground telecommunications cable and associated apparatus)  Virgin Media Limited Media House Bartley Wood Business Park Hook Hampshire





Land	Plot Ref	Description of		Category 1		Category 2
Plans Sheet No.		Land	Owners	Lessees or Tenants	Occupiers	
2	2/2r	All interests in land comprising approximately 434 square metres of grassland and trees (Brackensdale Avenue)	Highways England Company Limited Bridge House 1 Walnut Tree Close Guildford Surrey GU1 4LZ Title: DY55584	-	Derby City Council Council House-The Council House Corporation Street Derby DE1 2FS Highways England Company Limited Bridge House 1 Walnut Tree Close Guildford Surrey GU1 4LZ	RG27 9UP (Co. No. 02591237) (in respect of underground telecommunications cable and associated apparatus)  Western Power Distribution (West MidlandsEast Midlands) Plc Avonbank Feeder Road Bristol BS2 0TB (Co. No. 0360057402366923) (in respect of a high voltage electricity cable and associated apparatus)
2	2/2s	All interests in land comprising approximately 439 square metres of northbound A38 slip road and verge (Brackensdale Avenue)	Highways England Company Limited Bridge House 1 Walnut Tree Close Guildford Surrey GU1 4LZ Title: DY55584	-	Derby City Council Council House The Council House Corporation Street Derby DE1 2FS  Highways England Company Limited Bridge House	Western Power Distribution (West MidlandsEast Midlands) Plc Avonbank Feeder Road Bristol BS2 0TB (Co. No. 0360057402366923) (in respect of a high voltage electricity cable and associated apparatus)





Land	Plot Ref	Description of		Category 1		Category 2
Plans Sheet No.	Sheet	Land	Owners	Lessees or Tenants	Occupiers	
2	2/2t	All interests in land comprising approximately 3,397 square metres of northbound highway (A38), scrubland and trees	Highways England Company Limited Bridge House 1 Walnut Tree Close Guildford Surrey GU1 4LZ Title: DY55584	-	1 Walnut Tree Close Guildford Surrey GU1 4LZ  Highways England Company Limited Bridge House 1 Walnut Tree Close Guildford Surrey GU1 4LZ	Openreach Limited Kelvin House 123 Judd Street London United Kingdom WC1H 9NP (Co. No. 10690039) (in respect of an underground telecommunications cable and associated apparatus) Western Power Distribution (West MidlandsEast Midlands) Plc Avonbank Feeder Road Bristol BS2 0TB (Co. No. 0360057402366923) (in respect of a high voltage electricity cable and associated apparatus)  Openreach Limited Kelvin House 123 Judd Street London United Kingdom WC1H 9NP



Land	Plot Ref	Description of		Category 1		Category 2
Plans Sheet No.		Land	Owners	Lessees or Tenants	Occupiers	
						(Co. No. 10690039) (in respect of an underground telecommunications cable and associated apparatus)
2	2/2u	All interests in land comprising approximately 872 square metres of grassland and trees between the southbound A38 carriageway and Kingsway	Highways England Company Limited Bridge House 1 Walnut Tree Close Guildford Surrey GU1 4LZ Title: DY55584	-	Highways England Company Limited Bridge House 1 Walnut Tree Close Guildford Surrey GU1 4LZ	Western Power Distribution (We Midlands East Midlands) Plc Avonbank Feeder Road Bristol BS2 0TB (Co. No. 0360057402366923) (in respect of a high voltage electricity cable and associated apparatus)  Severn Trent Water Limited Severn Trent Centre 2 St John's Street Coventry CV1 2LZ (Co. No. 02366686) (in respect of a sewer and associated apparatus)  Openreach Limited Kelvin House 123 Judd Street London



Land	Plot Ref	Description of		Category 1	Category 2	
Plans Sheet No.	Land	Owners	Lessees or Tenants	Occupiers		
						WC1H 9NP (Co. No. 10690039) (in respect of an underground telecommunications cable and associated apparatus)
2	2/3	Temporary possession and use of land comprising approximately 14,766 square metres of grassland, shrubs and trees south of Kingsway roundabout	Kier Partnership Homes Limited Tempsford Hall Sandy SG19 2BD Title: DY284679		Kier Partnership Homes Limited Tempsford Hall Sandy SG19 2BD	Derbyshire Healthcare NHS Foundation Trust Trust HQ Ashbourne Centre Kingsway Hospital Kingsway Derby DE2 3LZ (in respect of a deed of release and grant with rights dated 13 September 2013 registered under title DY272875)  Kier Community Living Arpley House 110 Birchwood Boulevard Birchwood Warrington WA3 7QH (in respect of a deed of release and grant with rights dated 13.09.2013, registered under title DY272875)





Land	Plot Ref	Description of		Category 1		Category 2
Plans Sheet No.		Land	Owners	Lessees or Tenants	Occupiers	
2	2/4	All interests in land comprising approximately 108 square metres of verge,	Unregistered / Unknown Highways England Company Limited	-	Highways England Company Limited Bridge House 1 Walnut Tree Close Guildford	Openreach Limited Kelvin House 123 Judd Street London United Kingdom WC1H 9NP (Co. No. 10690039) (in respect of an underground telecommunications cable and associated apparatus)
		grassland, shrubs and trees west of the A38 Kingsway roundabout	Bridge House 1 Walnut Tree Close Guildford Surrey GU1 4LZ		Surrey GU1 4LZ	
2	2/5	All interests in land comprising approximately 22 square metres of woodland and cycleway west of	Unregistered / Unknown  Derby City Council Council House-The Council House	-	Derby City Council Council House-The Council House Corporation Street Derby DE1 2FS	-





Land	Plot Ref	Description of		Category 1		Category 2
Plans Sheet No.		Land	Owners	Lessees or Tenants	Occupiers	
		the A38 Kingsway roundabout	Corporation Street Derby DE1 2FS		Sustrans 2 Cathedral Square College Green Bristol BS1 5DD (in respect of cycle way Mickleover Cycle Trail - NCN 54 and NCN 68)	
2	2/6	Temporary possession and use of land comprising approximately 397 square metres of woodland and cycleway west of the A38 Kingsway roundabout	Unregistered / Unknown  Derby City Council Council House-The Council House Corporation Street Derby DE1 2FS		Derby City Council Council House-The Council House Corporation Street Derby DE1 2FS  Sustrans 2 Cathedral Square College Green Bristol BS1 5DD (in respect of cycle way Mickleover Cycle Trail - NCN 54 and NCN 68)	-
2	2/7a	Temporary possession and use of land and	Datum Engineering Services Limited 32 Westernville	-	Derby City Council Council House-The Council House	Western Power Distribution (West MidlandsEast Midlands) Plc Avonbank



Land	Plot Ref	Description of		Category 1		Category 2
Plans Sheet No.		Land	Owners	Lessees or Tenants	Occupiers	
		acquisition of rights over land comprising 482 square metres of woodland south of Greenwich Drive South and west of the A38 Kingsway roundabout	Gardens Newbury Park Essex IG2 6AL Title: DY449717		Corporation Street Derby DE1 2FS	Feeder Road Bristol BS2 0TB (Co. No. 0360057402366923) (in respect of a high voltage electricity cable and associated apparatus)
2	2/7b	All interests in land comprising approximately 837 square metres of woodland and cycleway south of Greenwich Drive South and west of the A38 Kingsway roundabout	Datum Engineering Services Limited 32 Westernville Gardens Newbury Park Essex IG2 6AL Title: DY449717	-	Derby City Council Council House The Council House Corporation Street Derby DE1 2FS Sustrans 2 Cathedral Square College Green Bristol BS1 5DD (in respect of cycle way Mickleover Cycle Trail - NCN 54 and NCN 68)	Western Power Distribution (West MidlandsEast Midlands) Plc Avonbank Feeder Road Bristol BS2 0TB (Co. No. 0360057402366923) (in respect of high voltage electricity cable and associated apparatus)
2	2/8	Temporary possession and use of land and	Unregistered / Unknown	-	Derby City Council Council House Council House	-





Land	Plot Ref	Description of		Category 1		Category 2
Plans Sheet No.		Land	Owners	Lessees or Tenants	Occupiers	
		acquisition of rights over land comprising approximately 96 square metres of amenity land and footway south of Greenwich Drive South	Derby City Council Council House-The Council House Corporation Street Derby DE1 2FS		Corporation Street Derby DE1 2FS	
2	2/9	Temporary possession and use of land and acquisition of rights over land comprising approximately 18 square metres of footway, parkland and woodland south of Greenwich Drive South	Unregistered / Unknown  Derby City Council Council House Council House Corporation Street Derby DE1 2FS		Derby City Council Council House The Council House Corporation Street Derby DE1 2FS	Western Power Distribution (West MidlandsEast Midlands) Plc Avonbank Feeder Road Bristol BS2 0TB (Co. No. 0360057402366923) (in respect of high voltage electricity cable and associated apparatus)
2	2/10	All interests in land comprising approximately 337 square metres of footway, parkland,	Unregistered / Unknown  Derby City Council Council House Council House Corporation Street	-	Derby City Council Council House-The Council House Corporation Street Derby DE1 2FS	Western Power Distribution (West MidlandsEast Midlands) Plc Avonbank Feeder Road Bristol BS2 0TB (Co. No. 0360057402366923)



Land	Plot Ref	Description of		Category 1		Category 2
Plans Sheet No.		Land	Owners	Lessees or Tenants	Occupiers	
		cycleway and woodland south of Greenwich Drive South and west of the A38 Kingsway roundabout	Derby DE1 2FS		Sustrans 2 Cathedral Square College Green Bristol BS1 5DD (in respect of cycle way Mickleover Cycle Trail - NCN 54 and NCN 68)	(in respect of high voltage electricity cable and associated apparatus)
2	2/11	All interests in land comprising approximately 210 square metres of verge, scrubland, shrubs and trees (Kingsway roundabout A38)	Unregistered / Unknown  Highways England Company Limited Bridge House 1 Walnut Tree Close Guildford	-	Highways England Company Limited Bridge House 1 Walnut Tree Close Guildford Surrey GU1 4LZ	National Grid Gas Plc 1-3 Strand London WC2N 5EH (Co. No. 02006000) (in respect of a gas pipeline and associated apparatus)
		Touridapout Assy	Surrey GU1 4LZ			Severn Trent Water Limited Severn Trent Centre 2 St John's Street Coventry CV1 2LZ (Co. No. 02366686) (in respect of a sewer and associated apparatus)
2	2/12	All interests in land comprising approximately	Unregistered / Unknown	-	Derby City Council Council House-The Council House	GTC Utility Construction Limited Energy House Woolpit Business Park



Land	Plot Ref	Description of		Category 1		Category 2
Plans Sheet No.		Land	Owners	Lessees or Tenants	Occupiers	
		4,833 square metres of highway (A5111), footway, cycleway, shrubs, trees and verge	Derby City Council Council House_The Council House Corporation Street Derby DE1 2FS		Corporation Street Derby DE1 2FS	Woolpit Bury St Edmunds Suffolk IP30 9UP (Co. No. 06271552) (in respect of a high voltage electricity cable and associated apparatus)  National Grid Gas Plc 1-3 Strand London WC2N 5EH (Co. No. 02006000) (in respect of a gas pipeline and associated apparatus)  Western Power Distribution (West MidlandsEast Midlands) Plc Avonbank Feeder Road Bristol BS2 0TB (Co. No. 0360057402366923) (in respect of a high voltage electricity cable and associated apparatus)  Severn Trent Water Limited



Land	Plot Ref	Description of		Category 1		Category 2
Plans Sheet No.		Land	Owners	Lessees or Tenants	Occupiers	_
						Severn Trent Centre 2 St John's Street Coventry CV1 2LZ (Co. No. 02366686) (in respect of a water main, sewer and associated apparatus)  Openreach Limited Kelvin House 123 Judd Street London United Kingdom WC1H 9NP (Co. No. 10690039) (in respect of an underground telecommunications cable and associated apparatus)
2	2/13a	Temporary possession and use of land and acquisition of rights over land comprising approximately 2,043 square metres of grassland, footway and trees	Sainsbury Propco A Limited 33 Holborn London EC1N 2HT Title: DY198200	Sainsbury's Supermarkets Ltd 33 Holborn London EC1N 2HT	Sainsbury's Supermarkets Ltd 33 Holborn London EC1N 2HT	Western Power Distribution (West MidlandsEast Midlands) Plc Avonbank Feeder Road Bristol BS2 0TB (Co. No. 0360057402366923) (in respect of a high voltage electricity cable and associated apparatus)



Land	Plot Ref	Description of		Category 1		Category 2
Plans Sheet No.		Land	Owners	Lessees or Tenants	Occupiers	
		(Kingsway Retail Park)				
2	2/13b	All interests in land comprising approximately 3,788 square metres of grassland, footway and trees (Kingsway Retail Park)	Sainsbury Propco A Limited 33 Holborn London EC1N 2HT Title: DY198200	Sainsbury's Supermarkets Ltd 33 Holborn London EC1N 2HT	Sainsbury's Supermarkets Ltd 33 Holborn London EC1N 2HT	Western Power Distribution (West MidlandsEast Midlands) Plc Avonbank Feeder Road Bristol BS2 0TB (Co. No. 0360057402366923) (in respect of a high voltage electricity cable and associated apparatus)
2	2/13c	Temporary possession and use of land comprising approximately 947 square metres of grassland and trees (A38 Kingsway roundabout)	Sainsbury Propco A Limited 33 Holborn London EC1N 2HT Title: DY198200	Sainsbury's Supermarkets Ltd 33 Holborn London EC1N 2HT	Sainsbury's Supermarkets Ltd 33 Holborn London EC1N 2HT	Western Power Distribution (West MidlandsEast Midlands) Plc Avonbank Feeder Road Bristol BS2 0TB (Co. No. 0360057402366923) (in respect of a high voltage electricity cable and associated apparatus)
2	2/14	All interests in land comprising approximately 40 square metres of trees and shrubs south of Unit B2,	Unregistered / Unknown	-	Irongate Group Limited Kingsway Park Close Kingsway Industrial Park, Derby	Western Power Distribution (West MidlandsEast Midlands) Plc Avonbank Feeder Road Bristol BS2 0TB



Land	Plot Ref	Description of		Category 1		Category 2
Plans Sheet No.		Land	Owners	Lessees or Tenants	Occupiers	
		Kingsway Industrial Park			DE22 3FT Sainsbury's Supermarkets Ltd 33 Holborn London EC1N 2HT	(Co. No. 0360057402366923) (in respect of a high voltage electricity cable and associated apparatus)
2	2/15	All interests in land comprising approximately 15 square metres of highway (Kingsway Park Close), verge, trees and shrubs	Unregistered / Unknown  Derby City Council Council House-The Council House Corporation Street Derby DE1 2FS	-	Derby City Council Council House The Council House Corporation Street Derby DE1 2FS	Western Power Distribution (West MidlandsEast Midlands) Plc Avonbank Feeder Road Bristol BS2 0TB (Co. No. 0360057402366923) (in respect of a high voltage electricity cable and associated apparatus)
2	2/16	All interests in land comprising approximately 30 square metres of trees and shrubs (Kingsway Park Close)	Unregistered / Unknown  Derby City Council Council House The Council House Corporation Street Derby DE1 2FS	-	Derby City Council Council House-The Council House Corporation Street Derby DE1 2FS	-



Land	Plot Ref	Description of		Category 1		Category 2
Plans Sheet No.		Land	Owners	Lessees or Tenants	Occupiers	
2	2/17	All interests in land comprising approximately 351 square metres of highway (Kingsway Park Close)	Haris Properties (Derby) Limited St Christopher's Way Pride Park Derby DE24 8JY (Co. No. 07785143) Title: DY352320	-	Haris Properties (Derby) Limited St Christopher's Way Pride Park Derby DE24 8JY (Co. No. 07785143)  Derby City Council Council House Corporation Street Derby DE1 2FS	
2	2/18	All interests in land comprising approximately 287 square metres of carpark, trees and shrubs south of Unit B2, Kingsway Industrial Park	lan Hunter Thomson Mount House Hazelwood Hill Hazelwood Belper Derbyshire DE56 4AD  Judith Thomson Mount House Hazelwood Hill Hazelwood Belper Derbyshire	Irongate Group Limited Kingsway Park Close Kingsway Industrial Park Derby DE22 3FT	Irongate Group Limited Kingsway Park Close Kingsway Industrial Park Derby DE22 3FT	Cambridge & Counties Bank Limited Charnwood Court 5B New Walk Leicester Leicestershire LE1 6TE (in respect of a charge that requires no disposition of registered estate without written consent, registered under title DY352320) National Grid Gas Plc 1-3 Strand



Land	Plot Ref	Description of		Category 1		Category 2
Plans Sheet No.		Land	Owners	Lessees or Tenants	Occupiers	
			DE56 4AD  David Booler Sipp Trustees Limited Halford House Charles Street Leicester LE1 1HL as trustees of SIPP Focus  Title: DY291353			London WC2N 5EH (Co. No. 02006000) (in respect of a gas pipeline and associated apparatus)  Severn Trent Water Limited Severn Trent Centre 2 St John's Street Coventry CV1 2LZ (Co. No. 02366686) (in respect of a culverted watercourse)  Openreach Limited Kelvin House 123 Judd Street London United Kingdom WC1H 9NP (Co. No. 10690039) (in respect of an underground telecommunications cable and associated apparatus)



Severn Trent Centre 2 St John's Street			rights over land comprising approximately 870 square metres of highway (Kingsway Park Close) and verge	Derby DE3 8SW  Atwal Kingsway Limited 142 Station Road Mickleover Derby DE3 5FL  Title: DY11826		Derby DE1 2FS (in respect of adopted highway)	
--	--	--	---	---	--	---	--



	Plot Ref	Description of		Category 1		Category 2
Sheet No.	Land	Owners	Lessees or Tenants	Occupiers		
2	2/19b	Temporary possession and use of land and acquisition of rights over land comprising approximately 2,136 square metres of highway (northbound carriageway of Kingsway Park Close)	Kang Kingsway Limited 84/86 St Thomas Road Derby DE3 8SW Atwal Kingsway Limited 142 Station Road Mickleover Derby DE3 5FL Title: DY11826	-	Derby City Council Council House-The Council House Corporation Street Derby DE1 2FS (in respect of adopted highway)	Coventry CV1 2LZ (Co. No. 02366686) (in respect of a deed of grant with pipeline and inspection rights dated 28 December 1988 and in respect of a water main, sewer and associated apparatus) Severn Trent Centre 2 St John's Street Coventry CV1 2LZ (in relation to a deed of grant granting rights for pipes and inspection dated 28 December 1988)  National Grid Gas Plc 1-3 Strand London WC2N 5EH (Co. No. 02006000) (in respect of a gas pipeline and associated apparatus)  Western Power Distribution (West Midlands East Midlands) Plc



Land	Plot Ref	Description of		Category 1		Category 2
Plans Sheet No.		Land	Owners	Lessees or Tenants	Occupiers	
						Bristol BS2 0TB (Co. No. 0360057402366923) (in respect of a high voltage electricity cable and associated apparatus)  Sevem Trent Water Limited Sevem Trent Centre 2 St John's Street Coventry CV1 2LZ (Co. No. 02366686) (in respect of a water main, sewer and associated apparatus)  Openreach Limited Kelvin House 123 Judd Street London United Kingdom WC1H 9NP (Co. No. 10690039) (in respect of an underground telecommunications cable and
						associated apparatus)
2	2/19c	All interests in land comprising	Kang Kingsway Limited	-	Derby City Council Council House-The	E.ON UK Plc Westwood Way
		approximately	84/86 St Thomas		Council House	Westwood Business Park



Land	Plot Ref	Description of		Category 1		Category 2
Plans Sheet No.	Sheet	Land	Owners	Lessees or Tenants	Occupiers	
		112 square metres of footway and amenity land (Kingsway Park Close)	Road Derby DE3 8SW  Atwal Kingsway Limited 142 Station Road Mickleover Derby DE3 5FL  Title: DY11826		Corporation Street Derby DE1 2FS	Coventry CV4 8LG (in respect of a transfer of the site of an electricity substation dated 20 July 1982 registered under title DY291353)  National Grid Gas Plc 1-3 Strand London WC2N 5EH (Co. No. 02006000) (in respect of a gas pipeline and associated apparatus)  Western Power Distribution (West Midlands East Midlands) Plc Avonbank Feeder Road Bristol BS2 0TB (Co. No. 0360057402366923) (in respect of a high voltage electricity cable and associated apparatus)  Openreach Limited Kelvin House 123 Judd Street



Land	Plot Ref	Description of		Category 1		Category 2
Plans Sheet No.		Land	Owners	Lessees or Tenants	Occupiers	
						London United Kingdom WC1H 9NP (Co. No. 10690039) (in respect of an underground telecommunications cable and associated apparatus)  Severn Trent Water Limited Severn Trent Centre 2 St John's Street Coventry CV1 2LZ (Co. No. 02366686) (in respect of a deed of grant with pipeline and inspection rights dated 28 December 1988 and in respect of a water main, sewer and associated apparatus)
2	2/20	All interests in land comprising approximately 6,682 square metres of scrubland, cycleway, footways and trees to the east of the A38	Unregistered / Unknown  Highways England Company Limited Bridge House 1 Walnut Tree Close Guildford Surrey	-	Highways England Company Limited Bridge House 1 Walnut Tree Close Guildford Surrey GU1 4LZ	Western Power Distribution (West MidlandsEast Midlands) Plc Avonbank Feeder Road Bristol BS2 0TB (Co. No. 0360057402366923) (in respect of a high voltage electricity cable and associated apparatus)



Land	Plot Ref	Description of		Category 1		Category 2
Plans Sheet No.		Land	Owners	Lessees or Tenants	Occupiers	
			GU1 4LZ			National Grid Gas Plc 1-3 Strand London WC2N 5EH (Co. No. 02006000) (in respect to a gas pipeline and associated apparatus)  Sevem Trent Water Limited Sevem Trent Centre 2 St John's Street Coventry CV1 2LZ (Co. No. 02366686) (in respect of a culverted watercourse, water main and associated apparatus)  Openreach Limited Kelvin House 123 Judd Street London United Kingdom WC1H 9NP (Co. No. 10690039) (in respect of an underground telecommunications cable and associated apparatus)





Land	Plot Ref	Description of Land	Category 1			Category 2
Plans Sheet No.			Owners	Lessees or Tenants	Occupiers	
2	2/21	All interests in land comprising approximately 4,045 square metres of highway (A38 southbound carriageway) together with scrubland, shrubs and trees between the carriageways	Unregistered / Unknown Highways England Company Limited Bridge House 1 Walnut Tree Close Guildford Surrey GU1 4LZ	-	Highways England Company Limited Bridge House 1 Walnut Tree Close Guildford Surrey GU1 4LZ	Hutchison 3G UK Limited Star House 20 Grenfell Road Maidenhead Berkshire SL6 1EH (Co. No. 03918124) (in respect of a telecommunications mast and associated apparatus) Sevem Trent Water Limited Sevem Trent Centre 2 St John's Street Coventry CV1 2LZ (Co. No. 02366686) (in respect of a culverted watercourse, sewer and associated apparatus)  Openreach Limited Kelvin House 123 Judd Street London United Kingdom WC1H 9NP (Co. No. 10690039) (in respect of an underground





Land	Plot Ref	Description of		Category 1		Category 2
Plans Sheet No.		Land	Owners	Lessees or Tenants	Occupiers	
						telecommunications cable and associated apparatus)
3	3/1a	All interests in land comprising approximately 484 square metres of highway (A38) and verge	Derby City Council Council House-The Council House Corporation Street Derby DE1 2FS Title: DY434631	-	Highways England Company Limited Bridge House 1 Walnut Tree Close Guildford Surrey GU1 4LZ	-
3	3/1b	Temporary possession and use of land comprising approximately 136 square metres of footway (Greenwich Drive North)	Derby City Council Council House-The Council House Corporation Street Derby DE1 2FS Title: DY434904	-	Derby City Council Council House-The Council House Corporation Street Derby DE1 2FS	-
3	3/1c	Temporary possession and use of land comprising approximately 6 square metres of footway (Greenwich Drive North)	Derby City Council Council House-The Council House Corporation Street Derby DE1 2FS Title: DY434911	-	Derby City Council Council House-The Council House Corporation Street Derby DE1 2FS	Sevem Trent Water Limited Sevem Trent Centre 2 St John's Street Coventry CV1 2LZ (Co. No. 02366686) (in respect of a foul gravity sewer and associated apparatus)



Land	Plot Ref	Description of		Category 1		Category 2
Plans Sheet No.		Land	Owners	Lessees or Tenants	Occupiers	
3	3/1d	Temporary possession and use of land comprising approximately 2,214 square metres of highway (Greenwich Drive North), footway, verge, grassland and trees	Derby City Council Council House-The Council House Corporation Street Derby DE1 2FS Title: DY434911		Derby City Council Council House-The Council House Corporation Street Derby DE1 2FS	National Grid Gas Plc 1-3 Strand London WC2N 5EH (Co. No. 02006000) (in respect of a gas pipeline and associated apparatus)  Western Power Distribution (West MidlandsEast Midlands) Plc Avonbank Feeder Road Bristol BS2 0TB (Co. No. 0360057402366923) (in respect of a high voltage electricity cable and associated apparatus)  Sevem Trent Water Limited Sevem Trent Centre 2 St John's Street Coventry CV1 2LZ (Co. No. 02366686) (in respect of a water main, sewer and associated apparatus)  Openreach Limited



Land	Plot Ref	Description of		Category 1		Category 2
Plans Sheet No.		Land	Owners	Lessees or Tenants	Occupiers	
						Kelvin House 123 Judd Street London United Kingdom WC1H 9NP (Co. No. 10690039) (in respect of an underground telecommunications cable and associated apparatus)  Virgin Media Limited Media House Bartley Wood Business Park Hook Hampshire RG27 9UP (Co. No. 02591237) (in respect of an underground telecommunications cable and associated apparatus)
3	3/1e	All interests in land comprising approximately 148 square metres of grassland and trees (A38)	Derby City Council Council House-The Council House Corporation Street Derby DE1 2FS Title: DY434911	_	Derby City Council Council House The Council House Corporation Street Derby DE1 2FS	Western Power Distribution (West MidlandsEast Midlands) Plc Avonbank Feeder Road Bristol BS2 0TB (Co. No. 0360057402366923) (in respect of a high voltage electricity cable and associated



Land	Plot Ref	Description of		Category 1		Category 2
Sheet No.		Land	Owners	Lessees or Tenants	Occupiers	
						apparatus)
						Severn Trent Water Limited Severn Trent Centre 2 St John's Street Coventry CV1 2LZ (Co. No. 02366686) (in respect of a sewer and associated apparatus)
						Openreach Limited Kelvin House 123 Judd Street London United Kingdom WC1H 9NP (Co. No. 10690039) (in respect of an underground telecommunications cable and associated apparatus)



Land	Plot Ref	Description of		Category 1		Category 2
Plans Sheet No.		Land	Owners	Lessees or Tenants	Occupiers	
3	3/1f	All interests in land comprising approximately 6,476 square metres of highway (A38) and verge	Derby City Council Council House-The Council House Corporation Street Derby DE1 2FS Title: DY434619		Highways England Company Limited Bridge House 1 Walnut Tree Close Guildford Surrey GU1 4LZ	National Grid Gas Plc 1-3 Strand London WC2N 5EH (Co. No. 02006000) (in respect of a gas pipeline and associated apparatus)  Western Power Distribution (West MidlandsEast Midlands) Plc Avonbank Feeder Road Bristol BS2 0TB (Co. No. 0360057402366923) (in respect of a high voltage electricity cable and associated apparatus)  Openreach Limited Kelvin House 123 Judd Street London United Kingdom WC1H 9NP (Co. No. 10690039) (in respect of an underground telecommunications cable and associated apparatus)



Land	Plot Ref	Description of		Category 1		Category 2
Plans Sheet No.		Land	Owners	Lessees or Tenants	Occupiers	
3	3/1g	Temporary possession and use of land comprising approximately 685 square metres of highway (Kingsway and Raleigh Street), cycleway and verge	Derby City Council Council House-The Council House Corporation Street Derby DE1 2FS Title: DY434585		Derby City Council Council House The Council House Corporation Street Derby DE1 2FS  Highways England Company Limited Bridge House 1 Walnut Tree Close Guildford Surrey GU1 4LZ  Sustrans 2 Cathedral Square College Green Bristol BS1 5DD (in respect of cycle way Mickleover Cycle Trail - NCN 54 and NCN 68)	National Grid Gas Plc 1-3 Strand London WC2N 5EH (Co. No. 02006000) (in respect of a gas pipeline and associated apparatus)  Western Power Distribution (West MidlandsEast Midlands) Plc Avonbank Feeder Road Bristol BS2 0TB (Co. No. 0360057402366923) (in respect of a high voltage electricity cable and associated apparatus)  Severn Trent Water Limited Severn Trent Centre 2 St John's Street Coventry CV1 2LZ (Co. No. 02366686) (in respect of a water main, sewer and associated apparatus)



Land	Plot Ref	Description of		Category 1		Category 2
Plans Sheet No.		Land	Owners	Lessees or Tenants	Occupiers	
						Openreach Limited Kelvin House 123 Judd Street London United Kingdom WC1H 9NP (Co. No. 10690039) (in respect of an underground telecommunications cable and associated apparatus)  Virgin Media Limited Media House Bartley Wood Business Park Hook Hampshire RG27 9UP (Co. No. 02591237) (in respect of an underground telecommunications cable and associated apparatus)
3	3/1h	Temporary possession and use of land comprising approximately 230 square metres of highway (Raleigh	Derby City Council Council House-The Council House Corporation Street Derby DE1 2FS  Title: DY434619	-	Derby City Council Council House The Council House Corporation Street Derby DE1 2FS Highways England	National Grid Gas Plc 1-3 Strand London WC2N 5EH (Co. No. 02006000) (in respect of a gas pipeline and associated apparatus)



Land	Plot Ref	Description of		Category 1		Category 2
Plans Sheet No.		Land	Owners	Lessees or Tenants	Occupiers	
		Street and Thurcroft Close), verge, cycleway and footway			Company Limited Bridge House 1 Walnut Tree Close Guildford Surrey GU1 4LZ Sustrans 2 Cathedral Square College Green Bristol BS1 5DD (in respect of cycle way Mickleover Cycle Trail - NCN 54 and NCN 68)	Western Power Distribution (West Midlands East Midlands) Plc Avonbank Feeder Road Bristol BS2 0TB (Co. No. 0360057402366923) (in respect of a high voltage electricity cable and associated apparatus)  Severn Trent Water Limited Severn Trent Centre 2 St John's Street Coventry CV1 2LZ (Co. No. 02366686) (in respect of a water main and associated apparatus)  Openreach Limited Kelvin House 123 Judd Street London United Kingdom WC1H 9NP (Co. No. 10690039) (in respect of an underground telecommunications cable and



Land Plot R			Category 1		Category 2
Plans Sheet No.	Land	Owners	Lessees or Tenants	Occupiers	
3 3/1i	Temporary possession and use of land comprising approximately 1,779 square metres of highway (Thurcroft Close and Windmill Hill Lane), verge, footway and cycleway	Derby City Council Council House-The Council House Corporation Street Derby DE1 2FS Title: DY434619		Derby City Council Council House-The Council House Corporation Street Derby DE1 2FS  Sustrans 2 Cathedral Square College Green Bristol BS1 5DD (in respect of cycle way Mickleover Cycle Trail - NCN 54 and NCN 68)	Associated apparatus)  National Grid Gas Plc 1-3 Strand London WC2N 5EH (Co. No. 02006000) (in respect of a gas pipeline and associated apparatus)  Western Power Distribution (West MidlandsEast Midlands) Plc Avonbank Feeder Road Bristol BS2 0TB (Co. No. 0360057402366923) (in respect of a high voltage electricity cable and associated apparatus)  Severn Trent Water Limited Severn Trent Centre 2 St John's Street Coventry CV1 2LZ (Co. No. 02366686) (in respect of a water main and associated apparatus)



Land	Plot Ref	Description of		Category 1		Category 2
Plans Sheet No.		Land	Owners	Lessees or Tenants	Occupiers	
						Openreach Limited Kelvin House 123 Judd Street London United Kingdom WC1H 9NP (Co. No. 10690039) (in respect of an underground telecommunications cable and associated apparatus)  Virgin Media Limited Media House Bartley Wood Business Park Hook Hampshire RG27 9UP (Co. No. 02591237) (in respect of an underground telecommunications cable and associated apparatus)
3	3/1j	Temporary possession and use of land comprising approximately 8 square metres of footway and grassland	Derby City Council Council House-The Council House Corporation Street Derby DE1 2FS  Title: DY434911	-	Derby City Council Council House The Council House Corporation Street Derby DE1 2FS	-



Land	Plot Ref	Description of		Category 1		Category 2
Plans Sheet No.		Land	Owners	Lessees or Tenants	Occupiers	
		(Greenwich Drive North)				
3	3/1k	All interests in land comprising approximately 30 square metres of grassland (Greenwich Drive North)	Derby City Council Council House The Council House Corporation Street Derby DE1 2FS  Title: DY434911	-	Derby City Council Council House-The Council House Corporation Street Derby DE1 2FS	National Grid Gas Plc 1-3 Strand London WC2N 5EH (Co. No. 02006000) (in respect of a gas pipeline and associated apparatus)  Severn Trent Water Limited Severn Trent Centre 2 St John's Street Coventry CV1 2LZ (Co. No. 02366686) (in respect of a sewer and associated apparatus)
3	3/11	All interests in land comprising approximately 31 square metres of verge (Windmill Hill Lane)	Derby City Council Council House The Council House Corporation Street Derby DE1 2FS  Title: DY435080	-	Derby City Council Council House The Council House Corporation Street Derby DE1 2FS	-



3	3/1m	All interests in land comprising approximately 5,540 square metres of highway (A38 and Enfield Road), verge, footway, cycleway, grassland and trees	Derby City Council Council House The Council House Corporation Street Derby DE1 2FS Title: DY435080	-	Highways England Company Limited Bridge House 1 Walnut Tree Close Guildford Surrey GU1 4LZ  Derby City Council Council House The Council House Corporation Street Derby DE1 2FS	National Grid Gas Plc 1-3 Strand London WC2N 5EH (Co. No. 02006000) (in respect of a gas pipeline and associated apparatus) Western Power Distribution (West MidlandsEast Midlands) Plc Avonbank Feeder Road Bristol BS2 0TB (Co. No. 0360057402366923) (in respect of a high voltage electricity cable and associated apparatus)  Severn Trent Water Limited Severn Trent Centre 2 St John's Street Coventry CV1 2LZ (Co. No. 02366686) (in respect of a sewer, water main and associated apparatus)
						and associated apparatus)  Openreach Limited Kelvin House 123 Judd Street London United Kingdom



ry 1 Category 2
333341333
WC1H 9NP (Co. No. 10690039) (in respect of an underground telecommunications cable and associated apparatus)  Derby City Council Council House_The Council House Corporation Street Derby DE1 2FS  National Grid Gas Plc 1-3 Strand London WC2N 5EH (Co. No. 02006000) (in respect of a gas pipeline and associated apparatus)  Western Power Distribution (Wester Road Bristol BS2 0TB (Co. No. 0360057402366923) (in respect of a high voltage electricity cable and associated apparatus)  Severn Trent Water Limited Severn Trent Centre
ees ant



Land	Plot Ref	Description of		Category 1		Category 2
Plans Sheet No.		Land	Owners	Lessees or Tenants	Occupiers	
3	3/10	All interests in land comprising approximately 1,247 square metres of grassland and trees (Greenwich Drive North)	Derby City Council Council House_The Council House Corporation Street Derby DE1 2FS Title: DY435080	-	Derby City Council Council House The Council House Corporation Street Derby DE1 2FS	(Co. No. 02366686) (in respect of a water main, sewer and associated apparatus)  Virgin Media Limited Media House Bartley Wood Business Park Hook Hampshire RG27 9UP (Co. No. 02591237) (in respect of an underground telecommunications cable and associated apparatus)  National Grid Gas Plc 1-3 Strand London WC2N 5EH (Co. No. 02006000) (in respect of a gas pipeline and associated apparatus)  Western Power Distribution (West Midlands East Midlands) Plc Avonbank Feeder Road Bristol BS2 0TB (Co. No. 0360057402366923)



Land	Plot Ref	Description of		Category 1		Category 2
Plans Sheet No.		Land	Owners	Lessees or Tenants	Occupiers	
						(in respect of a high voltage electricity cable and associated apparatus)  Severn Trent Water Limited Severn Trent Centre 2 St John's Street Coventry CV1 2LZ (Co. No. 02366686) (in respect of a sewer and associated apparatus)  Openreach Limited Kelvin House 123 Judd Street London United Kingdom WC1H 9NP (Co. No. 10690039) (in respect of an underground telecommunications cable and associated apparatus)



3	3/1p	Temporary possession and use of land and acquisition of rights over land comprising approximately 999 square metres of highway (Enfield Road), verge and footway	Derby City Council Council House-The Council House Corporation Street Derby DE1 2FS Title: DY435080	Derby City Council Council House-The Council House Corporation Street Derby DE1 2FS	National Grid Gas Plc 1-3 Strand London WC2N 5EH (Co. No. 02006000) (in respect of a gas pipeline and associated apparatus) Western Power Distribution (West MidlandsEast Midlands) Plc Avonbank Feeder Road Bristol BS2 0TB (Co. No. 0360057402366923) (in respect of a high voltage electricity cable and associated apparatus)  Severn Trent Water Limited Severn Trent Centre 2 St John's Street Coventry
					Severn Trent Centre 2 St John's Street
					Openreach Limited Kelvin House 123 Judd Street London United Kingdom WC1H 9NP



Land	Plot Ref	Description of		Category 1		Category 2
Plans Sheet No.		Land	Owners	Lessees or Tenants	Occupiers	
	3/1q	Temporary possession and use of land and acquisition of rights over land comprising approximately 553 square metres of highway (Enfield Road), footway and grassland	Derby City Council Council House_The Council House Corporation Street Derby DE1 2FS Title: DY435098	-	Derby City Council Council House The Council House Corporation Street Derby DE1 2FS	(Co. No. 10690039) (in respect of an underground telecommunications cable and associated apparatus) National Grid Gas Plc 1-3 Strand London WC2N 5EH (Co. No. 02006000) (in respect of a gas pipeline and associated apparatus)  Western Power Distribution (West Midlands East Midlands) Plc Avonbank Feeder Road Bristol BS2 0TB (Co. No. 0360057402366923) (in respect of a high voltage electricity cable and associated apparatus)  Severn Trent Water Limited
						Severn Trent Centre 2 St John's Street Coventry CV1 2LZ (Co. No. 02366686)





Land	Plot Ref	Description of		Category 1		Category 2
Plans Sheet No.	Land	Owners	Lessees or Tenants	Occupiers		
						(in respect of a water main, sewer and associated apparatus)  Openreach Limited Kelvin House 123 Judd Street London United Kingdom WC1H 9NP (Co. No. 10690039) (in respect of an underground telecommunications cable and associated apparatus)  Virgin Media Limited Media House Bartley Wood Business Park Hook Hampshire RG27 9UP (Co. No. 02591237)
						(in respect of an underground telecommunications cable and associated apparatus)
3	3/1r	All interests in land comprising approximately 467 square metres of	Derby City Council Council House-The Council House Corporation Street Derby	-	Derby City Council Council House-The Council House Corporation Street Derby	Western Power Distribution (West MidlandsEast Midlands) Plc Avonbank Feeder Road Bristol



Land	Plot Ref	Description of		Category 1		Category 2
Plans Sheet No.		Land	Owners	Lessees or Tenants	Occupiers	
		grassland (A38 and Enfield Road)	DE1 2FS Title: DY435080		DE1 2FS  Highways England Company Limited Bridge House 1 Walnut Tree Close Guildford Surrey GU1 4LZ	BS2 0TB (Co. No. 0360057402366923) (in respect of a high voltage electricity cable and associated apparatus)  Severn Trent Water Limited Severn Trent Centre 2 St John's Street Coventry CV1 2LZ (Co. No. 02366686) (in respect of a water main, sewer and associated apparatus)
3	3/1s	All interests in land comprising approximately 7,837 square metres of highway (A38, Markeaton roundabout and Enfield Road), verge, footway and cycleway	Derby City Council Council House_The Council House Corporation Street Derby DE1 2FS Title: DY435098	-	Highways England Company Limited Bridge House 1 Walnut Tree Close Guildford Surrey GU1 4LZ  Derby City Council Council House The Council House Corporation Street Derby DE1 2FS	National Grid Gas Plc 1-3 Strand London WC2N 5EH (Co. No. 02006000) (in respect of a gas pipeline and associated apparatus)  Western Power Distribution (West MidlandsEast Midlands) Plc Avonbank Feeder Road Bristol BS2 0TB (Co. No. 0360057402366923)



Land	Plot Ref	Description of		Category 1		Category 2
Plans Sheet No.		Land	Owners	Lessees or Tenants	Occupiers	
						(in respect of a high voltage electricity cable and associated apparatus)  Severn Trent Water Limited Severn Trent Centre 2 St John's Street Coventry CV1 2LZ (Co. No. 02366686) (in respect of a water main, sewer and associated apparatus)  Openreach Limited Kelvin House 123 Judd Street London United Kingdom WC1H 9NP (Co. No. 10690039) (in respect of an underground telecommunications cable and associated apparatus)  Virgin Media Limited Media House Bartley Wood Business Park Hook Hampshire



Land	Plot Ref	Description of		Category 1		Category 2
Plans Sheet No.		Land	Owners	Lessees or Tenants	Occupiers	
3	3/1t	Temporary possession and use of land comprising approximately 136 square metres of verge, access and footway (A52)	Derby City Council Council House-The Council House Corporation Street Derby DE1 2FS Title: DY435098	-	Derby City Council Council House The Council House Corporation Street Derby DE1 2FS	RG27 9UP (Co. No. 02591237) (in respect of an underground telecommunications cable and associated apparatus)  Western Power Distribution (West MidlandsEast Midlands) Plc Avonbank Feeder Road Bristol BS2 0TB (Co. No. 0360057402366923) (in respect of a high voltage electricity cable and associated apparatus)  Severn Trent Water Limited Severn Trent Centre 2 St John's Street Coventry CV1 2LZ (Co. No. 02366686) (in respect of a foul gravity sewer and associated apparatus)  Openreach Limited Kelvin House 123 Judd Street London



Land	Plot Ref	Description of		Category 1		Category 2
Plans Sheet No.		Land	Owners	Lessees or Tenants	Occupiers	
No. 3	3/1u	All interests in land comprising approximately 725 square metres of boundary wall, parkland, trees and access road (Markeaton Park)	Derby City Council Council House-The Council House Corporation Street Derby DE1 2FS Title: DY430794	-	Derby City Council Council House-The Council House Corporation Street Derby DE1 2FS	United Kingdom WC1H 9NP (Co. No. 10690039) (in respect of an underground telecommunications cable and associated apparatus) Western Power Distribution (West MidlandsEast Midlands) Plc Avonbank Feeder Road Bristol BS2 0TB (Co. No. 0360057402366923) (in respect of a high voltage electricity cable and associated apparatus)
						Hutchison 3G UK Limited Star House 20 Grenfell Road Maidenhead Berkshire SL6 1EH (Co. No. 03918124) (in respect of a telecommunications mast and associated apparatus)
3	3/1v	Temporary possession and	Derby City Council Council House The	-	Derby City Council	Western Power Distribution (Western Power Distribution (Western Power Distribution (Western Power Distribution) Plc



Land	Plot Ref	Description of		Category 1		Category 2
Plans Sheet No.		Land	Owners	Lessees or Tenants	Occupiers	
		use of land comprising approximately 11,374 square metres of parkland (Markeaton Park)	Council House Corporation Street Derby DE1 2FS Title: DY430794		Council House Corporation Street Derby DE1 2FS	Avonbank Feeder Road Bristol BS2 0TB (Co. No. 0360057402366923) (in respect of a high voltage electricity cable and associated apparatus)  Openreach Limited Kelvin House 123 Judd Street London United Kingdom WC1H 9NP (Co. No. 10690039) (in respect of an underground telecommunications cable and associated apparatus)
3	3/1w	Temporary possession and use of land and acquisition of rights over land comprising approximately 2,269 square metres of access road, footway	Derby City Council Council House-The Council House Corporation Street Derby DE1 2FS Title: DY430794	-	Derby City Council Council House-The Council House Corporation Street Derby DE1 2FS	Western Power Distribution (West MidlandsEast Midlands) Plc Avonbank Feeder Road Bristol BS2 0TB (Co. No. 0360057402366923) (in respect of a high voltage electricity cable and associated apparatus)



Land	Plot Ref	Description of		Category 1		Category 2
Plans Sheet No.	La	Land Owners Lessees or Tenants		Occupiers		
		parkland and public toilets (Markeaton Park)				Severn Trent Water Limited Severn Trent Centre 2 St John's Street Coventry CV1 2LZ (Co. No. 02366686) (in respect of a water main and associated apparatus)  Openreach Limited Kelvin House 123 Judd Street London United Kingdom WC1H 9NP (Co. No. 10690039) (in respect of an underground telecommunications cable and associated apparatus)



Land	Plot Ref	Description of		Category 1		Category 2
Plans Sheet No.		Land	Owners	Lessees or Tenants	Occupiers	
3	3/1x	Temporary possession and use of land and acquisition of rights over land comprising approximately in land comprising approximately 198 square metres of highway verge and footway (Markeaton Park)	Derby City Council Council House-The Council House Corporation Street Derby DE1 2FS Title: DY430794	-	Derby City Council Council House The Council House Corporation Street Derby DE1 2FS  Highways England Company Limited Bridge House 1 Walnut Tree Close Guildford Surrey GU1 4LZ	Western Power Distribution (West MidlandsEast Midlands) Plc Avonbank Feeder Road Bristol BS2 0TB (Co. No. 0360057402366923) (in respect of a high voltage electricity cable and associated apparatus)  Severn Trent Water Limited Severn Trent Centre 2 St John's Street Coventry CV1 2LZ (Co. No. 02366686) (in respect of a water main, foul gravity sewer and associated apparatus)
3	3/1y	All interests in land comprising approximately 9,205 square metres of highway (A38) and Queensway footway, cycleway, verge,	Derby City Council Council House_The Council House Corporation Street Derby DE1 2FS Title: DY431115	-	Highways England Company Limited Bridge House 1 Walnut Tree Close Guildford Surrey GU1 4LZ Derby City Council	National Grid Gas Plc 1-3 Strand London WC2N 5EH (Co. No. 02006000) (in respect of a gas pipeline and associated apparatus) Western Power Distribution (West



Land	Plot Ref	Description of		Category 1		Category 2
Plans Sheet No.		Land	Owners	Lessees or Tenants	Occupiers	
		and trees (Markeaton Roundabout)			Council House_The Council House Corporation Street Derby DE1 2FS	MidlandsEast Midlands) Plc Avonbank Feeder Road Bristol BS2 0TB (Co. No. 0360057402366923) (in respect of high voltage electricity cable and associated apparatus)  Severn Trent Water Limited Severn Trent Centre 2 St John's Street Coventry CV1 2LZ (Co. No. 02366686) (in respect of a water main, sewer and associated apparatus)  Openreach Limited Kelvin House 123 Judd Street London United Kingdom WC1H 9NP (Co. No. 10690039) (in respect of an underground telecommunications cable and associated apparatus)





Land	Plot Ref	Description of		Category 1		Category 2
Plans Sheet No.		Land	Owners	Lessees or Tenants	Occupiers	
3	3/1z	All interests in land comprising approximately 10 square metres of footway (A38)	Derby City Council Council House The Council House Corporation Street Derby DE1 2FS Title: DY430794	-	Derby City Council Council House-The Council House Corporation Street Derby DE1 2FS  Highways England Company Limited Bridge House 1 Walnut Tree Close Guildford Surrey	Virgin Media Limited Media House Bartley Wood Business Park Hook Hampshire RG27 9UP (Co. No. 02591237) (in respect of an underground telecommunications cable and associated apparatus)
3	3/1aa	Temporary possession and use of land and	Derby City Council Council House-The Council House	-	GU1 4LZ  Derby City Council  Council House-The  Council House	Western Power Distribution (West Midlands East Midlands) Plc Avonbank
		acquisition of	Corporation Street		Corporation Street	Feeder Road



Land	Plot Ref	Description of		Category 1		Category 2
Plans Sheet No.		Land	Owners	Lessees or Tenants	Occupiers	
		rights over land comprising approximately 649 square metres of parkland (Markeaton Park) and access	Derby DE1 2FS Title: DY430794		Derby DE1 2FS	Bristol BS2 0TB (Co. No. 0360057402366923) (in respect of a high voltage electricity cable and associated apparatus)  Openreach Limited Kelvin House 123 Judd Street London United Kingdom WC1H 9NP (Co. No. 10690039) (in respect of an underground telecommunications cable and associated apparatus)
3	3/2a	All interests in land comprising approximately 4,665 square metres of highway (northbound carriageway of A38), verge and footway	Highways England Company Limited Bridge House 1 Walnut Tree Close Guildford Surrey GU1 4LZ Title: DY55584	-	Highways England Company Limited Bridge House 1 Walnut Tree Close Guildford Surrey GU1 4LZ	National Grid Gas Plc 1-3 Strand London WC2N 5EH (Co. No. 02006000) (in respect of a gas pipeline and associated apparatus) Western Power Distribution (West Midlands East Midlands) Plc Avonbank Feeder Road



Land	Plot Ref	Description of		Category 1		Category 2
Plans Sheet No.		Land	Owners	Lessees or Tenants	Occupiers	
No.						Bristol BS2 0TB (Co. No. 0360057402366923) (in respect of a high voltage electricity cable and associated apparatus)  Severn Trent Water Limited Severn Trent Centre 2 St John's Street Coventry CV1 2LZ (Co. No. 02366686) (in respect of a foul gravity sewer and associated apparatus)  Openreach Limited Kelvin House 123 Judd Street London United Kingdom WC1H 9NP
						(in respect of a foul gravity sewer and associated apparatus)  Openreach Limited Kelvin House 123 Judd Street London United Kingdom



3	3/2b	All interests in land comprising approximately 700 square metres of highway (southbound carriageway of A38) and verge	Highways England Company Limited Bridge House 1 Walnut Tree Close Guildford Surrey GU1 4LZ  Title: DY55584	-	Highways England Company Limited Bridge House 1 Walnut Tree Close Guildford Surrey GU1 4LZ	Western Power Distribution (West MidlandsEast Midlands) Plc Avonbank Feeder Road Bristol BS2 0TB (Co. No. 0360057402366923) (in respect of a high voltage electricity cable and associated apparatus)  Severn Trent Water Limited Severn Trent Centre 2 St John's Street Coventry CV1 2LZ (Co. No. 02366686) (in respect of a water main and associated apparatus)  Openreach Limited Kelvin House 123 Judd Street London United Kingdom WC1H 9NP (Co. No. 10690039) (in respect of an underground telecommunications cable and associated apparatus)
3	3/2c	All interests in land comprising approximately 46 square metres of	Highways England Company Limited Bridge House 1 Walnut Tree	-	Derby City Council Council House The Council House Corporation Street	National Grid Gas Plc 1-3 Strand London WC2N 5EH



Land	Plot Ref	Description of		Category 1		Category 2
Plans Sheet No.		Land	Owners	Lessees or Tenants	Occupiers	
		highway (A38), cycleway and footway	Close Guildford Surrey GU1 4LZ Title: DY55584		Derby DE1 2FS  Sustrans 2 Cathedral Square College Green Bristol BS1 5DD (in respect of cycle way Mickleover Cycle Trail - NCN 54 and NCN 68)	(Co. No. 02006000) (in respect of a gas pipeline and associated apparatus)  Western Power Distribution (West MidlandsEast Midlands) Plc Avonbank Feeder Road Bristol BS2 0TB (Co. No. 0360057402366923) (in respect of a high voltage electricity cable and associated apparatus)  Severn Trent Water Limited Severn Trent Centre 2 St John's Street Coventry CV1 2LZ (Co. No. 02366686) (in respect of a water main and associated apparatus)  Openreach Limited Kelvin House 123 Judd Street London United Kingdom





Land	Plot Ref	Description of		Category 1		Category 2
Plans Sheet No.		Land	Owners	Lessees or Tenants	Occupiers	
						WC1H 9NP (Co. No. 10690039) (in respect of an underground telecommunications cable and associated apparatus)
3	3/2d	All interests in land comprising approximately 31 square metres of footway (Raleigh Street)	Highways England Company Limited Bridge House 1 Walnut Tree Close Guildford Surrey GU1 4LZ Title: DY55584	-	Derby City Council Council House The Council House Corporation Street Derby DE1 2FS	Openreach Limited Kelvin House 123 Judd Street London United Kingdom WC1H 9NP (Co. No. 10690039) (in respect of an underground telecommunications cable and associated apparatus)
3	3/2e	All interests in land comprising approximately 261 square metres of highway (Raleigh Street), verge, cycleway and footway	Highways England Company Limited Bridge House 1 Walnut Tree Close Guildford Surrey GU1 4LZ Title: DY55584	-	Derby City Council Council House The Council House Corporation Street Derby DE1 2FS  Highways England Company Limited Bridge House 1 Walnut Tree Close Guildford Surrey GU1 4LZ	National Grid Gas Plc 1-3 Strand London WC2N 5EH (Co. No. 02006000) (in respect of a gas pipeline and associated apparatus) Western Power Distribution (West Midlands East Midlands) Plc Avonbank Feeder Road Bristol BS2 0TB



Land	Plot Ref	Description of		Category 1		Category 2
Plans Sheet No.		Land	Owners	Lessees or Tenants	Occupiers	
					Sustrans 2 Cathedral Square College Green Bristol BS1 5DD (in respect of cycle way Mickleover Cycle Trail - NCN 54 and NCN 68)	(Co. No. 0360057402366923) (in respect of a high voltage electricity cable and associated apparatus)  Severn Trent Water Limited Severn Trent Centre 2 St John's Street Coventry CV1 2LZ (Co. No. 02366686) (in respect of a water main and associated apparatus)  Openreach Limited Kelvin House 123 Judd Street London United Kingdom WC1H 9NP (Co. No. 10690039) (in respect of an underground telecommunications cable and associated apparatus)
3	3/2f	All interests in land comprising approximately 550 square metres of	Highways England Company Limited Bridge House 1 Walnut Tree Close	-	Highways England Company Limited Bridge House 1 Walnut Tree Close Guildford	Western Power Distribution (West MidlandsEast Midlands) Plc Avonbank Feeder Road Bristol



Land	Plot Ref	Description of		Category 1		Category 2
Plans Sheet No.		Land	Owners	Lessees or Tenants	Occupiers	
		highway (southbound carriageway of A38 and Thurcroft Close) and verge	Guildford Surrey GU1 4LZ Title: DY55584		Surrey GU1 4LZ  Derby City Council Council House The Council House Corporation Street Derby DE1 2FS	BS2 0TB (Co. No. 0360057402366923) (in respect of a high voltage electricity cable and associated apparatus)  Severn Trent Water Limited Severn Trent Centre 2 St John's Street Coventry CV1 2LZ (Co. No. 02366686) (in respect of a water main and associated apparatus)
3	3/2g	All interests in land comprising approximately 372 square metres of footway, cycleway and verge (A38)	Highways England Company Limited Bridge House 1 Walnut Tree Close Guildford Surrey GU1 4LZ Title: DY147212	-	Highways England Company Limited Bridge House 1 Walnut Tree Close Guildford Surrey GU1 4LZ	Western Power Distribution (West Midlands East Midlands) Plc Avonbank Feeder Road Bristol BS2 0TB (Co. No. 0360057402366923) (in respect of a high voltage electricity cable and associated apparatus)  Openreach Limited Kelvin House 123 Judd Street London



Land	Plot Ref	Description of		Category 1		Category 2
Plans Sheet No.		Land	Owners	Lessees or Tenants	Occupiers	
						United Kingdom WC1H 9NP (Co. No. 10690039) (in respect of an underground telecommunications cable and associated apparatus)  Virgin Media Limited Media House Bartley Wood Business Park Hook Hampshire RG27 9UP (Co. No. 02591237) (in respect of an underground telecommunications cable and associated apparatus)
3	3/2h	All interests in land comprising approximately 3,082 square metres of highway (A52) and Markeaton roundabout), verge, footway and cycleway	Highways England Company Limited Bridge House 1 Walnut Tree Close Guildford Surrey GU1 4LZ Title: DY428087	-	Derby City Council Council House The Council House Corporation Street Derby DE1 2FS  Highways England Company Limited Bridge House 1 Walnut Tree Close Guildford	National Grid Gas Plc 1-3 Strand London WC2N 5EH (Co. No. 02006000) (in respect of a gas pipeline and associated apparatus) Western Power Distribution (West MidlandsEast Midlands) Plc Avonbank Feeder Road



Land	Plot Ref	Description of		Category 1		Category 2
Plans Sheet No.		Land	Owners	Lessees or Tenants	Occupiers	
					Surrey GU1 4LZ	Bristol BS2 0TB (Co. No. 0360057402366923) (in respect of a high voltage electricity cable and associated apparatus)  Severn Trent Water Limited Severn Trent Centre 2 St John's Street Coventry CV1 2LZ (Co. No. 02366686) (in respect of a water main and associated apparatus)  Openreach Limited Kelvin House 123 Judd Street London United Kingdom WC1H 9NP (Co. No. 10690039) (in respect of an underground telecommunications cable and associated apparatus)
3	3/2i	All interests in land comprising approximately	Highways England Company Limited Bridge House	-	Derby City Council Council House-The Council House	National Grid Gas Plc 1-3 Strand London



Land	Plot Ref	Description of		Category 1		Category 2
Plans Sheet No.		Land	Owners	Lessees or Tenants	Occupiers	
		119 square metres of footway and verge (A52)	1 Walnut Tree Close Guildford Surrey GU1 4LZ Title: DY427986		Corporation Street Derby DE1 2FS	WC2N 5EH (Co. No. 02006000) (in respect of a gas pipeline and associated apparatus)  Severn Trent Water Limited Severn Trent Centre 2 St John's Street Coventry CV1 2LZ (Co. No. 02366686) (in respect of a water main and associated apparatus)  Openreach Limited Kelvin House 123 Judd Street London United Kingdom WC1H 9NP (Co. No. 10690039) (in respect of an underground telecommunications cable and associated apparatus)
3	3/2j	All interests in land comprising approximately 183 square metres of verge	Highways England Company Limited Bridge House 1 Walnut Tree Close	-	Derby City Council Council House The Council House Corporation Street Derby	Openreach Limited Kelvin House 123 Judd Street London United Kingdom



Land	Plot Ref	Description of		Category 1		Category 2
Plans Sheet No.		Land	Owners	Lessees or Tenants	Occupiers	_
		(A52)	Guildford Surrey GU1 4LZ Title: DY428087		DE1 2FS	WC1H 9NP (Co. No. 10690039) (in respect of an underground telecommunications cable and associated apparatus)
3	3/2k	All interests in land comprising approximately 531 square metres of highway (A52), verge and bus stop	Highways England Company Limited Bridge House 1 Walnut Tree Close Guildford Surrey GU1 4LZ Title: DY427948	-	Derby City Council Council House-The Council House Corporation Street Derby DE1 2FS	National Grid Gas Plc 1-3 Strand London WC2N 5EH (Co. No. 02006000) (in respect of a gas pipeline and associated apparatus)  Openreach Limited Kelvin House 123 Judd Street London United Kingdom WC1H 9NP (Co. No. 10690039) (in respect of an underground telecommunications cable and associated apparatus)



3	3/21	All interests in land comprising approximately 171 square metres of verge and access road (Markeaton Park)	Highways England Company Limited Bridge House 1 Walnut Tree Close Guildford Surrey GU1 4LZ Title: DY427937		Derby City Council Council House-The Council House Corporation Street Derby DE1 2FS	Openreach Limited Kelvin House 123 Judd Street London United Kingdom WC1H 9NP (Co. No. 10690039) (in respect of an underground telecommunications cable and associated apparatus)  Hutchison 3G UK Limited Star House 20 Grenfell Road Maidenhead Berkshire SL6 1EH (Co. No. 03918124) (in respect of a telecommunications mast and associated apparatus)  Cornerstone Telecommunications Infrastructure Limited Arlington Business Park Building 1530 Theale Reading RG7 4SA (Co. No. 08087551) (in respect of a telecommunications mast and associated apparatus)
3	3/2m	All interests in	Highways England	-	Derby City Council	-





Land	Plot Ref	Description of		Category 1		Category 2
Plans Sheet No.		Land	Owners	Lessees or Tenants	Occupiers	
		land comprising approximately 3 square metres of footway (A52)	Company Limited Bridge House 1 Walnut Tree Close Guildford Surrey GU1 4LZ		Council House The Council House Corporation Street Derby DE1 2FS	
3	3/2n	All interests in land comprising approximately 12 square metres of footway (A52)	Highways England Company Limited Bridge House 1 Walnut Tree Close Guildford Surrey GU1 4LZ Title: DY147212	-	Derby City Council Council House-The Council House Corporation Street Derby DE1 2FS	-
3	3/20	All interests in land comprising approximately 39 square metres of highway (A52), footway and cycleway	Highways England Company Limited Bridge House 1 Walnut Tree Close Guildford Surrey GU1 4LZ Title: DY230255	-	Highways England Company Limited Bridge House 1 Walnut Tree Close Guildford Surrey GU1 4LZ  Derby City Council Council House The	National Grid Gas Plc 1-3 Strand London WC2N 5EH (Co. No. 02006000) (in respect of a gas pipeline and associated apparatus) Western Power Distribution (West MidlandsEast Midlands) Plc



Land	Plot Ref	Description of		Category 1		Category 2
Plans Sheet No.		Land	Owners	Lessees or Tenants	Occupiers	
					Council House Corporation Street Derby DE1 2FS	Avonbank Feeder Road Bristol BS2 0TB (Co. No. 0360057402366923) (in respect of a high voltage electricity cable and associated apparatus)  Openreach Limited Kelvin House 123 Judd Street London United Kingdom WC1H 9NP (Co. No. 10690039) (in respect of an underground telecommunications cable and associated apparatus)  Virgin Media Limited Media House Bartley Wood Business Park Hook Hampshire RG27 9UP (Co. No. 02591237) (in respect of an underground telecommunications cable and



Land	Plot Ref	Description of		Category 1		Category 2
Plans Sheet No.		Land	Owners	Lessees or Tenants	Occupiers	
3	3/2p	All interests in land comprising approximately 8 square metres of footway (A52)	Highways England Company Limited Bridge House 1 Walnut Tree Close Guildford Surrey GU1 4LZ  Title: DY439340	-	Derby City Council Council House-The Council House Corporation Street Derby DE1 2FS	associated apparatus)  National Grid Gas Plc 1-3 Strand London WC2N 5EH (Co. No. 02006000) (in respect of a gas pipeline and associated apparatus)  Western Power Distribution (West MidlandsEast Midlands) Plc Avonbank Feeder Road Bristol BS2 0TB (Co. No. 0360057402366923) (in respect of a high voltage electricity cable and associated apparatus)  Openreach Limited Kelvin House 123 Judd Street London United Kingdom WC1H 9NP (Co. No. 10690039) (in respect of an underground telecommunications cable and



Land	Plot Ref	Description of		Category 1		Category 2
Plans Sheet No.		Owners	Lessees or Tenants	Occupiers		
3	3/2q	All interests in land comprising approximately 79 square metres of highway (A38)	Highways England Company Limited Bridge House 1 Walnut Tree Close Guildford Surrey GU1 4LZ Title: DY147212	-	Highways England Company Limited Bridge House 1 Walnut Tree Close Guildford Surrey GU1 4LZ	associated apparatus)  Virgin Media Limited Media House Bartley Wood Business Park Hook Hampshire RG27 9UP (Co. No. 02591237) (in respect of an underground telecommunications cable and associated apparatus)  Western Power Distribution (West MidlandsEast Midlands) Plc Avonbank Feeder Road Bristol BS2 0TB (Co. No. 0360057402366923) (in respect of a high voltage electricity cable and associated apparatus)  Openreach Limited
						Kelvin House 123 Judd Street London United Kingdom



Land	Plot Ref	Description of		Category 1		Category 2
Plans Sheet No.		Land	Owners	Lessees or Tenants	Occupiers	
3	3/2r	All interests in land comprising approximately 356 square metres of highway (A38), verge and footway	Highways England Company Limited Bridge House 1 Walnut Tree Close Guildford Surrey GU1 4LZ Title: DY147212	-	Highways England Company Limited Bridge House 1 Walnut Tree Close Guildford Surrey GU1 4LZ	WC1H 9NP (Co. No. 10690039) (in respect of an underground telecommunications cable and associated apparatus) Western Power Distribution (West MidlandsEast Midlands) Plc Avonbank Feeder Road Bristol BS2 0TB (Co. No. 0360057402366923) (in respect of a high voltage electricity cable and associated apparatus)  Openreach Limited Kelvin House 123 Judd Street London United Kingdom WC1H 9NP (Co. No. 10690039) (in respect of an underground telecommunications cable and associated apparatus)
3	3/3	All interests in land comprising approximately	Unregistered / Unknown	-	Highways England Company Limited Bridge House	National Grid Gas Plc 1-3 Strand London



Land	Plot Ref	Description of		Category 1	Category 2	
Plans Sheet No.		Land	Owners	Lessees or Tenants	Occupiers	
		404 square metres of highway (A38) and verge	Highways England Company Limited Bridge House 1 Walnut Tree Close Guildford Surrey GU1 4LZ		1 Walnut Tree Close Guildford Surrey GU1 4LZ	WC2N 5EH (Co. No. 02006000) (in respect of a gas pipeline and associated apparatus)
3	3/4	Temporary possession and use of land comprising approximately 364 square metres of highway (Windmill Hill Lane), cycleway and footway	Unregistered / Unknown  Derby City Council Council House_The Council House Corporation Street Derby DE1 2FS	-	Derby City Council Council House The Council House Corporation Street Derby DE1 2FS  Sustrans 2 Cathedral Square College Green Bristol BS1 5DD (in respect of cycle way Mickleover Cycle Trail - NCN 54 and NCN 68)	National Grid Gas Plc 1-3 Strand London WC2N 5EH (Co. No. 02006000) (in respect of a gas pipeline and associated apparatus) Western Power Distribution (West Midlands East Midlands) Plc Avonbank Feeder Road Bristol BS2 0TB (Co. No. 0360057402366923) (in respect of a high voltage electricity cable and associated apparatus) Severn Trent Water Limited





Land	Plot Ref	Description of		Category 1		Category 2
Plans Sheet No.		Land	Owners	Lessees or Tenants	Occupiers	_
						2 St John's Street Coventry CV1 2LZ (Co. No. 02366686) (in respect of a water main and associated apparatus)  Openreach Limited Kelvin House 123 Judd Street London United Kingdom WC1H 9NP (Co. No. 10690039) (in respect of an underground telecommunications cable and associated apparatus)  Virgin Media Limited Media House Bartley Wood Business Park Hook Hampshire RG27 9UP (Co. No. 02591237) (in respect of an underground telecommunications cable and associated apparatus)
3	3/5a	Temporary	The East Midlands	-	The East Midlands	-



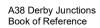


Land	Plot Ref	Description of		Category 1		Category 2
Plans Sheet No.		Land	Owners	Lessees or Tenants	Occupiers	
		possession and use of land and acquisition of rights over land comprising approximately 113 square metres of grassland (Windmill Hill Lane)  (excluding all interests of the Crown)	Reserve Forces and Cadets Association c/o The Secretary of State for Defence Ministry of Defence Whitehall London SW1A 2HB Title: DY414531		Reserve Forces and Cadets Association c/o The Secretary of State for Defence Ministry of Defence Whitehall London SW1A 2HB	
3	3/5b	Temporary possession and use of land comprising approximately 242 square metres of hardstanding (Army Reserve Centre, Windmill Hill Lane)  (excluding all interests of the	The East Midlands Reserve Forces and Cadets Association c/o The Secretary of State for Defence Ministry of Defence Whitehall London SW1A 2HB  Title: DY414531	-	The East Midlands Reserve Forces and Cadets Association c/o The Secretary of State for Defence Ministry of Defence Whitehall London SW1A 2HB	Openreach Limited Kelvin House 123 Judd Street London United Kingdom WC1H 9NP (Co. No. 10690039) (in respect of an underground telecommunications cable and associated apparatus)





Land	Plot Ref	Description of		Category 1		Category 2
Plans Sheet No.		Land	Owners	Lessees or Tenants	Occupiers	
		Crown)				
3	3/5c	All interests in land comprising approximately 6,101 square metres of amenity land (Army Reserve Centre, Windmill Hill Lane)  (excluding all interests of the Crown)	The East Midlands Reserve Forces and Cadets Association c/o The Secretary of State for Defence Ministry of Defence Whitehall London SW1A 2HB  Title: DY414531	_	The East Midlands Reserve Forces and Cadets Association c/o The Secretary of State for Defence Ministry of Defence Whitehall London SW1A 2HB	Openreach Limited Kelvin House 123 Judd Street London United Kingdom WC1H 9NP (Co. No. 10690039) (in respect of an underground telecommunications cable and associated apparatus)
3	3/5d	Temporary possession and use of land comprising approximately 5,410 square metres of amenity land (Army Reserve Centre, Windmill Lane)  (excluding all interests of the Crown)	The East Midlands Reserve Forces and Cadets Association c/o The Secretary of State for Defence Ministry of Defence Whitehall London SW1A 2HB Title: DY414531	-	The East Midlands Reserve Forces and Cadets Association c/o The Secretary of State for Defence Ministry of Defence Whitehall London SW1A 2HB	-
3	3/6	All interests in	Unregistered	-	The East Midlands	-



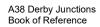


Land	Plot Ref	Description of		Category 1		Category 2
Plans Sheet No.		Land	Owners	Lessees or Tenants	Occupiers	
		land comprising approximately 174 square metres of grassland and trees (Windmill Hill Lane) (excluding all interests of the Crown)	The East Midlands Reserve Forces and Cadets Association c/o The Secretary of State for Defence Ministry of Defence Whitehall London SW1A 2HB		Reserve Forces and Cadets Association c/o The Secretary of State for Defence Ministry of Defence Whitehall London SW1A 2HB	
3	3/7	All interests in land comprising approximately 2,783 square metres of grassland and trees (south east of A38)  (excluding all interests of the Crown)	Unregistered / Unknown  The East Midlands Reserve Forces and Cadets Association c/o The Secretary of State for Defence Ministry of Defence Whitehall London SW1A 2HB	-	The East Midlands Reserve Forces and Cadets Association c/o The Secretary of State for Defence Ministry of Defence Whitehall London SW1A 2HB	Western Power Distribution (West MidlandsEast Midlands) Plc Avonbank Feeder Road Bristol BS2 0TB (Co. No. 0360057402366923) (in respect of a high voltage electricity cable and associated apparatus)  Severn Trent Water Limited Severn Trent Centre 2 St John's Street Coventry CV1 2LZ (Co. No. 02366686)





Land	Plot Ref	Description of		Category 1		Category 2
Plans Sheet No.		Land	Owners	Lessees or Tenants	Occupiers	
						(in respect of a water main and associated apparatus)  Openreach Limited Kelvin House 123 Judd Street London United Kingdom WC1H 9NP (Co. No. 10690039) (in respect of an underground telecommunications cable and associated apparatus)  Virgin Media Limited Media House Bartley Wood Business Park Hook Hampshire RG27 9UP (Co. No. 02591237) (in respect of an underground telecommunications cable and associated apparatus)
3	3/8a	Temporary possession and use of land comprising approximately	McDonald's Real Estate Limited Liability Partnership 11-59 High Road East Finchley	Lemaca Limited Aldreth Pearcroft Road Stonehouse GL10 2JY	McDonald's Restaurants Limited 11-59 High Road London N2 8AW	Severn Trent Water Limited Severn Trent Centre 2 St John's Street Coventry CV1 2LZ





Land	Plot Ref	Description of		Category 1		Category 2
Plans Sheet No.		Land	Owners	Lessees or Tenants	Occupiers	
		235 square metres of access road (A38)	London N2 8AW Title: DY220642	McDonald's Restaurants Limited 11-59 High Road London N2 8AW	Euro Garages Limited Euro House Beehive Trading Park Haslingden Road Blackburn BB1 2EE (in respect of access)	(Co. No. 02366686) (in respect of a sewer and associated apparatus)
3	3/8b	Temporary possession and use of land comprising approximately 277 square metres of access road and verge (A52)	McDonald's Real Estate Limited Liability Partnership 11-59 High Road East Finchley London N2 8AW  Title: DY220642	Lemaca Limited Aldreth Pearcroft Road Stonehouse GL10 2JY  Mcdonald's Restaurants Limited 11-59 High Road London N2 8AW	Lemaca Limited Aldreth Pearcroft Road Stonehouse GL10 2JY  Mcdonald's Restaurants Limited 11-59 High Road London N2 8AW  Euro Garages Limited Euro House Beehive Trading Park Haslingden Road	Severn Trent Water Limited Severn Trent Centre 2 St John's Street Coventry CV1 2LZ (Co. No. 02366686) (in respect of a sewer and associated apparatus)  Openreach Limited Kelvin House 123 Judd Street London United Kingdom WC1H 9NP (Co. No. 10690039) (in respect of an underground telecommunications cable and





Land	Plot Ref	Description of		Category 1		Category 2
Plans Sheet No.		Land	Owners	Lessees or Tenants	Occupiers	
					Blackburn BB1 2EE (in respect of access)	associated apparatus)
3	3/9a	Temporary possession and use of land comprising approximately 6 square metres of petrol filling station forecourt (A38)	Euro Garages Limited Euro House Beehive Trading Park Haslingden Road Blackburn BB1 2EE Title: DY103730	-	Euro Garages Limited Euro House Beehive Trading Park Haslingden Road Blackburn BB1 2EE	-
3	3/9b	Temporary possession and use of land and acquisition of rights over land comprising approximately 181 square metres of petrol filling station forecourt, access road and verge (A52)	Euro Garages Limited Euro House Beehive Trading Park Haslingden Road Blackburn BB1 2EE Title: DY103730	-	Euro Garages Limited Euro House Beehive Trading Park Haslingden Road Blackburn BB1 2EE	Severn Trent Water Limited Severn Trent Centre 2 St John's Street Coventry CV1 2LZ (Co. No. 02366686) (in respect of a foul gravity sewer and associated apparatus)  Openreach Limited Kelvin House 123 Judd Street London United Kingdom



Land	Plot Ref	Description of		Category 1		Category 2
Plans Sheet No.		Land	Owners	Lessees or Tenants	Occupiers	_
						WC1H 9NP (Co. No. 10690039) (in respect of an underground telecommunications cable and associated apparatus)
3	3/10	All interests in land comprising approximately 30 square metres of verge (A52)	Unregistered / Unknown  Derby City Council Council House-The Council House Corporation Street Derby DE1 2FS	-	Derby City Council, Council House_The Council House Corporation Street Derby DE1 2FS	Severn Trent Water Limited Severn Trent Centre 2 St John's Street Coventry CV1 2LZ (Co. No. 02366686) (in respect of a water main and associated apparatus)
3	3/11	All interests in land comprising approximately 3190 square metres of public highway (A52), footway and verge	Unregistered / Unknown  Derby City Council, Council House The Council House Corporation Street Derby DE1 2FS	-	Derby City Council, Council House-The Council House Corporation Street Derby DE1 2FS	Western Power Distribution (West Midlands East Midlands) Plc Avonbank Feeder Road Bristol BS2 0TB (Co. No. 0360057402366923) (in respect of a high voltage electricity cable and associated apparatus)  Severn Trent Water Limited Severn Trent Centre 2 St John's Street





Land	Plot Ref	Description of		Category 1		Category 2
Plans Sheet No.		Land	Owners	Lessees or Tenants	Occupiers	_
						Coventry CV1 2LZ (Co. No. 02366686) (in respect of a water main and associated apparatus)  Openreach Limited Kelvin House 123 Judd Street London United Kingdom WC1H 9NP (Co. No. 10690039) (in respect of an underground telecommunications cable and associated apparatus)  Hutchison 3G UK Limited Star House 20 Grenfell Road Maidenhead Berkshire SL6 1EH (Co. No. 03918124) (in respect of a telecommunications mast and associated apparatus)
3	3/12	All interests in land comprising	Unregistered / Unknown	-	Highways England Company Limited	Severn Trent Water Limited Severn Trent Centre



Land	Plot Ref	Description of		Category 1		Category 2
Plans Sheet No.		Land	Owners	Lessees or Tenants	Occupiers	
		approximately 236 square metres of highway (Markeaton Roundabout)	Highways England Company Limited Bridge House 1 Walnut Tree Close Guildford Surrey GU1 4LZ		Bridge House 1 Walnut Tree Close Guildford Surrey GU1 4LZ	2 St John's Street Coventry CV1 2LZ (Co. No. 02366686) (in respect of a water main and associated apparatus)  Openreach Limited Kelvin House 123 Judd Street London United Kingdom WC1H 9NP (Co. No. 10690039) (in respect of an underground telecommunications cable and associated apparatus)
3	3/13a	All interests in land comprising approximately 100 square metres of garden (259 Ashbourne Road)	David Martin Jackson 259 Ashbourne Road Derby DE22 3AJ Title: DY229348	-	David Martin Jackson 259 Ashbourne Road Derby DE22 3AJ	Western Power Distribution (West MidlandsEast Midlands) Plc Avonbank Feeder Road Bristol BS2 0TB (Co. No. 0360057402366923) (in respect of a high voltage electricity cable and associated apparatus)  Openreach Limited




Land	Plot Ref	Description of		Category 1		Category 2
Plans Sheet No.		Land	Owners	Lessees or Tenants	Occupiers	
3	3/13b	All interests in land comprising approximately 68 square metres of garden (259 Ashbourne Road)	David Martin Jackson 259 Ashbourne Road Derby DE22 3AJ Title: DY156080	-	David Martin Jackson 259 Ashbourne Road Derby DE22 3AJ	Kelvin House 123 Judd Street London United Kingdom WC1H 9NP (Co. No. 10690039) (in respect of an underground telecommunications cable and associated apparatus) Western Power Distribution (West MidlandsEast Midlands) Plc Avonbank Feeder Road Bristol BS2 0TB (Co. No. 0360057402366923) (in respect of a high voltage electricity cable and associated apparatus)  Openreach Limited Kelvin House 123 Judd Street London United Kingdom WC1H 9NP (Co. No. 10690039) (in respect of an underground telecommunications cable and



Land	Plot Ref	Description of		Category 1		Category 2
Plans Sheet No.	Land	Owners	Lessees or Tenants	Occupiers		
						associated apparatus)  Virgin Media Limited Media House Bartley Wood Business Park Hook Hampshire RG27 9UP (Co. No. 02591237) (in respect of an underground telecommunications cable and associated apparatus)



Land	Plot Ref	Description of	Category 1			Category 2
Plans Sheet No.		Land	Owners	Lessees or Tenants	Occupiers	
3	3/13c	All interests in land comprising approximately 765 square metres of garden and building (259 Ashbourne Road)	David Martin Jackson 259 Ashbourne Road Derby DE22 3AJ Title: DY37989	-	David Martin Jackson 259 Ashbourne Road Derby DE22 3AJ	-





Land	Plot Ref	Description of		Category 1		Category 2
Plans Sheet No.		Land	Owners	Lessees or Tenants	Occupiers	
3	3/14	All interests in land comprising approximately 805 square metres of garden and building (257 Ashbourne Road)	Steven Kenneth Inglis and Susan Inglis 16 Byfield Close Oakwood Derby DE21 2PS  Title: DY350911	-	Delayne Neilson 257 Ashbourne Road Derby DE22 3AJ  Jose Santos 257 Ashbourne Road Derby DE22 3AJ  Amie Hornby 257 Ashbourne Road Derby DE22 3AJ  Kate Trenchard 257 Ashbourne Road Derby DE22 3AJ  Rebecca Averne 257 Ashbourne Road Derby	
3	3/15a	All interests in land comprising approximately 84 square metres of	Shamim Eijaz Khan 255 Ashbourne Road Derby	Haven Care Group Unit 3 Barberry Court Parkway	DE22 3AJ Haven Care Group, Trading as Acorn Children's Home Group Limited	-





Land	Plot Ref	Description of		Category 1		Category 2
Plans Sheet No.		Land	Owners	Lessees or Tenants	Occupiers	
		garden (255 Ashbourne Road)	DE22 3AJ Title: DY97798	Burton-on-Trent DE14 2UE	Unit 3, Barberry Court, Parkway Burton-on-Trent DE14 2UE	
3	3/15b	All interests in land comprising approximately 51 square metres of garden (255 Ashbourne Road)	Shamim Eijaz Khan 255 Ashbourne Road Derby DE22 3AJ Title: DY97798	Haven Care Group Unit 3 Barberry Court Parkway Burton-on-Trent DE14 2UE	Haven Care Group, Trading as Acorn Children's Home Group Limited Unit 3, Barberry Court, Parkway Burton-on-Trent DE14 2UE	-
3	3/16a	All interests in land comprising approximately 100 square metres of garden (253 Ashbourne Road)	Metropolitan Housing Trust Limited The Grange 100 High Street London N14 6PW Title: DY126818	Verona Douglas, Andrew Green, Geoffrey Foster and Derek Robinson 253 Ashbourne Road Derby DE22 3AJ	Metropolitan Housing Trust Limited The Grange 100 High Street London N14 6PW  Verona Douglas, Andrew Green, Geoffrey Foster and Derek Robinson 253 Ashbourne Road Derby DE22 3AJ	-
3	3/16b	All interests in	Metropolitan	Verona Douglas,	Metropolitan Housing	-





Land	Plot Ref	Description of		Category 1		Category 2
Plans Sheet No.		Land	Owners	Lessees or Tenants	Occupiers	
		land comprising approximately 30 square metres of garden (253 Ashbourne Road)	Housing Trust Limited The Grange 100 High Street London N14 6PW Title: DY126818	Andrew Green, Geoffrey Foster and Derek Robinson 253 Ashbourne Road Derby DE22 3AJ	Trust Limited The Grange 100 High Street London N14 6PW  Verona Douglas, Andrew Green, Geoffrey Foster and Derek Robinson 253 Ashbourne Road Derby DE22 3AJ	
3	3/17	All interests in land comprising approximately 234 square metres of garden (14 Sutton Close)	Unregistered / Unknown  Sutton Turner Houses Sterne House Lodge Lane Derby Derbyshire DE1 3WD	-	Sutton Turner Houses Sterne House Lodge Lane Derby Derbyshire DE1 3WD	-
3	3/18	All interests in land comprising approximately 39 square metres of access road footway, verge	Unregistered / Unknown Sutton Turner Houses Sterne House	-	Sutton Turner Houses Sterne House Lodge Lane Derby Derbyshire	National Grid Gas Plc 1-3 Strand London WC2N 5EH (Co. No. 02006000) (in respect of a gas pipeline and






Land	Plot Ref	Description of		Category 1		Category 2
Plans Sheet No.		Land	Owners	Lessees or Tenants	Occupiers	-
		and hedgerow (A52 and Sutton Close)	Lodge Lane Derby Derbyshire DE1 3WD		DE1 3WD	associated apparatus)  Openreach Limited Kelvin House 123 Judd Street London United Kingdom WC1H 9NP (Co. No. 10690039) (in respect of an underground telecommunications cable and associated apparatus)
3	3/19	All interests in land comprising approximately 313 square metres of garden and access road (1 Sutton Close)	Unregistered / Unknown  Sutton Turner Houses Sterne House Lodge Lane Derby Derbyshire DE1 3WD	-	Sutton Turner Houses Sterne House Lodge Lane Derby Derbyshire DE1 3WD	Openreach Limited Kelvin House 123 Judd Street London United Kingdom WC1H 9NP (Co. No. 10690039) (in respect of an underground telecommunications cable and associated apparatus)
3	3/20	All interests in land comprising approximately 9 square metres of footway (A52)	Unregistered / Unknown  Derby City Council Council House-The Council House Corporation Street	-	Derby City Council Council House The Council House Corporation Street Derby DE1 2FS	National Grid Gas Plc 1-3 Strand London WC2N 5EH (Co. No. 02006000) (in respect of an underground gas pipeline and associated



Land	Plot Ref	Description of		Category 1		Category 2
Plans Sheet No.		Land	Owners	Lessees or Tenants	Occupiers	
2	2/04	All intercents in	Derby DE1 2FS		Deales Oits Coursell	apparatus)  Openreach Limited Kelvin House 123 Judd Street London United Kingdom WC1H 9NP (Co. No. 10690039) (in respect of an underground telecommunications cable and associated apparatus)
3	3/21	All interests in land comprising approximately 2,573 square metres of highway (Markeaton Roundabout and A52)	Unregistered / Unknown  Derby City Council Council House-The Council House Corporation Street Derby DE1 2FS  Highways England Company Limited Bridge House 1 Walnut Tree Close Guildford Surrey		Derby City Council Council House-The Council House Corporation Street Derby DE1 2FS  Highways England Company Limited Bridge House 1 Walnut Tree Close Guildford Surrey GU1 4LZ.	National Grid Gas Plc 1-3 Strand London WC2N 5EH (Co. No. 02006000) (in respect of a gas pipeline and associated apparatus) Western Power Distribution (West Midlands East Midlands) Plc Avonbank Feeder Road Bristol BS2 0TB (Co. No. 0360057402366923) (in respect of a high voltage electricity cable and associated



Land	Plot Ref	Description of	Category 1			Category 2
Plans Sheet No.		Land	Owners	Lessees or Tenants	Occupiers	
			GU1 4LZ			apparatus)
						Severn Trent Water Limited Severn Trent Centre 2 St John's Street Coventry CV1 2LZ (Co. No. 02366686) (in respect of a water main, sewer and associated apparatus)  Openreach Limited Kelvin House 123 Judd Street London United Kingdom WC1H 9NP (Co. No. 10690039) (in respect of an underground telecommunications cable and associated apparatus)  Virgin Media Limited Media House
						Bartley Wood Business Park Hook Hampshire RG27 9UP





Land	Plot Ref	Description of		Category 1		Category 2
Plans Sheet No.		Land	Owners	Lessees or Tenants	Occupiers	
						(in respect of an underground telecommunications cable and associated apparatus)
3	3/22a	All interests in land comprising approximately 379 square metres of land and trees (A52)	RSDD 2016 Property Trust 180 Ashbourne Road Derby DE22 3BH Title: DY289543	Royal School for the Deaf Derby Ashbourne Road Derby DE22 3BH	Royal School for the Deaf Derby Ashbourne Road Derby DE22 3BH	-
3	3/22b	Temporary possession and use of land and acquisition of rights over land comprising approximately 469 square metres of car park and garden amenity land (Royal School for the Deaf Derby)	RSDD 2016 Property Trust 180 Ashbourne Road Derby DE22 3BH Title: DY289543	Royal School for the Deaf Derby Ashbourne Road Derby DE22 3BH	Royal School for the Deaf Derby Ashbourne Road Derby DE22 3BH	-
3	3/22c	All interests in land comprising approximately 93 square metres of amenity land to	RSDD 2016 Property Trust 180 Ashbourne Road Derby	Royal School for the Deaf Derby Ashbourne Road Derby DE22 3BH	Royal School for the Deaf Derby Ashbourne Road Derby DE22 3BH	-





Land	Plot Ref	Description of		Category 1		Category 2
Plans Sheet No.		Land	Owners	Lessees or Tenants	Occupiers	
		the rear of 8 Queensway	DE22 3BH Title: DY289543			
3	3/23	All interests in land comprising approximately 1,022 square metres of garden and buildings (2 Queensway)	John Reginald Dutton and Lynne Barrie Dutton 2 Queensway Derby DE22 3BE Title: DY119709	-	John Reginald Dutton and Lynne Barrie Dutton 2 Queensway Derby DE22 3BE	-
3	3/24	All interests in land comprising approximately 679 square metres of garden and buildings (4 Queensway)	Brian William Mawson and Sarah Margaret Mawson 4 Queensway Derby DE22 3BE Title: DY68639	-	Brian William Mawson and Sarah Margaret Mawson 4 Queensway Derby DE22 3BE	-
3	3/25	All interests in land comprising approximately 507 square metres of garden and buildings (6 Queensway)	Unregistered / Unknown The Estate of Terence Storey 6 Queensway Derby DE22 3BE	-	The Estate of Terence Storey 6 Queensway Derby DE22 3BE	-
3	3/26	All interests in land comprising	James Conway Lewis and Annabel	-	-	The Mortgage Works (UL) Plc Nationwide House



Land	Plot Ref	Description of		Category 1		Category 2
Plans Sheet No.		Land	Owners	Lessees or Tenants	Occupiers	
		approximately 498 square metres of garden and building (8 Queensway)	Louisa Lewis Hill Top Cottage Parkhead Matlock DE4 5GY Title: DY481335			Pipers Way Swindon SN38 1NW (in respect of a charge relating to bank lending dated 3 April 2018 registered under title DY481335)
3	3/27	All interests in land comprising approximately 944 square metres of garden and buildings (10 Queensway)	Mansoor Ahmed Bhatti and Fehimida Mansoor Bhatti 10 Queensway Derby DE22 3BE Title: DY11540	-	Mansoor Ahmed Bhatti and Fehimida Mansoor Bhatti 10 Queensway Derby DE22 3BE	-



Land	Plot Ref	Description of		Category 1	Category 2		
Plans Sheet No.	et		Owners	Lessees or Tenants	Occupiers		



4	4/1a	All interests in land comprising approximately 20,275 square metres of highway (A38, southbound sliproad to Keddleston Road), footway, cycleway, parkland, verge, and trees	Derby City Council Council House-The Council House Corporation Street Derby DE1 2FS Title: DY431115		Derby City Council Council House-The Council House Corporation Street Derby DE1 2FS	National Grid Gas Plc 1-3 Strand London WC2N 5EH (Co. No. 02006000) (in respect of a gas pipeline and associated apparatus)  Western Power Distribution (West MidlandsEast Midlands) Plc Avonbank Feeder Road Bristol BS2 0TB (Co. No. 0360057402366923) (in respect of a high voltage electricity cable and associated apparatus)  Severn Trent Water Limited Severn Trent Centre 2 St John's Street Coventry CV1 2LZ (Co. No. 02366686) (in respect of a water main, sewer and associated apparatus)  Openreach Limited Kelvin House 123 Judd Street London United Kingdom WC1H 9NP
---	------	---	---	--	---	---



Land	Plot Ref	Description of		Category 1		Category 2
Plans Sheet No.	eet	Owners	Lessees or Tenants	Occupiers		
						(Co. No. 10690039) (in respect of an underground telecommunications cable and associated apparatus)
						Virgin Media Limited Media House Bartley Wood Business Park Hook Hampshire RG27 9UP
						(Co. No. 02591237) (in respect of an underground telecommunications cable and associated apparatus)



Land	Plot Ref	Description of		Category 1		Category 2
Plans Sheet No.		Land	Owners	Lessees or Tenants	Occupiers	
4	4/1b	Temporary possession and use of land and acquisition of rights over land comprising approximately 3,693 square metres of parkland, verge, trees and footway (A38 Queensway)	Derby City Council Council House_The Council House Corporation Street Derby DE1 2FS Title: DY430794		Derby City Council Council House The Council House Corporation Street Derby DE1 2FS  Highways England Company Limited Bridge House 1 Walnut Tree Close Guildford Surrey GU1 4LZ	Western Power Distribution (West MidlandsEast Midlands) Plc Avonbank Feeder Road Bristol BS2 0TB (Co. No. 0360057402366923) (in respect of a high voltage electricity cable and associated apparatus)  Severn Trent Water Limited Severn Trent Centre 2 St John's Street Coventry CV1 2LZ (Co. No. 02366686) (in respect of a sewer, water main and associated apparatus)
4	4/1c	Temporary possession and use of land comprising approximately 4,110 square metres of parkland and trees (Markeaton Park)	Derby City Council Council House-The Council House Corporation Street Derby DE1 2FS Title: DY430794	-	Derby City Council Council House The Council House Corporation Street Derby DE1 2FS	Western Power Distribution (West MidlandsEast Midlands) Plc Avonbank Feeder Road Bristol BS2 0TB (Co. No. 0360057402366923) (in respect of a high voltage electricity cable and associated apparatus)





Land	Plot Ref	Description of		Category 1		Category 2
Plans Sheet No.		Land	Owners	Lessees or Tenants	Occupiers	
4	4/1d	Temporary possession and use of land and acquisition of rights over land comprising approximately 1,915 square metres of parkland and trees (A38)	Derby City Council Council House The Council House Corporation Street Derby DE1 2FS Title: DY430794	_	Derby City Council Council House The Council House Corporation Street Derby DE1 2FS	Sevem Trent Water Limited Sevem Trent Centre 2 St John's Street Coventry CV1 2LZ (Co. No. 02366686) (in respect of a sewer and associated apparatus) Sevem Trent Water Limited Sevem Trent Centre 2 St John's Street Coventry CV1 2LZ (Co. No. 02366686) (in respect of a sewer and associated apparatus)
4	4/1e	All interests in land comprising approximately 376 square metres of parkland, footway and trees (Markeaton Park)	Derby City Council Council House The Council House Corporation Street Derby DE1 2FS  Title: DY431115	-	Derby City Council Council House The Council House Corporation Street Derby DE1 2FS	Severn Trent Water Limited Severn Trent Centre 2 St John's Street Coventry CV1 2LZ (Co. No. 02366686) (in respect of a sewer and associated apparatus)
4	4/1f	Temporary	Derby City Council	-	Derby City Council	National Grid Gas Plc



Land	Plot Ref	Description of		Category 1		Category 2
Plans Sheet No.		Land	Owners	Lessees or Tenants	Occupiers	
		possession and use of land comprising approximately 6,220 square metres of grassland, trees, cycleway and footway (Markeaton Lodge)	Council House Corporation Street Derby DE1 2FS Title: DY431115		Council House The Council House Corporation Street Derby DE1 2FS	1-3 Strand London WC2N 5EH (Co. No. 02006000) (in respect of a gas pipeline and associated apparatus)  Severn Trent Water Limited Severn Trent Centre 2 St John's Street Coventry CV1 2LZ (Co. No. 02366686) (in respect of a culverted watercourse, sewer and associated apparatus)  Openreach Limited Kelvin House 123 Judd Street London United Kingdom WC1H 9NP (Co. No. 10690039) (in respect of an underground telecommunications cable and
4	4/1g	All interests in	Derby City Council	-	Derby City Council	associated apparatus)





Land	Plot Ref	Description of		Category 1		Category 2
Plans Sheet No.		Land	Owners	Lessees or Tenants	Occupiers	
		land comprising approximately 322 square metres of parkland (Markeaton Park)	Council House The Council House Corporation Street Derby DE1 2FS Title: DY430794		Council House The Council House Corporation Street Derby DE1 2FS	
4	4/1h	Temporary possession and use of land comprising approximately 11,037 square metres of parkland, trees, brook and lake (Markeaton Park)	Derby City Council Council House The Council House Corporation Street Derby DE1 2FS Title: DY430794	-	Derby City Council Council House The Council House Corporation Street Derby DE1 2FS	-
4	4/1i	All interests in land comprising approximately 26 square metres of footway and verge (A38)	Derby City Council Council House The Council House Corporation Street Derby DE1 2FS  Title: DY431115	-	Highways England Company Limited Bridge House 1 Walnut Tree Close Guildford Surrey GU1 4LZ	Severn Trent Water Limited Severn Trent Centre 2 St John's Street Coventry CV1 2LZ (Co. No. 02366686) (in respect of a water main and associated apparatus)  Openreach Limited Kelvin House 123 Judd Street



Land	Plot Ref	Description of		Category 1		Category 2
Plans Sheet No.		Land	Owners	Lessees or Tenants	Occupiers	
4	4/2a	All interests in land comprising approximately 9,929 square metres of highway (A38 and northbound slip- road to Keddleston Road) and verge	Highways England Company Limited Bridge House 1 Walnut Tree Close Guildford Surrey GU1 4LZ Title: DY147212		Highways England Company Limited Bridge House 1 Walnut Tree Close Guildford Surrey GU1 4LZ	London United Kingdom WC1H 9NP (Co. No. 10690039) (in respect of an underground telecommunications cable and associated apparatus) National Grid Gas Plc 1-3 Strand London WC2N 5EH (Co. No. 02006000) (in respect of a gas pipeline and associated apparatus)  Western Power Distribution (West Midlands East Midlands) Plc Avonbank Feeder Road Bristol BS2 0TB (Co. No. 0360057402366923) (in respect of a high voltage electricity cable and associated apparatus)  Severn Trent Water Limited Severn Trent Centre 2 St John's Street





Land	Plot Ref	Description of		Category 1		Category 2
Plans Sheet No.		Land	Owners	Lessees or Tenants	Occupiers	_
						Coventry CV1 2LZ (Co. No. 02366686) (in respect of a sewer, water main and associated apparatus)
4	4/2b	All interests in land comprising approximately 553 square metres of garden and buildings (20 Queensway)	Highways England Company Limited Bridge House 1 Walnut Tree Close Guildford Surrey GU1 4LZ	Steve Cormack and Kerry Kneale 20 Queensway Derby DE22 3BE	Steve Cormack and Kerry Kneale 20 Queensway Derby DE22 3BE	-
4	4/2c	All interests in land comprising approximately 591 square metres of garden and buildings (22 Queensway)	Highways England Company Limited Bridge House 1 Walnut Tree Close Guildford Surrey GU1 4LZ Title: DY15839			Western Power Distribution (West Midlands East Midlands) Plc Avonbank Feeder Road Bristol BS2 0TB (Co. No. 0360057402366923) (in respect of a high voltage electricity cable and associated apparatus)
4	4/2d	All interests in land comprising approximately 606 square	Highways England Company Limited Bridge House 1 Walnut Tree	Veronica Wood 24 Queensway Derby DE22 3BE	Veronica Wood 24 Queensway Derby DE22 3BE	-





Land	Plot Ref	Description of		Category 1		Category 2
Plans Sheet No.		Land	Owners	Lessees or Tenants	Occupiers	
		metres of garden and buildings (24 Queensway)	Close Guildford Surrey GU1 4LZ Title: DY300475			
4	4/2e	All interests in land comprising approximately 8 square metres of column supporting pedestrian bridge (A38)	Highways England Company Limited Bridge House 1 Walnut Tree Close Guildford Surrey GU1 4LZ Title: DY147212	-	Highways England Company Limited Bridge House 1 Walnut Tree Close Guildford Surrey GU1 4LZ	-
4	4/2f	All interests in land comprising approximately 8 square metres of column supporting pedestrian bridge (A38)	Highways England Company Limited Bridge House 1 Walnut Tree Close Guildford Surrey GU1 4LZ Title: DY147212	-	Highways England Company Limited Bridge House 1 Walnut Tree Close Guildford Surrey GU1 4LZ	-
4	4/2g	All interests in land comprising approximately 8	Highways England Company Limited Bridge House	-	Highways England Company Limited Bridge House	-





Land	Plot Ref	Description of		Category 1		Category 2
Plans Sheet No.		Land	Owners	Lessees or Tenants	Occupiers	
		square metres of column supporting pedestrian bridge (A38)	1 Walnut Tree Close Guildford Surrey GU1 4LZ		1 Walnut Tree Close Guildford Surrey GU1 4LZ	
4	4/2h	All interests in land comprising approximately 80 square metres of ramp to pedestrian bridge (A38)	Highways England Company Limited Bridge House 1 Walnut Tree Close Guildford Surrey GU1 4LZ Title: DY147212	-	Highways England Company Limited Bridge House 1 Walnut Tree Close Guildford Surrey GU1 4LZ	Severn Trent Water Limited Severn Trent Centre 2 St John's Street Coventry CV1 2LZ (Co. No. 02366686) (in respect of a sewer and associated apparatus)
4	4/2i	All interests in land comprising approximately 7 square metres of column supporting pedestrian bridge (A38)	Highways England Company Limited Bridge House 1 Walnut Tree Close Guildford Surrey GU1 4LZ Title: DY147212	-	Highways England Company Limited Bridge House 1 Walnut Tree Close Guildford Surrey GU1 4LZ	-
4	4/2j	All interests in land comprising	Highways England Company Limited	-	Highways England Company Limited	-





Land	Plot Ref	Description of		Category 1		Category 2
Plans Sheet No.		Land	Owners	Lessees or Tenants	Occupiers	
		approximately 8 square metres of column supporting pedestrian bridge (A38)	Bridge House 1 Walnut Tree Close Guildford Surrey GU1 4LZ Title: DY147212		Bridge House 1 Walnut Tree Close Guildford Surrey GU1 4LZ	
4	4/2k	All interests in land comprising approximately 111 square metres of pedestrian bridge and ramp (A38)	Highways England Company Limited Bridge House 1 Walnut Tree Close Guildford Surrey GU1 4LZ Title: DY147212	-	Highways England Company Limited Bridge House 1 Walnut Tree Close Guildford Surrey GU1 4LZ	National Grid Gas Plc 1-3 Strand London WC2N 5EH (Co. No. 02006000) (in respect of a gas pipeline and associated apparatus) Severn Trent Water Limited Severn Trent Centre 2 St John's Street Coventry CV1 2LZ (Co. No. 02366686) (in respect of a water main and associated apparatus)  Openreach Limited Kelvin House 123 Judd Street London






Land	Plot Ref	Description of		Category 2		
Plans Sheet No.		Land	Owners	Lessees or Tenants	Occupiers	
						United Kingdom WC1H 9NP (Co. No. 10690039) (in respect of an underground telecommunications cable and associated apparatus)
4	4/21	All interests in land comprising approximately 8 square metres of column supporting pedestrian bridge (A38)	Highways England Company Limited Bridge House 1 Walnut Tree Close Guildford Surrey GU1 4LZ Title: DY147212	-	Highways England Company Limited Bridge House 1 Walnut Tree Close Guildford Surrey GU1 4LZ	-
4	4/2m	All interests in land comprising approximately 8 square metres of column supporting pedestrian bridge (A38)	Highways England Company Limited Bridge House 1 Walnut Tree Close Guildford Surrey GU1 4LZ Title: DY147212	-	Highways England Company Limited Bridge House 1 Walnut Tree Close Guildford Surrey GU1 4LZ	-
4	4/2n	All interests in land comprising approximately 8	Highways England Company Limited Bridge House	-	Highways England Company Limited Bridge House	-





Land	Plot Ref	Description of		Category 1		Category 2
Plans Sheet No.		Land	Owners	Lessees or Tenants	Occupiers	
		square metres of column supporting pedestrian bridge (A38)	1 Walnut Tree Close Guildford Surrey GU1 4LZ		1 Walnut Tree Close Guildford Surrey GU1 4LZ	
4	4/20	All interests in land comprising approximately 8 square metres of column supporting pedestrian bridge (A38)	Highways England Company Limited Bridge House 1 Walnut Tree Close Guildford Surrey GU1 4LZ Title: DY147212	-	Highways England Company Limited Bridge House 1 Walnut Tree Close Guildford Surrey GU1 4LZ	-
4	4/2p	All interests in land comprising approximately 8 square metres of column supporting pedestrian bridge (A38)	Highways England Company Limited Bridge House 1 Walnut Tree Close Guildford Surrey GU1 4LZ Title: DY147212	-	Highways England Company Limited Bridge House 1 Walnut Tree Close Guildford Surrey GU1 4LZ	-
4	4/2q	All interests in land comprising	Highways England Company Limited	-	Highways England Company Limited	Severn Trent Water Limited Severn Trent Centre





Land	Plot Ref	Description of		Category 1		Category 2
Plans Sheet No.		Land	Owners	Lessees or Tenants	Occupiers	
	4/0	approximately 1,450 square metres of highway (southbound slip- road of the A38 and Kedleston Road), cycleway and footway	Bridge House 1 Walnut Tree Close Guildford Surrey GU1 4LZ Title: DY147212		Bridge House 1 Walnut Tree Close Guildford Surrey GU1 4LZ  Derby City Council Council House-The Council House Corporation Street Derby DE1 2FS	2 St John's Street Coventry CV1 2LZ (Co. No. 02366686) (in respect of an abandoned sewer and associated apparatus)
4	4/3	All interests in land comprising approximately 1,071 square metres of garden and buildings (12 Queensway)	David James Gartside and Marion Anne Gartside 12 Queensway Derby DE22 3BE  Title: DY218154		David James Gartside and Marion Anne Gartside 12 Queensway Derby DE22 3BE	-
4	4/4	All interests in land comprising approximately 420 square metres of garden and buildings (14 Queensway)	Peter Toolan and Kerry Anne Toolan, 14 Queensway Derby DE22 3BE Title: DY133944	-	Peter Toolan and Kerry Anne Toolan, 14 Queensway Derby DE22 3BE	-
4	4/5	All interests in	Gail Roberts	-	Gail Roberts	-





Land	Plot Ref	Description of		Category 1		Category 2
Plans Sheet No.		Land	Owners	Lessees or Tenants	Occupiers	
		land comprising approximately 515 square metres of garden and buildings (16 Queensway)	16 Queensway Derby DE22 3BE Title: DY109050		16 Queensway Derby DE22 3BE	
4	4/6	All interests in land comprising approximately 634 square metres of garden and buildings (18 Queensway)	Shamim Eijaz Khan 18 Queensway Derby DE22 3BE Title: DY501571		Shamim Eijaz Khan 18 Queensway Derby DE22 3BE	-
4	4/7a	All interests in land comprising approximately 524 square metres of access and school grounds between Queensway and the Royal School for the Deaf Derby	RSDD 2016 Property Trust 180 Ashbourne Road Derby DE22 3BH Title: DY289543	Royal School for the Deaf Derby Ashbourne Road Derby DE22 3BH	Royal School for the Deaf Derby Ashbourne Road Derby DE22 3BH	Derby City Council Council House Corporation Street Derby DE1 2FS. (in respect of a conveyance of land with restrictive covenants relating to use of the land dated 7 February 1936 registered under title DY289543)  National Grid Gas Plc 1-3 Strand London WC2N 5EH (Co. No. 02006000)





Land	Plot Ref	Description of		Category 1		Category 2
Plans Sheet No.		Land	Owners	Lessees or Tenants	Occupiers	
						(in respect of a gas pipeline and associated apparatus)  Severn Trent Water Limited Severn Trent Centre 2 St John's Street Coventry CV1 2LZ (Co. No. 02366686) (in respect of a water main and associated apparatus)
4	4/7b	Temporary possession and use of land and acquisition of rights over land comprising approximately 1,086 square metres of school grounds (Royal School for the Deaf Derby)	RSDD 2016 Property Trust 180 Ashbourne Road Derby DE22 3BH Title: DY289543	-	RSDD 2016 Property Trust 180 Ashbourne Road Derby DE22 3BH	Openreach Limited Kelvin House 123 Judd Street London United Kingdom WC1H 9NP (Co. No. 10690039) (in respect of an underground telecommunications cable and associated apparatus)
4	4/7c	All interests in land comprising approximately 388 square metres of sensory	RSDD 2016 Property Trust Property Trust 180 Ashbourne Road	Royal School for the Deaf Derby Ashbourne Road Derby DE22 3BH	Royal School for the Deaf Derby Ashbourne Road Derby DE22 3BH	-





Land	Plot Ref	Description of		Category 1		Category 2
Plans Sheet No.		Land	Owners	Lessees or Tenants	Occupiers	
		garden and school grounds to the south east of 26 Queensway	Derby DE22 3BH Title: DY82781			
4	4/7d	Temporary possession and use of land comprising approximately 1,129 square metres of parkland and pond (Markeaton Lodge)	RSDD 2016 Property Trust 180 Ashbourne Road Derby DE22 3BH Title: DY23855	-	University of Derby Kedleston Road Derby DE22 1ZS	-
4	4/8	All interests in land comprising approximately 537 square metres of garden and buildings (26 Queensway)	James Conway Lewis and Annabel Louisa Lewis 26 Queensway Derby DE22 3BE Title: DY482371	-	James Conway Lewis and Annabel Louisa Lewis 26 Queensway Derby DE22 3BE	-
4	4/9	All interests in land comprising approximately 397 square metres of vacant building plot the east of 26	Highways England Company Limited Bridge House 1 Walnut Tree Close Guildford Surrey	-	Unoccupied	-






Land	Plot Ref	Description of		Category 1		Category 2
Plans Sheet No.		Land	Owners	Lessees or Tenants	Occupiers	
		Queensway	GU1 4LZ			
			Title: DY514621			
4	4/10	All interests in land comprising approximately 466 square metres of garden and buildings (30 Queensway)	Abiola Kelvin Ogunjimi and Lucie Juliet Claire Dutton 30 Queensway Derby DE22 3BE Title: DY470315	-	Abiola Kelvin Ogunjimi 30 Queensway Derby DE22 3BE	-
4	4/11	All interests in land comprising approximately 172 square metres of school grounds to the south-east of 30 Queensway	The Official Custodian For Charities on behalf of The Royal School For The Deaf Derby Trust Royal School for the Deaf Ashbourne Road Derby DE22 3BH Title: DY217587	-	The Official Custodian For Charities on behalf of The Royal School For The Deaf Derby Trust Royal School for the Deaf Ashbourne Road Derby DE22 3BH	-
4	4/12	All interests in land comprising approximately 1,067 square metres of garden	Al Rayan Bank Plc 24a Calthorpe Road Edgbaston Birmingham	Harriffudin Bin Juli and Eleena Masnee Binti Abdul Samad 32 Queensway Derby	Harriffudin Bin Juli and Eleena Masnee Binti Abdul Samad 32 Queensway Derby	-






Land	Plot Ref	Description of		Category 1		Category 2
Plans Sheet No.		Land	Owners	Lessees or Tenants	Occupiers	
		and buildings (32 Queensway)	B15 1RP Title: DY4906	DE22 3BE	DE22 3BE	
4	4/13a	All interests in land comprising approximately 1,264 square metres of grassland and trees (Markeaton Lodge)	University of Derby Kedleston Road Derby DE22 1ZS Title: DY490176	-	University of Derby Kedleston Road Derby DE22 1ZS	Charity Commission PO Box 211 Bootle L20 7YX (in respect of rights granted by a deed of grant dated 13 May 2008 registered under title DY490176)
4	4/13b	Temporary possession and use of land comprising approximately 704 square metres of land and trees (Markeaton Lodge)	The University of Derby Kedleston Road Allestree Derby DE22 3GB Title: DY490176	-	The University of Derby Kedleston Road Allestree Derby DE22 3GB	Charity Commission PO Box 211 Bootte L20 7YX (in respect of rights granted by a deed of grant dated 13 May 2008 registered under title DY490176)
4	4/14	All interests in land comprising approximately 1,360 square metres of land, footway and ramp to pedestrian	Unregistered / Unknown  Derby City Council Council House The Council House Corporation Street	-	Derby City Council Council House The Council House Corporation Street Derby DE1 2FS	Sevem Trent Water Limited Sevem Trent Centre 2 St John's Street Coventry CV1 2LZ (Co. No. 02366686) (in respect of a sewer, water main





Land	Plot Ref	Description of		Category 1	Category 2	
Plans Sheet No.		Land	Owners	Lessees or Tenants	Occupiers	
		bridge (A38)	Derby DE1 2FS  Highways England Company Limited Bridge House 1 Walnut Tree Close Guildford Surrey GU1 4LZ		Highways England Company Limited Bridge House 1 Walnut Tree Close Guildford Surrey GU1 4LZ	and associated apparatus)
4	4/15	All interests in land comprising approximately 598 square metres of land, footway and ramp to pedestrian bridge (A38)	Unregistered / Known  Derby City Council Council House-The Council House Corporation Street Derby DE1 2FS	-	Derby City Council Council House The Council House Corporation Street Derby DE1 2FS	National Grid Gas Plc 1-3 Strand London WC2N 5EH (Co. No. 02006000) (in respect of a gas pipeline and associated apparatus)  Severn Trent Water Limited Severn Trent Centre 2 St John's Street Coventry CV1 2LZ (Co. No. 02366686) (in respect of a water main and associated apparatus)





Land	Plot Ref	Description of		Category 1		Category 2
Plans Sheet No.		Land	Owners	Lessees or Tenants	Occupiers	
4	4/16	All interests in land comprising approximately 369 square metres of open amenity land and footway (A38)	Peter Spencer Dawes, Keith Sutton, Patrick Burnett-Harris, Martin Doughty, David Wilcox, Roland Hosker c/o The University of Derby Kedleston Road Allestree Derby DE22 3GB	-	The University of Derby Kedleston Road Allestree Derby DE22 3GB	Kelvin House 123 Judd Street London United Kingdom WC1H 9NP (Co. No. 10690039) (in respect of an underground telecommunications cable and associated apparatus)
			Title: DY249745			
5	5/1	Temporary possession and use of land	Derby City Council Council House-The Council House	-	Derby City Council Council House-The Council House	Severn Trent Water Limited Severn Trent Centre 2 St John's Street





Land	Plot Ref	Description of		Category 1		Category 2
Plans Sheet No.		Land	Owners	Lessees or Tenants	Occupiers	
		comprising approximately 85,363 square metres of lake and parkland (Markeaton Park)	Corporation Street Derby DE1 2FS Title: DY430794		Corporation Street Derby DE1 2FS	Coventry CV1 2LZ (Co. No. 02366686) (in respect of an abandoned sewer and associated apparatus)
5	5/2	Temporary possession and use of land comprising approximately 506 square metres of parkland (Markeaton Park)	Unregistered / Unknown  Derby City Council Council House_The Council House Corporation Street Derby DE1 2FS	-	Derby City Council Council House The Council House Corporation Street Derby DE1 2FS	Sevem Trent Water Limited Sevem Trent Centre 2 St John's Street Coventry CV1 2LZ (Co. No. 02366686) (in respect of an abandoned sewer and associated apparatus)
5	5/3a	All interests in land comprising approximately 4,236 square metres of open parkland, highway (A38) and verge	Highways England Company Limited Bridge House 1 Walnut Tree Close Guildford Surrey GU1 4LZ Title: DY147212	_	Highways England Company Limited Bridge House 1 Walnut Tree Close Guildford Surrey GU1 4LZ  Derby City Council Council House Corporation Street	Western Power Distribution (West Midlands East Midlands) Plc Avonbank Feeder Road Bristol BS2 0TB (Co. No. 0360057402366923) (in respect of a high voltage electricity cable and associated apparatus)  Severn Trent Water Limited





Land	Plot Ref	Description of		Category 1		Category 2
Plans Sheet No.		Land	Owners	Lessees or Tenants	Occupiers	
					Derby DE1 2FS	Severn Trent Centre 2 St John's Street Coventry CV1 2LZ (Co. No. 02366686) (in respect of a sewer, water main and associated apparatus)
5	5/3b	All interests in land comprising approximately 2,393 square metres highway (southbound carriageway of the A38) and verge	Highways England Company Limited Bridge House 1 Walnut Tree Close Guildford Surrey GU1 4LZ Title: DY267440	-	Highways England Company Limited Bridge House 1 Walnut Tree Close Guildford Surrey GU1 4LZ	-
5	5/3c	All interests in land comprising approximately 43 square metres of highway (southbound carriageway of the A38) and verge	Highways England Company Limited Bridge House 1 Walnut Tree Close Guildford Surrey GU1 4LZ Title: DY157591	-	Highways England Company Limited Bridge House 1 Walnut Tree Close Guildford Surrey GU1 4LZ	-
5	5/4	All interests in land comprising	Unregistered / Unknown	-	Highways England Company Limited	-





Land	Plot Ref	Description of		Category 1		Category 2
Plans Sheet No.		Land	Owners	Lessees or Tenants	Occupiers	
		approximately 14 square metres highway (southbound carriageway of the A38), and verge	Highways England Company Limited Bridge House 1 Walnut Tree Close Guildford Surrey GU1 4LZ		Bridge House 1 Walnut Tree Close Guildford Surrey GU1 4LZ	
6	6/1	All interests in land comprising approximately 1,569 square metres of highway (northbound carriageway of the A38) and verge	Highways England Company Limited Bridge House 1 Walnut Tree Close Guildford Surrey GU1 4LZ Title: DY17863	-	Highways England Company Limited Bridge House 1 Walnut Tree Close Guildford Surrey GU1 4LZ	-
6	6/2	Temporary possession and use of land and acquisition of rights over land comprising approximately 46,221 square metres of	Anthony John Lomas Holm Nook Farm North Avenue Darley Abbey Derby DE22 1EZ Title: DY195177	-	Anthony John Lomas Holm Nook Farm North Avenue Darley Abbey Derby DE22 1EZ	Severn Trent Water Limited Severn Trent Centre 2 St John's Street Coventry CV1 2LZ (Co. No. 02366686) (in respect of an abandoned sewer and associated apparatus)



Land	Plot Ref	Description of		Category 1		Category 2
Plans Sheet No.		Land	Owners	Lessees or Tenants	Occupiers	
		agricultural land (Holm Nook Farm)				Severn Trent Water Limited Severn Trent Centre 2 St John's Street Coventry CV1 2LZ (Co. No. 02366686) (in respect of a water main and associated apparatus)
7	7/1a	Temporary possession and use of land comprising approximately 487 square metres of highway (junction of A6 Duffield Road and Ford Lane), footway and verge	Derby City Council Council House-The Council House Corporation Street Derby DE1 2FS Title: DY437565	-	Derby City Council Council House-The Council House Corporation Street Derby DE1 2FS	National Grid Gas Plc 1-3 Strand London WC2N 5EH (Co. No. 02006000) (in respect of a gas pipeline and associated apparatus)  Western Power Distribution (West Midlands East Midlands) Plc Avonbank Feeder Road Bristol BS2 0TB (Co. No. 0360057402366923) (in respect of a high voltage electricity cable and associated apparatus)





Land	Plot Ref	Description of		Category 1	Category 2	
Plans Sheet No.		Land	Owners	Lessees or Tenants	Occupiers	
						Severn Trent Water Limited Severn Trent Centre 2 St John's Street Coventry CV1 2LZ (Co. No. 02366686) (in respect of a water main, sewe and associated apparatus)  Openreach Limited Kelvin House 123 Judd Street London United Kingdom WC1H 9NP (Co. No. 10690039) (in respect of an underground telecommunications cable and associated apparatus)  Virgin Media Limited Media House Bartley Wood Business Park Hook Hampshire RG27 9UP (Co. No. 02591237) (in respect of an underground telecommunications cable and



Land				Category 1	Category 2	
Plans Sheet No.		Land	Owners	Lessees or Tenants	Occupiers	
						associated apparatus)



7	7/1b	Temporary possession and use of land comprising approximately 448 square metres of highway (junction of A6 Duffield Road and Ford Lane), footway and verge	Derby City Council Council House_The Council House Corporation Street Derby DE1 2FS Title: DY437699	Derby City Council Council House The Council House Corporation Street Derby DE1 2FS	National Grid Gas Plc 1-3 Strand London WC2N 5EH (Co. No. 02006000) (in respect of a gas pipeline and associated apparatus) Western Power Distribution (West MidlandsEast Midlands) Plc Avonbank Feeder Road Bristol BS2 0TB (Co. No. 0360057402366923) (in respect of a high voltage electricity cable and associated apparatus)  Severn Trent Water Limited Severn Trent Centre 2 St John's Street Coventry CV1 2LZ
					2 St John's Street Coventry
					Openreach Limited Kelvin House 123 Judd Street London United Kingdom WC1H 9NP



Land	Plot Ref	Description of		Category 1		Category 2
Plans Sheet No.		Land	Owners	Lessees or Tenants	Occupiers	_
7	7/1c	Temporary possession and use of land comprising approximately 171 square metres of highway (junction of A6 Duffield Road and Ford Lane) and verge	Derby City Council Council House-The Council House Corporation Street Derby DE1 2FS Title: DY437565	-	Derby City Council Council House-The Council House Corporation Street Derby DE1 2FS	(Co. No. 10690039) (in respect of an underground telecommunications cable and associated apparatus)  Virgin Media Limited Media House Bartley Wood Business Park Hook Hampshire RG27 9UP (Co. No. 02591237) (in respect of an underground telecommunications cable and associated apparatus)  National Grid Gas Plc 1-3 Strand London WC2N 5EH (Co. No. 02006000) (in respect of a gas pipeline and associated apparatus)  Western Power Distribution (West Midlands East Midlands) Plc Avonbank Feeder Road Bristol BS2 0TB



Land	Plot Ref	Description of		Category 1		Category 2
Plans Sheet No.		Land	Owners	Lessees or Tenants	Occupiers	
No.						(Co. No. 0360057402366923) (in respect of a high voltage electricity cable and associated apparatus)  Severn Trent Water Limited Severn Trent Centre 2 St John's Street Coventry CV1 2LZ (Co. No. 02366686) (in respect of a water main, sewer and associated apparatus)  Openreach Limited Kelvin House 123 Judd Street London United Kingdom WC1H 9NP (Co. No. 10690039) (in respect of an underground telecommunications cable and associated apparatus)  Virgin Media Limited Media House
						Bartley Wood Business Park Hook



Land	Plot Ref	Description of		Category 1		Category 2
Plans Sheet No.		Land	Owners	Lessees or Tenants	Occupiers	
7	7/1d	Temporary possession and use of land comprising approximately 127 square metres of highway (junction of A6 Duffield Road and Ford Lane) footway and verge	Derby City Council Council House-The Council House Corporation Street Derby DE1 2FS Title: DY438366	-	Derby City Council Council House_The Council House Corporation Street Derby DE1 2FS	Hampshire RG27 9UP (Co. No. 02591237) (in respect of an underground telecommunications cable and associated apparatus) National Grid Gas Plc 1-3 Strand London WC2N 5EH (Co. No. 02006000) (in respect of a gas pipeline and associated apparatus)  Western Power Distribution (West Midlands East Midlands) Plc Avonbank Feeder Road Bristol BS2 0TB (Co. No. 0360057402366923) (in respect of a high voltage electricity cable and associated apparatus)  Severn Trent Water Limited
						Severn Trent Centre 2 St John's Street Coventry





Land	Plot Ref	Description of		Category 1		Category 2
Plans Sheet No.		Land	Owners	Lessees or Tenants	Occupiers	
						CV1 2LZ (Co. No. 02366686) (in respect of a water main, sewer and associated apparatus)  Openreach Limited Kelvin House 123 Judd Street London United Kingdom WC1H 9NP (Co. No. 10690039) (in respect of an underground telecommunications cable and associated apparatus)  Virgin Media Limited Media House Bartley Wood Business Park Hook Hampshire RG27 9UP (Co. No. 02591237)
						(in respect of an underground telecommunications cable and associated apparatus)
7	7/1e	Temporary possession and use of land	Derby City Council Council House The Council House	-	Derby City Council Council House The Council House	-





Land	Plot Ref	Description of		Category 1		Category 2
Plans Sheet No.		Land	Owners	Lessees or Tenants	Occupiers	_
		comprising approximately 104 square metres of highway (Ford Lane) and verge adjacent to the junction with Lambourn Drive	Corporation Street Derby DE1 2FS Title: DY438697		Corporation Street Derby DE1 2FS	
7	7/1f	Temporary possession and use of land comprising approximately 332 square metres of highway (Ford Lane) and verge	Derby City Council Council House-The Council House Corporation Street Derby DE1 2FS Title: DY438697	-	Derby City Council Council House-The Council House Corporation Street Derby DE1 2FS	National Grid Gas Plc 1-3 Strand London WC2N 5EH (Co. No. 02006000) (in respect of a gas pipeline and associated apparatus) Western Power Distribution (West Midlands East Midlands) Plc Avonbank Feeder Road Bristol BS2 0TB (Co. No. 0360057402366923) (in respect of a high voltage electricity cable and associated apparatus) Openreach Limited





Land	Plot Ref	Description of		Category 1		Category 2
Plans Sheet No.		Land	Owners	Lessees or Tenants	Occupiers	
7	7/1g	Temporary possession and use of land comprising approximately 16,736 square metres of scrubland, shrubs, trees and river bank of the River Derwent	Derby City Council Council House-The Council House Corporation Street Derby DE1 2FS Title: DY113344	-	Derby City Council Council House Council House Corporation Street Derby DE1 2FS	Kelvin House 123 Judd Street London United Kingdom WC1H 9NP (Co. No. 10690039) (in respect of an underground telecommunications cable and associated apparatus) Severn Trent Water Limited Severn Trent Centre 2 St John's Street Coventry CV1 2LZ (Co. No. 02366686) (in respect of a water main, sewer and associated apparatus)  Openreach Limited Kelvin House 123 Judd Street London United Kingdom WC1H 9NP (Co. No. 10690039) (in respect of an underground telecommunications cable and associated apparatus)
7	7/1h	Temporary	Derby City Council	-	Derby City Council	National Grid Gas Plc



Land	Plot Ref	Description of		Category 1		Category 2
Plans Sheet No.		Land	Owners	Lessees or Tenants	Occupiers	
		possession and use of land comprising approximately 60 square metres of highway (Ford Lane) and verge	Council House The Council House Corporation Street Derby DE1 2FS Title: DY438697		Council House The Council House Corporation Street Derby DE1 2FS	1-3 Strand London WC2N 5EH (Co. No. 02006000) (in respect of a gas pipeline and associated apparatus)  Western Power Distribution (Western Power Distribution) MidlandsEast Midlands) Plc Avonbank Feeder Road Bristol BS2 0TB (Co. No. 0360057402366923) (in respect of a high voltage electricity cable and associated apparatus)



Land	Plot Ref	Description of		Category 1		Category 2
Plans Sheet No.		Land	Owners	Lessees or Tenants	Occupiers	
7	7/1i	Temporary possession and use of land comprising approximately 9 square metres of footway and verge (Ford Lane)	Derby City Council Council House The Council House Corporation Street Derby DE1 2FS Title: DY438697	-	Derby City Council Council House The Council House Corporation Street Derby DE1 2FS  Derbyshire County Council County Hall Matlock DE4 3AG	National Grid Gas Plc 1-3 Strand London WC2N 5EH (Co. No. 02006000) (in respect of a gas pipeline and associated apparatus)  Western Power Distribution (West MidlandsEast Midlands) Plc Avonbank Feeder Road Bristol BS2 0TB (Co. No. 0360057402366923) (in respect of a high voltage electricity cable and associated apparatus)
7	7/1j	Temporary possession and use of land comprising approximately 40 square metres of highway (Ford Lane)	Derby City Council Council House-The Council House Corporation Street Derby DE1 2FS Title: DY438697	_	Derby City Council Council House The Council House Corporation Street Derby DE1 2FS  Derbyshire County Council County Hall Matlock	Openreach Limited Kelvin House 123 Judd Street London United Kingdom WC1H 9NP (Co. No. 10690039) (in respect of an underground telecommunications cable and associated apparatus)



	Plot Ref			Category 1	Category 2	
Plans Sheet No.		Land	Owners	Lessees or Tenants	Occupiers	
	7/2	Temporary possession and use of land comprising approximately 1,670 square metres of highway (junction of A6 Duffield Road and Ford Lane) and verge	Unregistered / Unknown  Derby City Council Council House Council House Corporation Street Derby DE1 2FS	-	DE4 3AG  Derby City Council  Council House-The  Council House  Corporation Street  Derby  DE1 2FS	National Grid Gas Plc 1-3 Strand London WC2N 5EH (Co. No. 02006000) (in respect of a gas pipeline and associated apparatus)  Western Power Distribution (West MidlandsEast Midlands) Plc Avonbank Feeder Road Bristol BS2 0TB (Co. No. 0360057402366923) (in respect of a high voltage electricity cable and associated apparatus)  Severn Trent Water Limited Severn Trent Centre 2 St John's Street Coventry CV1 2LZ (Co. No. 02366686) (in respect of a water main, sewer





Land	Plot Ref	Description of		Category 1		Category 2
Plans Sheet No.		Land	Owners	Lessees or Tenants	Occupiers	
						Openreach Limited Kelvin House 123 Judd Street London United Kingdom WC1H 9NP (Co. No. 10690039) (in respect of an underground telecommunications cable and associated apparatus)  Virgin Media Limited Media House Bartley Wood Business Park Hook Hampshire RG27 9UP (Co. No. 02591237) (in respect of an underground telecommunications cable and associated apparatus)
7	7/3a	All interests in land comprising approximately 857 square metres of highway (northbound carriageway the	Highways England Company Limited Bridge House 1 Walnut Tree Close Guildford Surrey GU1 4LZ	-	Highways England Company Limited Bridge House 1 Walnut Tree Close Guildford Surrey GU1 4LZ	-





Land	Plot Ref	Description of		Category 1		Category 2
Plans Sheet No.		Land	Owners	Lessees or Tenants	Occupiers	
		of A38) and verge	Title: DY17863			
7	7/3b	All interests in land comprising approximately 4,609 square metres of highway (A38), layby, verge and bridge over River Derwent  (excluding interests owned by the Environment Agency)	Highways England Company Limited Bridge House 1 Walnut Tree Close Guildford Surrey GU1 4LZ Title: DY437201	-	Highways England Company Limited Bridge House 1 Walnut Tree Close Guildford Surrey GU1 4LZ	Severn Trent Water Limited Severn Trent Centre 2 St John's Street Coventry CV1 2LZ (Co. No. 02366686) (in respect of a water main, sewer and associated apparatus)  Openreach Limited Kelvin House 123 Judd Street London United Kingdom WC1H 9NP (Co. No. 10690039) (in respect of an underground telecommunications cable and associated apparatus)
7	7/3c	All interests in land comprising approximately 7,379 square metres of highway (A38) embankment, verge and bridge	Highways England Company Limited Bridge House 1 Walnut Tree Close Guildford Surrey GU1 4LZ	-	Highways England Company Limited Bridge House 1 Walnut Tree Close Guildford Surrey GU1 4LZ	Severn Trent Water Limited Severn Trent Centre 2 St John's Street Coventry CV1 2LZ (Co. No. 02366686) (in respect of a water main and associated apparatus)





Land	Plot Ref	Description of		Category 1		Category 2
Plans Sheet No.		Land	Owners	Lessees or Tenants	Occupiers	
		over River Derwent  (excluding interests owned by the Environment Agency)	Title: DY439026			
7	7/3d	All interests in land comprising approximately 9,877 square metres of highway (A38 and Ford Lane) verge, embankment, footway and cycleway	Highways England Company Limited Bridge House 1 Walnut Tree Close Guildford Surrey GU1 4LZ Title: DY431294	-	Highways England Company Limited Bridge House 1 Walnut Tree Close Guildford Surrey GU1 4LZ	Openreach Limited Kelvin House 123 Judd Street London United Kingdom WC1H 9NP (Co. No. 10690039) (in respect of an underground telecommunications cable and associated apparatus)
7	7/3e	All interests in land comprising approximately 269 square metres of highway (Ford Lane), verge and trees	Highways England Company Limited Bridge House 1 Walnut Tree Close Guildford Surrey GU1 4LZ Title: DY439026	-	Highways England Company Limited Bridge House 1 Walnut Tree Close Guildford Surrey GU1 4LZ	Openreach Limited Kelvin House 123 Judd Street London United Kingdom WC1H 9NP (Co. No. 10690039) (in respect of an underground telecommunications cable and associated apparatus)



Land	Plot Ref	Description of		Category 1		Category 2
Plans Sheet No.		Land	Owners	Lessees or Tenants	Occupiers	
7	7/3f	All interests in land comprising approximately 150 square metres of footway, highway (Ford Lane) and verge	Highways England Company Limited Bridge House 1 Walnut Tree Close Guildford Surrey GU1 4LZ Title: DY429080		Highways England Company Limited Bridge House 1 Walnut Tree Close Guildford Surrey GU1 4LZ	National Grid Gas Plc 1-3 Strand London WC2N 5EH (Co. No. 02006000) (in respect of a gas pipeline and associated apparatus)  Western Power Distribution (West MidlandsEast Midlands) Plc Avonbank Feeder Road Bristol BS2 0TB (Co. No. 0360057402366923) (in respect of a high voltage electricity cable and associated apparatus)  Openreach Limited Kelvin House 123 Judd Street London United Kingdom WC1H 9NP (Co. No. 10690039) (in respect of an underground telecommunications cable and associated apparatus)



Land	Plot Ref	Description of		Category 1		Category 2
Plans Sheet No.		Land	Owners	Lessees or Tenants	Occupiers	
7	7/3g	All interests in land comprising approximately 207 square metres of verge and trees to the north off Ford Lane	Highways England Company Limited Bridge House 1 Walnut Tree Close Guildford Surrey GU1 4LZ Title: DY437096	-	Highways England Company Limited Bridge House 1 Walnut Tree Close Guildford Surrey GU1 4LZ	Western Power Distribution (West MidlandsEast Midlands) Plc Avonbank Feeder Road Bristol BS2 0TB (Co. No. 0360057402366923) (in respect of a high voltage electricity cable and associated apparatus)  Openreach Limited Kelvin House 123 Judd Street London United Kingdom WC1H 9NP (Co. No. 10690039) (in respect of an underground telecommunications cable and associated apparatus)
7	7/4	All interests in land comprising approximately 1,136 square metres of highway (southbound carriageway of	Unregistered / Unknown Highways England Company Limited Bridge House 1 Walnut Tree Close	-	Highways England Company Limited Bridge House 1 Walnut Tree Close Guildford Surrey GU1 4LZ	Severn Trent Water Limited Severn Trent Centre 2 St John's Street Coventry CV1 2LZ (Co. No. 02366686) (in respect of an abandoned sewer and associated apparatus)



Land	Plot Ref	Description of		Category 1		Category 2
Plans Sheet No.		Land	Owners	Lessees or Tenants	Occupiers	
		the A38) and verge	Guildford Surrey GU1 4LZ			
7	7/5	Temporary possession and use of land and acquisition of rights over land comprising approximately 28,598 square metres of agricultural land (Holm Nook Farm)	Anthony John Lomas Holm Nook Farm North Avenue Darley Abbey Derby DE22 1EZ Title: DY195177	-	Anthony John Lomas Holm Nook Farm North Avenue Darley Abbey Derby DE22 1EZ	National Grid Gas Plc 1-3 Strand London WC2N 5EH (Co. No. 02006000) (in respect of a gas pipeline and associated apparatus)  Severn Trent Water Limited Severn Trent Centre 2 St John's Street Coventry CV1 2LZ (Co. No. 02366686) (in respect of an abandoned sewer, water main and associated apparatus)
7	7/6	Temporary possession and use of land comprising approximately 2,664 square metres of agricultural land and River	Unregistered / Unknown  Anthony John Lomas Holm Nook Farm North Avenue Darley Abbey Derby	-	Anthony John Lomas Holm Nook Farm North Avenue Darley Abbey Derby DE22 1EZ	National Grid Gas Plc 1-3 Strand London WC2N 5EH (Co. No. 02006000) (in respect of a gas pipeline and associated apparatus)



Land Plot Ref			Category 1	Category 2	
Plans Sheet No.	Land	Owners	Lessees or Tenants	Occupiers	
	Derwent bank (Holme Nook Farm)	DE22 1EZ			
7 7/7a	Temporary possession and use of land comprising approximately 8,876 square metres of pastureland, trees and shrubs between the A38 and River Derwent	Jhangiar Razzaq The Old Vicarage 12 Empress Road Littleover Derby DE23 6TD Title: DY150531		Jhangiar Razzaq The Old Vicarage 12 Empress Road Littleover Derby DE23 6TD	Severn Trent Water Limited Severn Trent Centre 2 St John's Street Coventry CV1 2LZ (Co. No. 02366686) (in respect of an abandoned sewer, water main and associated apparatus)  Florence Ann Bannister 2 Sedgwick Street Langley Mill Derbyshire (in respect of a covenant not to use the property for residential development or any other purpose other than agriculture of equestrian registered under title DY150531)  Margaret Jean Payton 46 Chestnut Grove Etwall Derbyshire





Land	Plot Ref	Description of		Category 1	Category 2	
Plans Sheet No.		Land	Owners	Lessees or Tenants	Occupiers	
	7/7b	Temporary possession and use of land comprising approximately 4,862 square metres of pastureland, trees and shrubs between the A38 and River Derwent	Jhangiar Razzaq The Old Vicarage 12 Empress Road Littleover Derby DE23 6TD Title: DY194299	-	Jhangiar Razzaq The Old Vicarage 12 Empress Road Littleover Derby DE23 6TD	(in respect of a transfer of land with a restriction of the use for agricultural or equestrian use only dated 14 January 2005 registered under title DY150531)  Sevem Trent Water Limited Severn Trent Centre 2 St John's Street Coventry CV1 2LZ (Co. No. 02366686) (in respect of an abandoned sewer and water main and associated apparatus)  Florence Ann Bannister 2 Sedgwick Street Langley Mill Derbyshire (in respect of a covenant not to use the property for residential development or any other purpose other than agriculture or equestrian registered under title DY150531)  Margaret Jean Payton 46 Chestnut Grove





Land	Plot Ref	Description of		Category 1		Category 2
Plans Sheet No.		Land	Owners	Lessees or Tenants	Occupiers	
						Derbyshire DE65 6NG (in respect of a transfer of land with a restriction of the use for agricultural or equestrian use only dated 14 January 2005 registered under title DY150531)
7	7/8	Temporary possession and use of land comprising approximately 56 square metres of verge (Ford Lane) adjacent to the junction with Lambourn Drive	Unregistered / Unknown  Derby City Council Council House Council House Corporation Street Derby DE1 2FS	-	Derby City Council Council House The Council House Corporation Street Derby DE1 2FS	-
7	7/9	Temporary possession and use of land comprising approximately 688 square metres of highway (Ford Lane) and verge adjacent to the junction with Lambourn Drive	Unregistered / Unknown  Derby City Council Council House_The Council House Corporation Street Derby DE1 2FS	-	Derby City Council Council House The Council House Corporation Street Derby DE1 2FS	Western Power Distribution (West MidlandsEast Midlands) Plc Avonbank Feeder Road Bristol BS2 0TB (Co. No. 0360057402366923) (in respect of a high voltage electricity cable and associated apparatus)



Land	Plot Ref	Description of		Category 1		Category 2
Plans Sheet No.		Land	Owners	Lessees or Tenants	Occupiers	-
7	7/10	Temporary possession and use of land comprising approximately 1,190 square metres of highway (Ford Lane and Lambourn Drive) footway, verge and grassland	Bovis Homes Eastern Limited 11 Tower View Kings Hill West Malling ME19 4UY Title: DY25790		Derby City Council Council House-The Council House Corporation Street Derby DE1 2FS	Western Power Distribution (West Midlands East Midlands) Plc Avonbank Feeder Road Bristol BS2 0TB (Co. No. 0360057402366923) (in respect of a high voltage electricity cable and associated apparatus)  Openreach Limited Kelvin House 123 Judd Street London United Kingdom WC1H 9NP (Co. No. 10690039) (in respect of an underground telecommunications cable and associated apparatus)  Virgin Media Limited Media House Bartley Wood Business Park Hook Hampshire RG27 9UP (Co. No. 02591237)






Land	Plot Ref	Description of		Category 1		Category 2
Plans Sheet No.		Land	Owners	Lessees or Tenants	Occupiers	
						(in respect of an underground telecommunications cable and associated apparatus)
7	7/11	Temporary possession and use of land comprising approximately 15 square metres of verge (Ford Lane)	Unregistered / Unknown  Derby City Council Council House Council House Corporation Street Derby DE1 2FS	-	Derby City Council Council House The Council House Corporation Street Derby DE1 2FS	-
7	7/12	Temporary possession and use of land comprising approximately 939 square metres of highway (Ford Lane) and verge	Unregistered / Unknown  Derby City Council Council House The Council House  Corporation Street Derby DE1 2FS	-	Derby City Council Council House-The Council House Corporation Street Derby DE1 2FS	National Grid Gas Plc 1-3 Strand London WC2N 5EH (Co. No. 02006000) (in respect of a gas pipeline and associated apparatus)  Western Power Distribution (West MidlandsEast Midlands) Plc Avonbank Feeder Road Bristol BS2 0TB (Co. No. 0360057402366923) (in respect of a high voltage electricity cable and associated





Land Plot			Category 1		Category 2
Plans Sheet No.	Land	Owners	Lessees or Tenants	Occupiers	
7 7/13	Temporary possession and use of land comprising approximately 1,388 square metres of footway, cycleway, highway (Ford Lane) and bridge over the River Derwent  (excluding interests owned by the	Unregistered / Unknown  Derby City Council Council House-The Council House Corporation Street Derby DE1 2FS  Derbyshire County Council County Hall Matlock DE4 3AG	-	Derby City Council Council House-The Council House Corporation Street Derby DE1 2FS  Derbyshire County Council County Hall Matlock DE4 3AG	apparatus)  Openreach Limited Kelvin House 123 Judd Street London United Kingdom WC1H 9NP (Co. No. 10690039) (in respect of an underground telecommunications cable and associated apparatus) National Grid Gas Plc 1-3 Strand London WC2N 5EH (Co. No. 02006000) (in respect of a gas pipeline and associated apparatus)  Western Power Distribution (West MidlandsEast Midlands) Plc Avonbank Feeder Road Bristol BS2 0TB (Co. No. 0360057402366923) (in respect of a high voltage electricity cable and associated





Land	Plot Ref	Description of		Category 1		Category 2
Plans Sheet No.		Land	Owners	Lessees or Tenants	Occupiers	
7	7/14	Temporary possession and use of land comprising approximately 2,621 square metres of scrubland and trees south of the A38 and east of the River Derwent	Unregistered / Unknown GG2 Limited Talbot Farm Nursery 75 Derby Road Hilton Derby DE65 5FP	-	GG2 Limited Talbot Farm Nursery 75 Derby Road Hilton Derby DE65 5FP	apparatus)  Openreach Limited Kelvin House 123 Judd Street London United Kingdom WC1H 9NP (Co. No. 10690039) (in respect of an underground telecommunications cable and associated apparatus) Severn Trent Water Limited Severn Trent Centre 2 St John's Street Coventry CV1 2LZ (Co. No. 02366686) (in respect of a water main and associated apparatus)
7	7/15	All interests in land comprising approximately 335 square	Unregistered / Unknown GG2 Limited	-	GG2 Limited Talbot Farm Nursery 75 Derby Road Hilton	Severn Trent Water Limited Severn Trent Centre 2 St John's Street Coventry
		metres of scrubland and	Talbot Farm Nursery		Derby DE65 5FP	CV1 2LZ (Co. No. 02366686)





Land	Plot Ref	Description of		Category 1		Category 2
Plans Sheet No.		Land	Owners	Lessees or Tenants	Occupiers	
		trees south of the A38 and east of the River Derwent	75 Derby Road Hilton Derby DE65 5FP			(in respect of a water main and associated apparatus)
7	7/16	All interests in land comprising approximately 12 square metres of trees and scrubland south of the A38 and east of the River Derwent	Unregistered / Unknown  Highways England Company Limited Bridge House 1 Walnut Tree Close Guildford Surrey GU1 4LZ	-	Highways England Company Limited Bridge House 1 Walnut Tree Close Guildford Surrey GU1 4LZ	-
7	7/17a	Temporary possession and use of land comprising approximately 2,016 square metres of grassland, access track, trees and scrubland south of the A38 and east of the River Derwent	GG2 Limited Talbot Farm Nursery 75 Derby Road Hilton Derby DE65 5FP Title: DY364098	-	GG2 Limited Talbot Farm Nursery 75 Derby Road Hilton Derby DE65 5FP	National Grid Gas Plc 1-3 Strand London WC2N 5EH (Co. No. 02006000) (in respect of a gas pipeline and associated apparatus) Severn Trent Water Limited Severn Trent Centre 2 St John's Street Coventry CV1 2LZ (Co. No. 02366686)



Land	Plot Ref	Description of		Category 1		Category 2
Plans Sheet No.		Land	Owners	Lessees or Tenants	Occupiers	
7	7/17b	All interests in land comprising approximately 2,250 square metres of grassland, access track, trees and scrubland south of the A38 and east of the River Derwent	GG2 Limited Talbot Farm Nursery 75 Derby Road Hilton Derby DE65 5FP Title: DY364098	-	GG2 Limited Talbot Farm Nursery 75 Derby Road Hilton Derby DE65 5FP  Derbyshire County Council Derbyshire County Council County Hall Matlock DE4 3AG (in respect of Public Right Of Way -	(in respect of a water main and associated apparatus)  Severn Trent Water Limited Severn Trent Centre 2 St John's Street Coventry CV1 2LZ (Co. No. 02366686) (in respect of a water main and associated apparatus)
7	7/17c	Temporary possession and use of land comprising approximately 1,772 square metres of works yard east of Ford Lane	GG2 Limited Talbot Farm Nursery 75 Derby Road Hilton Derby DE65 5FP Title: DY364098	-	Breadsall FP 7) GG2 Limited Talbot Farm Nursery 75 Derby Road Hilton Derby DE65 5FP  Derbyshire County Council Derbyshire County	-





Plans	Plot Ref	Description of Land	Category 1			Category 2
Sheet No.			Owners	Lessees or Tenants	Occupiers	
					Council County Hall Matlock DE4 3AG (in respect of Public Right Of Way - Breadsall FP 7)	
8	8/1	Temporary possession and use of land comprising approximately 40,721 square metres of open scrubland, and trees west of Alfreton Road (B6179)	Dennis Hibbs Fontenay Old Hall Avenue Littleover Derby DE23 6EN  Rose Alice Horner Patterdale Old Hall Avenue Littleover Derby DE23 6EN  Janet Brocklehurst 14 Queens Valley Ramsey Isle of Man IM8 1NG  Patricia Hibbs	-	Unknown  Derbyshire County Council Derbyshire County Council County Hall Matlock DE4 3AG (in respect of Public Right Of Way - Little Eaton FP 17)	Millennium Isle of Man Limited c/o D. M. Winterbotham Millennium House Victoria Road Douglas Isle of Man (Co. No. 098630C) (in respect of an Option Agreement dated 7 September 2018)





Land	Plot Ref	Description of		Category 1		Category 2
Plans Sheet No.	eet	Land	Owners	Lessees or Tenants	Occupiers	
			206 Crich Lane Belper Derbyshire DE46 1EP			
8	8/2	Temporary possession and use of land comprising approximately 682 square metres of highway (Ford Lane), verge and trees	Unregistered / Unknown  Derbyshire County Council County Hall Matlock DE4 3AG	-	Derbyshire County Council County Hall Matlock DE4 3AG	National Grid Gas Plc 1-3 Strand London WC2N 5EH (Co. No. 02006000) (in respect of a gas pipeline and associated apparatus)  Western Power Distribution (West MidlandsEast Midlands) Plc Avonbank Feeder Road Bristol BS2 0TB (Co. No. 0360057402366923) (in respect of a high voltage electricity cable and associated apparatus)  Openreach Limited Kelvin House 123 Judd Street London





Land	Plot Ref	Description of		Category 1		Category 2
Plans Sheet No.		Land	Owners	Lessees or Tenants	Occupiers	
8	8/3a	Temporary possession and use of land comprising approximately 6,766 square metres of works yard at Talbot Farm Nursery	GG2 Limited Talbot Farm Nursery 75 Derby Road Hilton Derby DE65 5FP Title: DY364098	-	GG2 Limited Talbot Farm Nursery 75 Derby Road Hilton Derby DE65 5FP  Derbyshire County Council Derbyshire County Council County Hall Matlock DE4 3AG (in respect of Public Right Of Way - Little Eaton FP 17)	United Kingdom WC1H 9NP (Co. No. 10690039) (in respect of an underground telecommunications cable and associated apparatus) National Grid Gas Plc 1-3 Strand London WC2N 5EH (Co. No. 02006000) (in respect of a gas pipeline and associated apparatus)
8	8/3b	All interests in land comprising approximately 3,522 square metres of grassland, trees	GG2 Limited Talbot Farm Nursery 75 Derby Road Hilton Derby DE65 5FP	-	GG2 Limited Talbot Farm Nursery 75 Derby Road Hilton Derby DE65 5FP	National Grid Gas Plc 1-3 Strand London WC2N 5EH (Co. No. 02006000) (in respect of a gas pipeline and





Land	Plot Ref	Description of		Category 1		Category 2
Plans Sheet No.		Land	Owners	Lessees or Tenants	Occupiers	
		and scrubland south of the A38 and west of the Midlands Main Line railway	Title: DY364098		Derbyshire County Council Derbyshire County Council County Hall Matlock DE4 3AG (in respect of Public Right Of Way - Little Eaton FP 17)	associated apparatus)
8	8/3c	Temporary possession and use of land comprising approximately 1,507 square metres of grassland, access track, trees and scrubland south of the A38 and east of the River Derwent	GG2 Limited Talbot Farm Nursery 75 Derby Road Hilton Derby DE65 5FP Title: DY364098	-	GG2 Limited Talbot Farm Nursery 75 Derby Road Hilton Derby DE65 5FP	National Grid Gas Plc 1-3 Strand London WC2N 5EH (Co. No. 02006000) (in respect of a gas pipeline and associated apparatus)
8	8/4a	All interests in land comprising approximately 5,651 square metres of	Highways England Company Limited Bridge House 1 Walnut Tree Close	-	Highways England Company Limited Bridge House 1 Walnut Tree Close Guildford	National Grid Gas Plc 1-3 Strand London WC2N 5EH (Co. No. 02006000)





Land	Plot Ref	Description of		Category 1		Category 2
Plans Sheet No.		Land	Owners	Lessees or Tenants	Occupiers	
		highway (A38), embankment and verge	Guildford Surrey GU1 4LZ Title: DY431294		Surrey GU1 4LZ  GG2 Limited Talbot Farm Nursery 75 Derby Road Hilton Derby DE65 5FP (in respect of access)	(in respect of a gas pipeline and associated apparatus)
8	8/4b	All interests in land comprising approximately 834 square metres of highway (A38) embankments, bridge abutments and verge	Highways England Company Limited Bridge House 1 Walnut Tree Close Guildford Surrey GU1 4LZ Title: DY427721	-	Highways England Company Limited Bridge House 1 Walnut Tree Close Guildford Surrey GU1 4LZ	-
8	8/4c	All interests in land comprising approximately 754 square metres of highway (A38) embankments, bridge abutments	Highways England Company Limited Bridge House 1 Walnut Tree Close Guildford Surrey GU1 4LZ	-	Highways England Company Limited Bridge House 1 Walnut Tree Close Guildford Surrey GU1 4LZ	-



Land	Plot Ref	Description of		Category 1		Category 2
Plans Sheet No.	Sheet	Land	Owners	Lessees or Tenants	Occupiers	
		and verge	Title: DY427721			
8	8/4d	All interests in land comprising approximately 13,004 square metres of highway (A38 and Little Eaton roundabout), embankment, footway, cycleway and verge	Highways England Company Limited Bridge House 1 Walnut Tree Close Guildford Surrey GU1 4LZ Title: DY431123	-	Highways England Company Limited Bridge House 1 Walnut Tree Close Guildford Surrey GU1 4LZ  Sustrans 2 Cathedral Square College Green Bristol BS1 5DD (in respect of cycleway Derby to Little Eaton - NCN 54)	National Grid Gas Plc 1-3 Strand London WC2N 5EH (Co. No. 02006000) (in respect of a gas pipeline and associated apparatus) Western Power Distribution (West MidlandsEast Midlands) Plc Avonbank Feeder Road Bristol BS2 0TB (Co. No. 0360057402366923) (in respect of a high voltage electricity cable and associated apparatus)  Openreach Limited Kelvin House 123 Judd Street London United Kingdom WC1H 9NP (Co. No. 10690039) (in respect of an underground



	t Ref	Description of		Category 1		Category 2
Plans Sheet No.		Land	Owners	Lessees or Tenants	Occupiers	
8 8/44	e	All interests in land comprising approximately 6,080 square metres of	Highways England Company Limited Bridge House 1 Walnut Tree Close	-	Highways England Company Limited Bridge House 1 Walnut Tree Close Guildford	telecommunications cable and associated apparatus)  National Grid Gas Plc 1-3 Strand London  WC2N 5EH (Co. No. 02006000)
		highway (B6179, A38, A61 and Little Eaton roundabout), verge, footway and cycleway	Guildford Surrey GU1 4LZ Title: DY429144		Surrey GU1 4LZ  Derbyshire County Council County Hall Matlock DE4 3AG  Sustrans 2 Cathedral Square College Green Bristol BS1 5DD (in respect of cycleway Derby to Little Eaton - NCN 54)	(in respect of a gas pipeline and associated apparatus)  Western Power Distribution (West MidlandsEast Midlands) Plc Avonbank Feeder Road Bristol BS2 0TB (Co. No. 0360057402366923) (in respect of a high voltage electricity cable and associated apparatus)  Openreach Limited Kelvin House 123 Judd Street London United Kingdom WC1H 9NP (Co. No. 10690039) (in respect of an underground



Land	Plot Ref	Description of		Category 1		Category 2
Plans Sheet No.		Land	Owners	Lessees or Tenants	Occupiers	
						telecommunications cable and associated apparatus)
8	8/4f	All interests in land comprising approximately 36 square metres of highway (northbound carriageway A61) footway, cycleway, verge and culvert	Highways England Company Limited Bridge House 1 Walnut Tree Close Guildford Surrey GU1 4LZ Title: DY429144	-	Derbyshire County Council County Hall Matlock DE4 3AG	National Grid Gas Plc 1-3 Strand London WC2N 5EH (Co. No. 02006000) (in respect of a gas pipeline and associated apparatus)  Openreach Limited Kelvin House 123 Judd Street London United Kingdom WC1H 9NP (Co. No. 10690039) (in respect of an underground telecommunications cable and associated apparatus)
8	8/4g	All interests in land comprising approximately 4,147 square metres of highway (A38, Little Eaton roundabout and A61), verge,	Highways England Company Limited Bridge House 1 Walnut Tree Close Guildford Surrey GU1 4LZ	-	Highways England Company Limited Bridge House 1 Walnut Tree Close Guildford Surrey GU1 4LZ Derbyshire County	Western Power Distribution (West Midlands East Midlands) Plc Avonbank Feeder Road Bristol BS2 0TB (Co. No. 0360057402366923) (in respect of a high voltage electricity cable and associated



Land	Plot Ref	Description of		Category 1		Category 2
Plans Sheet No.		Land	Owners	Lessees or Tenants	Occupiers	
		cycleway and Dam Brook	Title: DY433147		Council County Hall Matlock DE4 3AG	apparatus)  Severn Trent Water Limited Severn Trent Centre 2 St John's Street Coventry CV1 2LZ (Co. No. 02366686) (in respect of a water main and associated apparatus)
8	8/4h	All interests in land comprising approximately 0.5 square metres of highway verge east of the A61	Highways England Company Limited Bridge House 1 Walnut Tree Close Guildford Surrey GU1 4LZ Title: DY433147	-	Derbyshire County Council County Hall Matlock DE4 3AG	-
8	8/4i	All interests in land comprising approximately 1,399 square metres of highway (A38 and Little Eaton roundabout), verge and Dam	Highways England Company Limited Bridge House 1 Walnut Tree Close Guildford Surrey GU1 4LZ	-	Highways England Company Limited Bridge House 1 Walnut Tree Close Guildford Surrey GU1 4LZ	Western Power Distribution (West Midlands East Midlands) Plc Avonbank Feeder Road Bristol BS2 0TB (Co. No. 0360057402366923) (in respect of a high voltage electricity cable and associated



Land	Plot Ref	Description of		Category 1		Category 2
Plans Sheet No.		Land	Owners	Lessees or Tenants	Occupiers	
		Brook	Title: DY434939			apparatus)
8	8/4j	All interests in land comprising approximately 3,939 square metres of highway (A38), verge, trees, footways, cycleways and Dam Brook	Highways England Company Limited Bridge House 1 Walnut Tree Close Guildford Surrey GU1 4LZ Title: DY83318	_	Highways England Company Limited Bridge House 1 Walnut Tree Close Guildford Surrey GU1 4LZ	Western Power Distribution (West MidlandsEast Midlands) Plc Avonbank Feeder Road Bristol BS2 0TB (Co. No. 0360057402366923) (in respect of a high voltage electricity cable and associated apparatus)  Severn Trent Water Limited Severn Trent Centre 2 St John's Street Coventry CV1 2LZ (Co. No. 02366686) (in respect of a water main and associated apparatus)
8	8/4k	All interests in land comprising approximately 878 square metres of highway (B6179), verge, access, footway and cycleway	Highways England Company Limited Bridge House 1 Walnut Tree Close Guildford Surrey GU1 4LZ	-	Derbyshire County Council County Hall Matlock DE4 3AG Sustrans 2 Cathedral Square College Green	Western Power Distribution (West Midlands East Midlands) Plc Avonbank Feeder Road Bristol BS2 0TB (Co. No. 0360057402366923) (in respect of a high voltage electricity cable and associated



	Plot Ref	Description of		Category 1		Category 2
Plans Sheet No.		Land	Owners	Lessees or Tenants	Occupiers	
	8/41	All interests in land comprising approximately 412 square metres of highway (B6179), verge, footway and cycleway	Highways England Company Limited Bridge House 1 Walnut Tree Close Guildford Surrey GU1 4LZ Title: DY430474	-	Bristol BS1 5DD in respect of cycleway Derby to Little Eaton - NCN 54  Derbyshire County Council County Hall Matlock DE4 3AG  Sustrans 2 Cathedral Square College Green Bristol BS1 5DD (in respect of cycleway Derby to Little Eaton - NCN 54)	apparatus)  Severn Trent Water Limited Severn Trent Centre 2 St John's Street Coventry CV1 2LZ (Co. No. 02366686) (in respect of water main and associated apparatus)  National Grid Gas Plc 1-3 Strand London WC2N 5EH (Co. No. 02006000) (in respect of a gas pipeline and associated apparatus)  Western Power Distribution (West MidlandsEast Midlands) Plc Avonbank Feeder Road Bristol BS2 0TB (Co. No. 0360057402366923) (in respect of a high voltage electricity cable and associated apparatus)



Land	Plot Ref	Description of		Category 1		Category 2
Plans Sheet No.		Land	Owners	Lessees or Tenants	Occupiers	
8	8/4m	All interests in land comprising approximately 597 square metres of grassland and scrubland between B6179 and A38	Highways England Company Limited Bridge House 1 Walnut Tree Close Guildford Surrey GU1 4LZ Title: DY427980	-	Derbyshire County Council County Hall Matlock DE4 3AG	Openreach Limited Kelvin House 123 Judd Street London United Kingdom WC1H 9NP (Co. No. 10690039) (in respect of an underground telecommunications cable and associated apparatus)  Western Power Distribution (West MidlandsEast Midlands) Plc Avonbank Feeder Road Bristol BS2 0TB (Co. No. 0360057402366923) (in respect of a high voltage electricity cable and associated apparatus)  Severn Trent Water Limited Severn Trent Centre 2 St John's Street Coventry CV1 2LZ (Co. No. 02366686) (in respect of a sewer, water main and associated apparatus)





Land	Plot Ref	Description of		Category 1		Category 2
Plans Sheet No.		Land	Owners	Lessees or Tenants	Occupiers	
8	8/4n	All interests in land comprising approximately 14,705 square metres of highway (A38), verge and embankments	Highways England Company Limited Bridge House 1 Walnut Tree Close Guildford Surrey GU1 4LZ Title: DY97902	-	Highways England Company Limited Bridge House 1 Walnut Tree Close Guildford Surrey GU1 4LZ	-
8	8/5	Temporary possession and use of land comprising approximately 1,200 square metres of the East Midlands Main Line railway and embankment	Unregistered / Unknown  Network Rail Infrastructure Limited 1 Eversholt Street London NW1 2DN	-	Network Rail Infrastructure Limited 1 Eversholt Street London NW1 2DN	-
8	8/6	All interests in the airspace above land comprising approximately 1,217 square metres of railway corridor (East Midlands Main Line) together	Unregistered / Unknown Network Rail 1 Eversholt Street London NW1 2DN	-	Network Rail 1 Eversholt Street London NW1 2DN	-





Land	Plot Ref	Description of		Category 1		Category 2
Plans Sheet No.	Sheet	Land	Owners	Lessees or Tenants	Occupiers	
		with the right to take temporary possession and use of the railway corridor				
8	8/7	All interests in land comprising approximately 365 square metres of shrubs and trees within the railway corridor	Unregistered / Unknown Network Rail 1 Eversholt Street London NW1 2DN	-	Network Rail 1 Eversholt Street London NW1 2DN	-
8	8/8	Temporary possession and use of land comprising approximately 1,815 square metres of railway (East Midlands Main Line), embankment, shrubs and trees within the railway corridor	Unregistered / Unknown Network Rail 1 Eversholt Street London NW1 2DN	-	Network Rail 1 Eversholt Street London NW1 2DN	-





Land	Plot Ref	Description of		Category 1		Category 2
Plans Sheet No.		Land	Owners	Lessees or Tenants	Occupiers	
8	8/9	All interests in land comprising approximately 432 square metres of shrubs and trees within the railway corridor	Unregistered / Unknown Network Rail 1 Eversholt Street London NW1 2DN	-	Network Rail 1 Eversholt Street London NW1 2DN	-
8	8/10a	All interests in land comprising approximately 12,387 square metres of agricultural land south of the A38 and east of the East Midlands Main Line railway	Roger Alfred Bullivant and Elizabeth Ann Bullivant Brook House Milton Road Repton Derby DE65 6FZ Title: DY143838	-	Roger Alfred Bullivant and Elizabeth Ann Bullivant Brook House Milton Road Repton Derby DE65 6FZ	-
8	8/10b	Temporary possession and use of land comprising approximately 3,952 square metres of agricultural land south of the A38 and east of the	Roger Alfred Bullivant and Elizabeth Ann Bullivant Brook House Milton Road Repton Derby DE65 6FZ	-	Roger Alfred Bullivant and Elizabeth Ann Bullivant Brook House Milton Road Repton Derby DE65 6FZ	-





Land	Plot Ref	Description of Land		Category 1		Category 2
Plans Sheet No.			Owners	Lessees or Tenants	Occupiers	
		East Midlands Main Line railway	Title: DY143838			
8	8/10c	Temporary possession and use of land comprising approximately 104 square metres of agricultural land west of A61	Roger Alfred Bullivant and Elizabeth Ann Bullivant Brook House Milton Road Repton Derby DE65 6FZ  Title: DY143838	-	Roger Alfred Bullivant and Elizabeth Ann Bullivant Brook House Milton Road Repton Derby DE65 6FZ	-
8	8/11	Temporary possession and use of land comprising approximately 63 square metres of Dam Brook	Mark James Smyth 72 St. Wilfrids Road West Hallam Ilkeston DE7 6HH Victoria Mary Jane Smyth 16 Kingfisher Close Mickleover Derby DE3 0UE Title: DY513953	-	Mark James Smyth, 72 St. Wilfrids Road West Hallam Ilkeston DE7 6HH  Victoria Mary Jane Smyth 16 Kingfisher Close Mickleover Derby DE3 0UE	-



Land	Plot Ref	Description of		Category 1		Category 2
Plans Sheet No.		Land	Owners	Lessees or Tenants	Occupiers	
8	8/12	All interests in land comprising approximately 167 square metres of highway (A61)	Unregistered / Unknown Derbyshire County Council County Hall Matlock DE4 3AG	-	Derbyshire County Council County Hall Matlock DE4 3AG	Severn Trent Water Limited Severn Trent Centre 2 St John's Street Coventry CV1 2LZ (Co. No. 02366686) (in respect of a water main and associated apparatus)  Openreach Limited Kelvin House 123 Judd Street London United Kingdom WC1H 9NP (Co. No. 10690039) (in respect of an underground telecommunications cable and associated apparatus)
8	8/13	All interests in land comprising approximately 5,120 square metres of highway (B6179, A38, A61 and Little Eaton roundabout), verge, footway	Unregistered / Unknown  Derbyshire County Council County Hall Matlock DE4 3AG  Highways England	-	Derbyshire County Council County Hall Matlock DE4 3AG  Highways England Company Limited Bridge House 1 Walnut Tree Close	National Grid Gas Plc 1-3 Strand London WC2N 5EH (Co. No. 02006000) (in respect of a gas pipeline and associated apparatus) Western Power Distribution (West Midlands East Midlands) Plc



Land	Plot Ref	Description of		Category 2		
Plans Sheet No.		Land	Owners	Lessees or Tenants	Occupiers	
		and cycleway	Company Limited Bridge House 1 Walnut Tree Close Guildford Surrey GU1 4LZ		Guildford Surrey GU1 4LZ	Avonbank Feeder Road Bristol BS2 0TB (Co. No. 0360057402366923) (in respect of a high voltage electricity cable and associated apparatus)  Sevem Trent Water Limited Sevem Trent Centre 2 St John's Street Coventry CV1 2LZ (Co. No. 02366686) (in respect of a water main and associated apparatus)  Openreach Limited Kelvin House 123 Judd Street London United Kingdom WC1H 9NP (Co. No. 10690039) (in respect of an underground telecommunications cable and associated apparatus)



Land	Plot Ref	Description of		Category 1		Category 2
Plans Sheet No.		Land	Owners	Lessees or Tenants	Occupiers	
8	8/14	All interests in land comprising approximately 1,576 square metres of trees and shrubs east of the A61	Unregistered / Unknown Malcolm Beavis 7a Croft Lane Breadsall Derby DE21 5LE	-	Malcolm Beavis 7a Croft Lane Breadsall Derby DE21 5LE	Severn Trent Water Limited Severn Trent Centre 2 St John's Street Coventry CV1 2LZ (Co. No. 02366686) (in respect of a sewer and associated apparatus)
8	8/15	Temporary possession and use of land comprising approximately 1,764 square metres of agricultural land east of the A61	Unregistered / Unknown Malcolm Beavis 7a Croft Lane Breadsall Derby DE21 5LE.	-	Malcolm Beavis 7a Croft Lane Breadsall Derby DE21 5LE.	Severn Trent Water Limited Severn Trent Centre 2 St John's Street Coventry CV1 2LZ (Co. No. 02366686) (in respect of sewer and associated apparatus)
8	8/16a	All interests in land comprising approximately 22,936 square metres of agricultural land at Church Farm	Norman Hoff and Joy Taylor c/o J H Powell & Co Amen Alley Derby DE1 3GT Title: DY502587	-	Paul Brighouse Church Farm Rectory Lane Breadsall DE21 5LL  Derbyshire County Council Derbyshire County Council County Hall Matlock	Severn Trent Water Limited Severn Trent Centre 2 St John's Street Coventry CV1 2LZ (Co. No. 02366686) (in respect of sewer and associated apparatus)





Land	Plot Ref	Description of		Category 1		Category 2
Plans Sheet No.		Land	Owners	Lessees or Tenants	Occupiers	
					DE4 3AG, in respect of Public Right Of Way - Little Eaton FP 3	
8	8/16b	Temporary possession and use of land comprising approximately 22,494 square metres of agricultural land east of Little Eaton Roundabout	Norman Hoff and Joy Taylor c/o J H Powell & Co Amen Alley Derby DE1 3GT Title: DY502587	-	Paul Brighouse Church Farm Rectory Lane Breadsall DE21 5LL  Derbyshire County Council Derbyshire County Council County Hall Matlock DE4 3AG (in respect of Public Right of Way - Little Eaton FP 3)	-
8	8/17	All interests in land comprising approximately 1,950 square metres of highway (A38 and Little Eaton roundabout), verges and Dam	Unregistered / Unknown Highways England Company Limited Bridge House 1 Walnut Tree Close Guildford	-	Highways England Company Limited Bridge House 1 Walnut Tree Close Guildford Surrey GU1 4LZ Derbyshire County	Western Power Distribution (West MidlandsEast Midlands) Plc Avonbank Feeder Road Bristol BS2 0TB (Co. No. 0360057402366923) (in respect of a high voltage electricity cable and associated



Land	Plot Ref	Description of		Category 1		Category 2
Plans Sheet No.		Land	Owners	Lessees or Tenants	Occupiers	
		Brook	Surrey GU1 4LZ		Council County Hall Matlock DE4 3AG	apparatus)
8	8/18	Temporary possession and use of land comprising approximately 311 square metres of highway (Ford Lane) and verge	Unregistered / Unknown  Derbyshire County Council County Hall Matlock DE4 3AG	-	Derbyshire County Council County Hall Matlock DE4 3AG	National Grid Gas Plc 1-3 Strand London WC2N 5EH (Co. No. 02006000) (in respect of a gas pipeline and associated apparatus) Western Power Distribution (West MidlandsEast Midlands) Plc Avonbank Feeder Road Bristol BS2 0TB (Co. No. 0360057402366923) (in respect of a high voltage electricity cable and associated apparatus)  Openreach Limited Kelvin House 123 Judd Street London United Kingdom WC1H 9NP



Land	Plot Ref	Description of		Category 1		Category 2
Plans Sheet No.		Land	Owners	Lessees or Tenants	Occupiers	
	8/19	Temporary possession and use of land comprising approximately 530 square metres of highway (Ford Lane), verge and grassland	Unregistered / Unknown  Derbyshire County Council County Hall Matlock DE4 3AG	Tenants	Derbyshire County Council County Hall Matlock DE4 3AG	(Co. No. 10690039) (in respect of an underground telecommunications cable and associated apparatus) National Grid Gas Plc 1-3 Strand London WC2N 5EH (Co. No. 02006000) (in respect of a gas pipeline and associated apparatus)  Western Power Distribution (West Midlands East Midlands) Plc Avonbank Feeder Road Bristol BS2 0TB (Co. No. 0360057402366923) (in respect of a high voltage electricity cable and associated
						apparatus)  Severn Trent Water Limited Severn Trent Centre 2 St John's Street Coventry CV1 2LZ (Co. No. 02366686)



Land	Plot Ref	Description of		Category 1		Category 2
Plans Sheet No.		Land	Owners	Lessees or Tenants	Occupiers	_
						(in respect of a water main and associated apparatus)
8	8/20	All interests in land comprising approximately 2,588 square metres of highway (B6179 and A38), verge, access, footway, cycleway and trees	Unregistered / Unknown  Derbyshire County Council County Hall Matlock DE4 3AG	-	Derbyshire County Council County Hall Matlock DE4 3AG	National Grid Gas Plc 1-3 Strand London WC2N 5EH (Co. No. 02006000) (in respect of a gas pipeline and associated apparatus) Western Power Distribution (West MidlandsEast Midlands) Plc Avonbank Feeder Road Bristol BS2 0TB (Co. No. 0360057402366923) (in respect of a high voltage electricity cable and associated apparatus)  Severn Trent Water Limited Severn Trent Centre 2 St John's Street Coventry CV1 2LZ (Co. No. 02366686) (in respect of a sewer, water main and associated apparatus)





Land	Plot Ref	Description of		Category 1		Category 2
Plans Sheet No.		Land	Owners	Lessees or Tenants	Occupiers	
8	8/21	Temporary possession and use of land and acquisition of rights over land comprising approximately 1,492 square metres of trees and shrubs south of Derby Garden Centre between B6179 and A38	Matlock Garden Waterlife and Pet Centre Limited Matlock Garden Centre Nottingham Road Tansley Matlock Derbyshire DE4 5FR Title: DY80993	-	Matlock Garden Waterlife and Pet Centre Limited Matlock Garden Centre Nottingham Road Tansley Matlock Derbyshire DE4 5FR	Openreach Limited Kelvin House 123 Judd Street London United Kingdom WC1H 9NP (Co. No. 10690039) (in respect of an underground telecommunications cable and associated apparatus) Severn Trent Water Limited Severn Trent Centre 2 St John's Street Coventry CV1 2LZ (Co. No. 02366686) (in respect of a sewer, water main and associated apparatus)  National Westminster Bank Plc 135 Bishopsgate London EC2M 3UR  Sarah Louise Hodgkinson Two Hoots Vicarage Lane Little Eaton





Land	Plot Ref	Description of		Category 1		Category 2
Plans Sheet No.		Land	Owners	Lessees or Tenants	Occupiers	
8	8/22	All interests in	Unregistered /	Unknown	Unknown	(in respect of a restriction under conveyance dated 30 December 1980)  The Royal Bank of Scotland International Limited trading as Natwest PO Box 64 Royal Bank House 71 Bath Street St Helier Jersey JE4 8PJ
U	0/22	land comprising approximately 56 square metres of woodland and embankment east of A38	Unknown	Olikiowii	Onkriown	
8	8/23a	All interests in land comprising approximately 7,615 square metres of woodland east of A38	Marion Reid Morris Field House 61 Rectory Lane Breadsall Derbyshire DE21 5LL Title: DY379031	-	Marion Reid Morris Field House 61 Rectory Lane Breadsall Derbyshire DE21 5LL	-






Land	Plot Ref	Description of		Category 1		Category 2
Plans Sheet No.		Land	Owners	Lessees or Tenants	Occupiers	
8	8/23b	Temporary possession and use of land and acquisition of rights over land comprising approximately 4,650 square metres of woodland east of A38	Marion Reid Morris Field House 61 Rectory Lane Breadsall Derbyshire DE21 5LL Title: DY379031	-	Marion Reid Morris Field House 61 Rectory Lane Breadsall Derbyshire DE21 5LL	-
8	8/24a	All interests in land comprising approximately 7,618 square metres of agricultural land and woodland east of A38	Simon Richard Sinclair Morris and Linda Morris The Coach House 65 Rectory Lane Breadsall Derby DE21 5LL Title: DY379032	-	Simon Richard Sinclair Morris and Linda Morris The Coach House 65 Rectory Lane Breadsall Derby DE21 5LL	-
8	8/24b	Temporary possession and use of land comprising approximately 4,033 square metres of woodland east of	Simon Richard Sinclair Morris and Linda Morris The Coach House 65 Rectory Lane Breadsall Derby DE21 5LL	-	Simon Richard Sinclair Morris and Linda Morris The Coach House 65 Rectory Lane Breadsall Derby DE21 5LL	-



Land	Plot Ref	Description of		Category 1			
Sheet No.		Land	Owners	Lessees or Tenants	Occupiers		
		the A38	Title: DY379032				
8	8/24c	All interests in land comprising approximately 11 square metres of woodland east of A38	Simon Richard Sinclair Morris and Linda Morris The Coach House 65 Rectory Lane Breadsall Derby DE21 5LL Title: DY379032	-	Simon Richard Sinclair Morris and Linda Morris The Coach House 65 Rectory Lane Breadsall Derby DE21 5LL	-	
8	8/25a	All interests in land comprising approximately 13,867 square metres of agricultural land east of the A38	George Joseph Godber, Ruth Marion Godber, Roger George Godber and Edward James Godber Moor Farm Main Road Morley Ilkeston Derbyshire DE7 6DF	-	George Joseph Godber, Ruth Marion Godber, Roger George Godber and Edward James Godber Moor Farm Main Road Morley Ilkeston Derbyshire DE7 6DF	-	





Land	Plot Ref	Description of		Category 1		Category 2
Plans Sheet No.		Land	Owners	Lessees or Tenants	Occupiers	
8	8/25b	Temporary possession and use of land comprising approximately 732 square metres of agricultural land east of A38	George Joseph Godber, Ruth Marion Godber, Roger George Godber and Edward James Godber Moor Farm Main Road Morley Ilkeston Derbyshire DE7 6DF  Title: DY126436	-	George Joseph Godber, Ruth Marion Godber, Roger George Godber and Edward James Godber Moor Farm Main Road Morley Ilkeston Derbyshire DE7 6DF	-
8	8/25c	Temporary possession and use of land and acquisition of rights over land comprising approximately 1,604 square metres of agricultural land east of A38	George Joseph Godber, Ruth Marion Godber, Roger George Godber and Edward James Godber Moor Farm Main Road Morley Ilkeston Derbyshire DE7 6DF	_	George Joseph Godber, Ruth Marion Godber, Roger George Godber and Edward James Godber Moor Farm Main Road Morley Ilkeston Derbyshire DE7 6DF	_



Land	Plot Ref	Description of		Category 1		Category 2
Plans Sheet No.		Land	Owners	Lessees or Tenants	Occupiers	
			Title: DY126436			
9	9/1	Temporary possession and use of land comprising approximately 11,475 square metres of open scrubland and trees west of Alfreton Road (B6179)	Dennis Hibbs Fontenay Old hall Avenue Littleover Derby DE23 6EN  Rose Alice Horner Patterdale Old Hall Avenue Littleover Derby DE23 6EN  Janet Brocklehurst 14 Queens Valley Ramsey Isle of Man IM8 1NG  Patricia Hibbs 206 Crich Lane Belper Derbyshire DE46 1EP DE22 5JW		Derbyshire County Council Derbyshire County Council County Hall Matlock DE4 3AG (in respect of Public Right of Way - Little Eaton FP 17)	Millennium Isle of Man Limited c/o D. M. Winterbotham Millennium House Victoria Road Douglas Isle of Man (Co. No. 098630C) (in respect of an Option Agreement dated 7 September 2018)



Land	Plot Ref	Description of		Category 1		Category 2
Plans Sheet No.		Land	Owners	Lessees or Tenants	Occupiers	
			Title: DY67646			
9	9/2	Temporary possession and use of land comprising approximately 47 square metres of shrubs and trees west of Alfreton Road (B6179)	Unregistered / Unknown  Derbyshire County Council County Hall Matlock DE4 3AG	-	Derbyshire County Council County Hall Matlock DE4 3AG  Derbyshire County Council County Hall Matlock DE4 3AG (in respect of Public Right of Way - Little Eaton FP 17)	-
9	9/3	Temporary possession and use of land comprising approximately 52,078 square metres of scrubland and trees west of Alfreton Road (B6179)	Dennis Hibbs Fontenay Old Hall Avenue Littleover Derby DE23 6EN  Rose Alice Horner Patterdale Old Hall Avenue Littleover Derby DE23 6EN	-	Derbyshire County Council Derbyshire County Council County Hall Matlock DE4 3AG (in respect of Public Right of Way - Little Eaton FP 17)	Millennium Isle of Man Limited c/o D. M. Winterbotham Millennium House Victoria Road Douglas Isle of Man (Co. No. 098630C) (in respect of an Option Agreement dated 7 September 2018)  Western Power Distribution (West MidlandsEast Midlands) Plc



Land	Plot Ref	Description of		Category 1		Category 2
Plans Sheet No.		Land	Owners	Lessees or Tenants	Occupiers	
			Patricia Hibbs 206 Crich Lane Belper Derbyshire DE46 1EP  Title: DY36046			Avonbank Feeder Road Bristol BS2 0TB (Co. No. 0360057402366923) (in respect of a high voltage electricity cable and associated apparatus)  Openreach Limited Kelvin House 123 Judd Street London United Kingdom WC1H 9NP (Co. No. 10690039) (in respect of an underground telecommunications cable and associated apparatus)
9	9/4	Temporary possession and use of land comprising approximately 756 square metres of highway (Alfreton Road B6179) and verge	Unregistered / Unknown  Derbyshire County Council County Hall Matlock DE4 3AG	-	Derbyshire County Council County Hall Matlock DE4 3AG	National Grid Gas Plc 1-3 Strand London WC2N 5EH (Co. No. 02006000) (in respect of a gas pipeline and associated apparatus)  Openreach Limited Kelvin House





Land	Plot Ref	Description of		Category 1		Category 2
Plans Sheet No.		Land	Owners	Lessees or Tenants	Occupiers	
9	9/5a	All interests in land comprising approximately 385 square	Highways England Company Limited Bridge House 1 Walnut Tree	-	Highways England Company Limited Bridge House 1 Walnut Tree Close	123 Judd Street London United Kingdom WC1H 9NP (Co. No. 10690039) (in respect of an underground telecommunications cable and associated apparatus) National Grid Gas Plc 1-3 Strand London WC2N 5EH
		metres of highway (Alfreton Road, B6179) and verge	Close Guildford Surrey GU1 4LZ		Guildford Surrey GU1 4LZ	(Co. No. 02006000) (in respect to a gas pipeline and associated apparatus)
9	9/5b	All interests in land comprising approximately 19,888 square metres of highway (A38), trees, embankment and verge	Highways England Company Limited Bridge House 1 Walnut Tree Close Guildford Surrey GU1 4LZ Title: DY97902	-	Highways England Company Limited Bridge House 1 Walnut Tree Close Guildford Surrey GU1 4LZ	Western Power Distribution (West Midlands East Midlands) Plc Avonbank Feeder Road Bristol BS2 0TB (Co. No. 0360057402366923) (in respect of a high voltage electricity cable and associated apparatus)



Land	Plot Ref	Description of		Category 1		Category 2
Plans Sheet No.		Land	Owners	Lessees or Tenants	Occupiers	
	9/5c	All interests in land comprising approximately 2,318 square metres of highway (A38), trees, embankment and verge	Highways England Company Limited Bridge House 1 Walnut Tree Close Guildford Surrey GU1 4LZ Title: DY99185	- I enants	Highways England Company Limited Bridge House 1 Walnut Tree Close Guildford Surrey GU1 4LZ	Sevem Trent Water Limited Sevem Trent Centre 2 St John's Street Coventry CV1 2LZ (Co. No. 02366686) (in respect of a water main and associated apparatus) Western Power Distribution (West Midlands East Midlands) Plc Avonbank Feeder Road Bristol BS2 0TB (Co. No. 0360057402366923) (in respect of a high voltage electricity cable and associated apparatus) Sevem Trent Water Limited
						Severn Trent Centre 2 St John's Street Coventry CV1 2LZ (Co. No. 02366686) (in respect of a water main and associated apparatus)
						Openreach Limited



Land	Plot Ref	Description of		Category 1		Category 2
Plans Sheet No.		Land	Owners	Lessees or Tenants	Occupiers	
9	9/6a	All interests in land comprising approximately 5,931 square metres of agricultural land and hedgerows at Moor Farm	George Joseph Godber, Ruth Marion Godber, Roger George Godber and Edward James Godber Moor Farm Main Road Morley Ilkeston Derbyshire DE7 6DF	-	George Joseph Godber, Ruth Marion Godber, Roger George Godber and Edward James Godber Moor Farm Main Road Morley Ilkeston Derbyshire DE7 6DF	Kelvin House 123 Judd Street London United Kingdom WC1H 9NP (Co. No. 10690039) (in respect of an underground telecommunications cable and associated apparatus) David Cox The White House Breadsall Priory Moor Road, Morley Derbyshire (in respect of rights to take water from a stream for the purpose of watering livestock dated 15 September 1995 registered under title DY126436)  National Westminster Bank Plc 135 Bishopsgate London EC2M 3UR (in respect of a charge relating to bank lending dated 8 July 2018 registered under title DY126436)  Western Power Distribution (West



Land	Plot Ref	Description of		Category 1		Category 2
Plans Sheet No.		Land	Owners	Lessees or Tenants	Occupiers	
9	9/6b	Temporary possession and use of land and acquisition of rights over land comprising approximately 6,872 square metres of agricultural land and hedgerows (Moor Farm)	George Joseph Godber, Ruth Marion Godber, Roger George Godber and Edward James Godber Moor Farm Main Road Morley Ilkeston Derbyshire DE7 6DF Title: DY126436	-	George Joseph Godber, Ruth Marion Godber, Roger George Godber and Edward James Godber Moor Farm Main Road Morley Ilkeston Derbyshire DE7 6DF	MidlandsEast Midlands) Plc Avonbank Feeder Road Bristol BS2 0TB (Co. No. 0360057402366923) (in respect of a high voltage electricity cable and associated electricity apparatus) David Cox The White House Breadsall Priory Moor Road Morley Derbyshire (in respect of rights to take water from a stream for the purpose of watering livestock dated 15 September 1995 registered under title DY126436)  National Westminster Bank Plc 135 Bishopsgate London EC2M 3UR (in respect of a charge relating to bank lending dated 8 July 2018 registered under title DY126436)





Land	Plot Ref	Description of		Category 1		Category 2
Plans Sheet No.		Land	Owners	Lessees or Tenants	Occupiers	
						Western Power Distribution (West Midlands East Midlands) Plc Avonbank Feeder Road Bristol BS2 0TB (Co. No. 0360057402366923) (in respect of a high voltage electricity cable and associated apparatus)
10	10/1a	All interests in land comprising approximately 1,939 square metres of the highway (southbound carriageway of the A38) and verge	Highways England Company Limited Bridge House 1 Walnut Tree Close Guildford Surrey GU1 4LZ Title: DY101500	-	Highways England Company Limited Bridge House 1 Walnut Tree Close Guildford Surrey GU1 4LZ	-
10	10/1b	All interests in land comprising approximately 701 square metres of highway (southbound carriageway of	Highways England Company Limited Bridge House 1 Walnut Tree Close Guildford Surrey GU1 4LZ.	-	Highways England Company Limited Bridge House 1 Walnut Tree Close Guildford Surrey GU1 4LZ	-



Land				Category 1		Category 2
Plans Sheet No.		Land	Owners	Lessees or Tenants	Occupiers	
		the A38) and verge	Title: DY53593			
10	10/1c	All interests in land comprising approximately 2,741 square metres of highway (southbound carriageway of the A38) and verge	Highways England Company Limited Bridge House 1 Walnut Tree Close Guildford Surrey GU1 4LZ Title: DY131183	-	Highways England Company Limited Bridge House 1 Walnut Tree Close Guildford Surrey GU1 4LZ	-



## PART 2 (Land outside the Development Consent Order Boundary): Names and addresses for service of each person within Category 3 that would or might make a relevant claim as defined by Section 57 of the 2008 Act.

## Name and Address For Service Of Each Person Within Category 3

Zoltan Sandor Szeki and Gabriella Borsos 123 Cheviot Street, Derby, DE22 3EZ

In respect of:

residential property at 123 Cheviot Street, Derby, DE22 3EZ contained within LR Title DY103518

Lester John Pendrey and Kazimiera Teodozija Pendrey

117 Cheviot Street, Derby, DE22 3EZ

In respect of:

residential property at 117 Cheviot Street, Derby, DE22 3EZ contained within LR Title DY369514

Peter John Ratcliffe and Tina Mary Ratcliffe

127 Cheviot Street, Derby, DE22 3EZ

In respect of:

residential property at 127 Cheviot Street, Derby, DE22 3EZ contained within LR Title DY26141

Thomas Edward Reeson and Audrey Joyce Reeson

125 Cheviot Street, Derby, DE22 3EZ

In respect of:

residential property at 125 Cheviot Street, Derby, DE22 3EZ contained within LR Title DY85323

Nigel Peter Small

119 Cheviot Street, Derby, DE22 3EZ

In respect of:

residential property at 119 Cheviot Street, Derby, DE22 3EZ contained within LR Title DY353953



## Name and Address For Service Of Each Person Within Category 3

Lynda Ann Tomkins

129 Cheviot Street, Derby, DE22 3EZ

In respect of:

residential property at 129 Cheviot Street, Derby, DE22 3EZ contained within LR Title DY92425

Kerrie Victoria Wilkinson and Matthew Wilkinson

109 Cheviot Street, Derby, DE22 3EZ

In respect of:

residential property at 109 Cheviot Street, Derby, DE22 3EZ contained within LR Title DY203805

Heather Kate Wroblewski

113 Cheviot Street, Derby, DE22 3EZ

In respect of:

residential property at 113 Cheviot Street, Derby, DE22 3EZ contained within LR Title DY27684



PART 3: Names and addresses of those persons whose entitlement to enjoy private easements or rights may be extinguished, suspended or interfered with

Land Plans Sheet No.	Plot Ref	Description of Land	Names Of All Those Entitled to Enjoy Easements Or Other Private Rights Over Land (Including Private Rights Of Navigation Over Water) Which It is Proposed shall Be Extinguished, Suspended Or Interfered With
1	1/1b	All interests in land comprising approximately 3,326 square metres of highway (A38) and verge	Western Power Distribution (West Midlands East Midlands) Plc Avonbank Feeder Road Bristol BS2 0TB (Co. No. 0360057402366923) (in respect of a high voltage electricity cable and associated apparatus)  Severn Trent Water Limited Severn Trent Centre 2 St John's Street Coventry CV1 2LZ (Co. No. 02366686) (in respect of a water main and associated apparatus)
1	1/1c	All interests in land comprising approximately 9,837 square metres of highway (A38) and verge	Western Power Distribution (West Midlands East Midlands) Plc Avonbank Feeder Road Bristol BS2 0TB (Co. No. 0360057402366923) (in respect of a high voltage electricity cable and associated apparatus)





Land Plans Sheet No.	Plot Ref	Description of Land	Names Of All Those Entitled to Enjoy Easements Or Other Private Rights Over Land (Including Private Rights Of Navigation Over Water) Which It is Proposed shall Be Extinguished, Suspended Or Interfered With
1	1/1d	All interests in land comprising approximately 4,247 square metres of highway (A38) and verge	Western Power Distribution (West Midlands East Midlands) Plc Avonbank Feeder Road Bristol BS2 0TB (Co. No. 0360057402366923) (in respect of a high voltage electricity cable and associated apparatus)  Severn Trent Water Limited Severn Trent Centre 2 St John's Street Coventry CV1 2LZ (Co. No. 02366686) (in respect of a water main and associated apparatus)
1	1/1e	All interests in land comprising approximately 528 square metres of scrubland, shrubs, trees and Bramble Brook, south of the A38	Derby Hospitals Foundation Trust London Road Derby DE1 2QY (in respect of a transfer of land under title number DY375132 containing covenants dated 31 March 2004)
1	1/1f	All interests in land comprising approximately 12,483 square metres of highway (A38) and verge	Western Power Distribution (West Midlands East Midlands) Plc Avonbank Feeder Road Bristol BS2 0TB (Co. No. 0360057402366923) (in respect of a high voltage electricity cable and associated apparatus)



Land Plans Sheet No.	Plot Ref	Description of Land	Names Of All Those Entitled to Enjoy Easements Or Other Private Rights Over Land (Including Private Rights Of Navigation Over Water) Which It is Proposed shall Be Extinguished, Suspended Or Interfered With
1	1/1g	All interests in land comprising approximately 3,503 square metres of highway (A38) and verge	Western Power Distribution (West Midlands East Midlands) Plc Avonbank Feeder Road Bristol BS2 0TB (Co. No. 0360057402366923) (in respect of a high voltage electricity cable and associated apparatus)
1	1/2	All interests in land comprising approximately 151 square metres of highway (A38) and verge over Bramble Brook	Western Power Distribution (West Midlands East Midlands) Plc Avonbank Feeder Road Bristol BS2 0TB (Co. No. 0360057402366923) (in respect of a high voltage electricity cable and associated apparatus)  Severn Trent Water Limited Severn Trent Centre 2 St John's Street Coventry CV1 2LZ (Co. No. 02366686) (in respect of a water main and associated apparatus)
1	1/3a	Temporary possession and use of land and acquisition of rights over land comprising approximately 360 square metres of scrubland, shrubs, trees and culvert (Bramble Brook) south of the A38	Homes England Arpley House 110 Birchwood Boulevard Birchwood Warrington WA3 7QH (in respect of a restriction on title dated 13 September 2013)



Land Plans Sheet No.	Plot Ref	Description of Land	Names Of All Those Entitled to Enjoy Easements Or Other Private Rights Over Land (Including Private Rights Of Navigation Over Water) Which It is Proposed shall Be Extinguished, Suspended Or Interfered With
1	1/3b	Temporary possession and use of land and acquisition of rights over land comprising approximately 15,439 square metres of scrubland, shrubs, trees and Bramble Brook, south of the A38	Western Power Distribution (West Midlands East Midlands) Plc Avonbank Feeder Road Bristol BS2 0TB (Co. No. 0360057402366923) (in respect of high voltage electricity cable and associated apparatus)  Homes England Arpley House 110 Birchwood Boulevard Birchwood Warrington WA3 7QH (in respect of a restriction on title dated 13 September 2013)
1	1/3c	Temporary possession and use of land comprising approximately 5,279 square metres of scrubland, shrubs and trees south of the A38	Western Power Distribution (West Midlands East Midlands) Plc Avonbank Feeder Road Bristol BS2 0TB (Co. No. 0360057402366923) (in respect of a high voltage electricity cable and associated apparatus)  Homes England Arpley House 110 Birchwood Boulevard Birchwood Warrington



Land Plans Sheet No.	Plot Ref	Description of Land	Names Of All Those Entitled to Enjoy Easements Or Other Private Rights Over Land (Including Private Rights Of Navigation Over Water) Which It is Proposed shall Be Extinguished, Suspended Or Interfered With
			WA3 7QH
1	1/4a	Temporary possession and use of land comprising approximately 74,908 square metres of parkland (Mackworth Park) and cycleway	(in respect of a restriction on title dated 13 September 2013)  Severn Trent Water Limited  Severn Trent Centre  2 St John's Street  Coventry  CV1 2LZ  (Co. No. 02366686)  (in respect of a water main and associated apparatus)
1	1/4b	Temporary possession and use of land and acquisition of rights over land comprising approximately 13,901 square metres of parkland and cycleway (Mackworth Park)	Western Power Distribution (West Midlands East Midlands) Plc Avonbank Feeder Road Bristol BS2 0TB (Co. No. 0360057402366923) (in respect of a high voltage electricity cable and associated apparatus)
2	2/1a	Temporary possession and use of land comprising approximately 112 square metres of parkland (Mackworth Park) and trees	Department for Health and Social Care 39 Victoria Street London SW1H 0EU (in respect of a conveyance with rights relating to access and passage at former Humbleton Farm dated 28 December 1951 registered under title DY116007)
2	2/1e	All interests in land comprising approximately 435 square metres of woodland and cycleway south of Greenwich Drive South and west of the A38 Kingsway roundabout	Western Power Distribution (West Midlands East Midlands) Plc Avonbank Feeder Road Bristol BS2 0TB (Co. No. 0360057402366923)





Land Plans Sheet No.	Plot Ref	Description of Land	Names Of All Those Entitled to Enjoy Easements Or Other Private Rights Over Land (Including Private Rights Of Navigation Over Water) Which It is Proposed shall Be Extinguished, Suspended Or Interfered With
2	2/1f	Temporary possession and use of land and acquisition of rights over land comprising approximately 2,839 square metres of parkland, footways and cycleways between Greenwich Drive South and the A38 northbound carriageway	(in respect of a high voltage electricity cable and associated apparatus)  Western Power Distribution (West Midlands East Midlands) Plc  Avonbank Feeder Road Bristol BS2 0TB (Co. No. 0360057402366923) (in respect of a high voltage electricity cable and associated apparatus)  GTC Utility Construction Limited Energy House Woolpit Business Park Woolpit Bury St Edmunds Suffolk IP30 9UP (Co. No. 06271552) (in respect of a high voltage electricity cable and associated apparatus)  Severn Trent Water Limited Severn Trent Centre 2 St John's Street Coventry CV1 2LZ (Co. No. 02366686) (in respect of a sewer and associated apparatus)  Openreach Limited Kelvin House



Land Plans Sheet No.	Plot Ref	Description of Land	Names Of All Those Entitled to Enjoy Easements Or Other Private Rights Over Land (Including Private Rights Of Navigation Over Water) Which It is Proposed shall Be Extinguished, Suspended Or Interfered With
			123 Judd Street London United Kingdom WC1H 9NP (Co. No. 10690039) (in respect of an underground telecommunications cable and associated apparatus)
2	2/1h	All interests in land comprising approximately 549 square metres of footways, cycleway and parkland between Greenwich Drive South and the A38 northbound carriageway	Western Power Distribution (West Midlands East Midlands) Plc Avonbank Feeder Road Bristol BS2 0TB (Co. No. 0360057402366923) (in respect of a high voltage electricity cable and associated apparatus)  GTC Utility Construction Limited Energy House Woolpit Business Park Woolpit Bury St Edmunds Suffolk IP30 9UP (Co. No. 06271552) (in respect of a high voltage electricity cable and associated apparatus)
2	2/1i	All interests in land comprising approximately 400 square metres of footway, trees and shrubs west of the A38 Kingsway roundabout	Western Power Distribution (West Midlands East Midlands) Plc Avonbank Feeder Road Bristol BS2 0TB (Co. No. 0360057402366923)



Land Plans Sheet No.	Plot Ref	Description of Land	Names Of All Those Entitled to Enjoy Easements Or Other Private Rights Over Land (Including Private Rights Of Navigation Over Water) Which It is Proposed shall Be Extinguished, Suspended Or Interfered With
			(in respect of a high voltage electricity cable and associated apparatus)  GTC Utility Construction Limited Energy House Woolpit Business Park Woolpit Bury St Edmunds Suffolk IP30 9UP (Co. No. 06271552) (in respect of a high voltage electricity cable and associated apparatus)  Severn Trent Water Limited Severn Trent Centre 2 St John's Street Coventry CV1 2LZ (Co. No. 02366686) (in respect of a sewer and associated apparatus)
2	2/1j	All interests in land comprising approximately 137 square metres of verge, scrubland, shrubs and trees (Kingsway roundabout A38)	Western Power Distribution (West Midlands East Midlands) Plc Avonbank Feeder Road Bristol BS2 0TB (Co. No. 0360057402366923) (in respect of a high voltage electricity cable and associated apparatus)



Land Plans Sheet No.	Plot Ref	Description of Land	Names Of All Those Entitled to Enjoy Easements Or Other Private Rights Over Land (Including Private Rights Of Navigation Over Water) Which It is Proposed shall Be Extinguished, Suspended Or Interfered With
2	2/1k	All interests in land comprising approximately 1,921 square metres of verge, footway, cycleway, scrubland, shrubs and trees (Kingsway roundabout A38)	Severn Trent Water Limited Severn Trent Centre 2 St John's Street Coventry CV1 2LZ (Co. No. 02366686) (in respect of a water main and associated apparatus)  Openreach Limited Kelvin House 123 Judd Street London United Kingdom WC1H 9NP (Co. No. 10690039) (in respect of an underground telecommunications cable and associated apparatus)  National Grid Gas Plc 1-3 Strand London WC2N 5EH (Co. No. 02006000) (in respect of a gas pipeline and associated apparatus)  Western Power Distribution (West-MidlandsEast Midlands) Plc Avonbank Feeder Road Bristol BS2 0TB (Co. No. 0360057402366923)



Land Plans Sheet No.	Plot Ref	Description of Land	Names Of All Those Entitled to Enjoy Easements Or Other Private Rights Over Land (Including Private Rights Of Navigation Over Water) Which It is Proposed shall Be Extinguished, Suspended Or Interfered With
2	2/11	All interests in land approximately 541 square metres of highway (westbound carriageway of A5111), verge, footway and cycleway	(in respect of a high voltage electricity cable and associated apparatus)  Severn Trent Water Limited Severn Trent Centre 2 St John's Street Coventry CV1 2LZ (Co. No. 0236686) (in respect of a sewer, water main and associated apparatus)  Openreach Limited Kelvin House 123 Judd Street London United Kingdom WC1H 9NP (Co. No. 10690039) (in respect of an underground telecommunications cable and associated apparatus)  National Grid Gas Plc 1-3 Strand London WC2N 5EH (Co. No. 02006000) (in respect of a gas pipeline and associated apparatus)  Western Power Distribution (West-Midlands East Midlands) Plc Avonbank Feeder Road Bristol



Land Plans Sheet No.	Plot Ref	Description of Land	Names Of All Those Entitled to Enjoy Easements Or Other Private Rights Over Land (Including Private Rights Of Navigation Over Water) Which It is Proposed shall Be Extinguished, Suspended Or Interfered With
2	2/1m	All interests in land comprising approximately 323 square metres of scrubland, footway, cycleway and trees east of A38 Kingsway roundabout	BS2 0TB (Co. No. 0360057402366923) (in respect of a high voltage electricity cable and associated apparatus)  Severn Trent Water Limited Severn Trent Centre 2 St John's Street Coventry CV1 2LZ (Co. No. 02366686) (in respect of a water main, sewer and associated apparatus)  Openreach Limited Kelvin House 123 Judd Street London United Kingdom WC1H 9NP (Co. No. 10690039) (in respect of an underground telecommunications cable and associated apparatus)  National Grid Gas Plc 1-3 Strand London WC2N 5EH (Co. No. 02006000) (in respect of a gas pipeline and associated apparatus)
			Western Power Distribution (West Midlands East Midlands) Plc Avonbank



Land Plans Sheet No.	Plot Ref	Description of Land	Names Of All Those Entitled to Enjoy Easements Or Other Private Rights Over Land (Including Private Rights Of Navigation Over Water) Which It is Proposed shall Be Extinguished, Suspended Or Interfered With
2	2/1n	Temporary possession and use of land comprising approximately 151 square metres of verge east of Kingsway Park Close	Feeder Road Bristol BS2 0TB (Co. No. 0360057402366923) (in respect of a high voltage electricity cable and associated apparatus)  Openreach Limited Kelvin House 123 Judd Street London United Kingdom WC1H 9NP (Co. No. 10690039) (in respect of an underground telecommunications cable and associated apparatus)  Severn Trent Water Limited Severn Trent Centre 2 St John's Street Coventry
2	2/10	Temporary possession and use of land and acquisition of rights over land comprising approximately 811 square metres of adopted highway (Lyttelton Street including junctions with Kingsway Park Close and Cheviot Street), cycleway and verge	CV1 2LZ (Co. No. 02366686) (in respect of a foul gravity sewer and associated apparatus)  National Grid Gas Plc 1-3 Strand London WC2N 5EH (Co. No. 02006000) (in respect of a gas pipeline and associated apparatus)  Western Power Distribution (West Midlands East Midlands) Plc



Land Plans Sheet No.	Plot Ref	Description of Land	Names Of All Those Entitled to Enjoy Easements Or Other Private Rights Over Land (Including Private Rights Of Navigation Over Water) Which It is Proposed shall Be Extinguished, Suspended Or Interfered With
			Avonbank Feeder Road Bristol BS2 0TB (Co. No. 0360057402366923) (in respect of a high voltage electricity cable and associated apparatus)  Severn Trent Water Limited Severn Trent Centre 2 St John's Street Coventry CV1 2LZ (Co. No. 02366686) (in respect of a water main, sewers and associated apparatus)
			Openreach Limited Kelvin House 123 Judd Street London United Kingdom WC1H 9NP (Co. No. 10690039) (in respect of an underground telecommunications cable and associated apparatus)  Virgin Media Limited Media House Bartley Wood Business Park Hook Hampshire





Land Plans Sheet No.	Plot Ref	Description of Land	Names Of All Those Entitled to Enjoy Easements Or Other Private Rights Over Land (Including Private Rights Of Navigation Over Water) Which It is Proposed shall Be Extinguished, Suspended Or Interfered With
2	2/1p	Temporary possession and use of land and acquisition of rights over land comprising approximately 774 square metres of adopted highway (Lyttelton Street), footway, cycleway and verge	RG27 9UP (Co. No. 02591237) (in respect of an underground telecommunications cable and associated apparatus)  CityFibre Limited 15 Bedford Street London England WC2E 9HE (Co no. 09759465) (in respect of telecommunications apparatus)  National Grid Gas Plc 1-3 Strand London WC2N 5EH (Co. No. 02006000) (in respect of a gas pipeline and associated apparatus)  Western Power Distribution (West Midlands East Midlands) Plc Avonbank Feeder Road Bristol BS2 0TB (Co. No. 0360057402366923) (in respect of a high voltage electricity cable and associated apparatus)  Severn Trent Water Limited Severn Trent Water Limited Severn Trent Centre 2 St John's Street



Land Plans Sheet No.	Plot Ref	Description of Land	Names Of All Those Entitled to Enjoy Easements Or Other Private Rights Over Land (Including Private Rights Of Navigation Over Water) Which It is Proposed shall Be Extinguished, Suspended Or Interfered With
			Coventry CV1 2LZ (Co. No. 02366686) (in respect of a water main, sewer and associated apparatus)
			Openreach Limited Kelvin House 123 Judd Street London United Kingdom WC1H 9NP (Co. No. 10690039) (in respect of an underground telecommunications cable and associated apparatus)
			Virgin Media Limited Media House Bartley Wood Business Park Hook Hampshire RG27 9UP (Co. No. 02591237) (in respect of an underground telecommunications cable and associated apparatus)
2	2/1q	All interests in land comprising approximately 1,760 square metres of A38 southbound carriageway, verge, footway, cycleway and central reserve	Severn Trent Water Limited Severn Trent Centre 2 St John's Street Coventry CV1 2LZ (Co. No. 02366686) (in respect of a sewer and associated apparatus)



Land Plans Sheet No.	Plot Ref	Description of Land	Names Of All Those Entitled to Enjoy Easements Or Other Private Rights Over Land (Including Private Rights Of Navigation Over Water) Which It is Proposed shall Be Extinguished, Suspended Or Interfered With
2 2	2/1r	Temporary possession and use of	Openreach Limited Kelvin House 123 Judd Street London United Kingdom WC1H 9NP (Co. No. 10690039) (in respect of an underground telecommunications cable and associated apparatus) National Grid Gas Plc
		land comprising approximately 1,159 square metres of highway (A38 northbound and southbound carriageways over Brackensdale Avenue) and cycleway	1-3 Strand London WC2N 5EH (Co. No. 02006000) (in respect of a gas pipeline and associated apparatus)  Western Power Distribution (West Midlands East Midlands) Plc Avonbank Feeder Road Bristol BS2 0TB (Co. No. 0360057402366923) (in respect of a high voltage electricity cable and associated apparatus)  Severn Trent Water Limited Severn Trent Centre 2 St John's Street



Land Plans Sheet No.	Plot Ref	Description of Land	Names Of All Those Entitled to Enjoy Easements Or Other Private Rights Over Land (Including Private Rights Of Navigation Over Water) Which It is Proposed shall Be Extinguished, Suspended Or Interfered With
			(Co. No. 02366686) (in respect of a water main, sewer and associated apparatus)
			Openreach Limited Kelvin House 123 Judd Street London United Kingdom WC1H 9NP (Co. No. 10690039) (in respect of an underground telecommunications cable and associated apparatus)
			Virgin Media Limited Media House Bartley Wood Business Park Hook Hampshire RG27 9UP (Co. No. 02591237) (in respect of an underground telecommunications cable and associated apparatus)
			CityFibre Limited 15 Bedford Street London England WC2E 9HE (Co No. 09759465) (in respect of telecommunications apparatus)



2	2/1s	Temporary possession and use of land comprising approximately 2,618 square metres of A38 northbound slip road, footway, grassland and trees (Brackensdale Avenue)	Western Power Distribution (West Midlands East Midlands) Plc Avonbank Feeder Road Bristol BS2 0TB (Co. No. 0360057402366923) (in respect of a high voltage electricity cable and associated apparatus)  Severn Trent Water Limited Severn Trent Centre 2 St John's Street Coventry CV1 2LZ (Co. No. 02366686) (in respect of a sewer and associated apparatus)  Openreach Limited Kelvin House 123 Judd Street London United Kingdom WC1H 9NP (Co. No. 10690039) (in respect of an underground telecommunications cable and associated apparatus)  Virgin Media Limited Media House Bartley Wood Business Park Hook Hampshire RG27 9UP (Co. No. 02591237) (in respect of an underground telecommunications cable and associated apparatus)
2	2/1v	All interests in land comprising	Western Power Distribution (West Midlands East Midlands) Plc



Land Plans Sheet No.	Plot Ref	Description of Land	Names Of All Those Entitled to Enjoy Easements Or Other Private Rights Over Land (Including Private Rights Of Navigation Over Water) Which It is Proposed shall Be Extinguished, Suspended Or Interfered With
		approximately 3,714 square metres of northbound and southbound highway (A38), scrubland and trees	Avonbank Feeder Road Bristol BS2 0TB (Co. No. 0360057402366923) (in respect of a high voltage electricity cable and associated apparatus)  Openreach Limited Kelvin House 123 Judd Street London United Kingdom WC1H 9NP (Co. No. 10690039) (in respect of an underground telecommunications cable and associated apparatus)
2	2/1w	All interests in land comprising approximately 505 square metres of verge and trees of the southbound A38 to the west of Kingsway	Western Power Distribution (West Midlands East Midlands) Plc Avonbank Feeder Road Bristol BS2 0TB (Co. No. 0360057402366923) (in respect of a high voltage electricity cable and associated apparatus)  Openreach Limited Kelvin House 123 Judd Street London United Kingdom WC1H 9NP



Land Plans Sheet No.	Plot Ref	Description of Land	Names Of All Those Entitled to Enjoy Easements Or Other Private Rights Over Land (Including Private Rights Of Navigation Over Water) Which It is Proposed shall Be Extinguished, Suspended Or Interfered With
			(Co. No. 10690039)
2	2/2a	All interests in land comprising approximately 77 square metres of verge (A38)	(in respect of an underground telecommunications cable and associated apparatus)  Western Power Distribution (West Midlands East Midlands) Plc  Avonbank  Feeder Road  Bristol  BS2 0TB (Co. No. 0360057402366923) (in respect of a high voltage electricity cable and associated apparatus)
2	2/2b	All interests in land comprising approximately 49,579 square metres of highway (A38 and Kingsway roundabout) together with scrubland, shrubs, Bramble Brook and trees between the carriageways and in the middle of the Kingsway roundabout	Western Power Distribution (West Midlands East Midlands) Plc Avonbank Feeder Road Bristol BS2 0TB (Co. No. 0360057402366923) (in respect of a high voltage electricity cable and associated apparatus)  GTC Utility Construction Limited Energy House Woolpit Business Park Woolpit Bury St Edmunds Suffolk IP30 9UP (Co. No. 06271552) (in respect of a high voltage electricity cable and associated apparatus)  Severn Trent Water Limited Severn Trent Centre



Land Plans Sheet No.	Plot Ref	Description of Land	Names Of All Those Entitled to Enjoy Easements Or Other Private Rights Over Land (Including Private Rights Of Navigation Over Water) Which It is Proposed shall Be Extinguished, Suspended Or Interfered With
			2 St John's Street Coventry CV1 2LZ (Co. No. 02366686) (in respect of a watercourse, sewer, water main and associated apparatus)
2	2/2c	All interests in land comprising approximately 5,578 square metres of highway (A38 and Kingsway roundabout) together with scrubland, shrubs, Bramble Brook and trees between the carriageways and in the middle of the Kingsway roundabout	GTC Utility Construction Limited Energy House Woolpit Business Park Woolpit Bury St Edmunds Suffolk IP30 9UP (Co. No. 06271552) (in respect of a high voltage electricity cable and associated apparatus)  Western Power Distribution (West Midlands East Midlands) Plc Avonbank Feeder Road Bristol BS2 0TB (Co. No. 0360057402366923) (in respect of a high voltage electricity cable and associated apparatus)  Severn Trent Water Limited Severn Trent Centre 2 St John's Street Coventry CV1 2LZ (Co. No. 02366686)



Land Plans Sheet No.	Plot Ref	Description of Land	Names Of All Those Entitled to Enjoy Easements Or Other Private Rights Over Land (Including Private Rights Of Navigation Over Water) Which It is Proposed shall Be Extinguished, Suspended Or Interfered With
			(in respect of a culverted watercourse, water main and associated apparatus)  Openreach Limited Kelvin House 123 Judd Street London United Kingdom WC1H 9NP (Co. No. 10690039) (in respect of an underground telecommunications cable and associated apparatus)  Virgin Media Limited Media House Bartley Wood Business Park Hook Hampshire RG27 9UP (Co. No. 02591237) (in respect of an underground telecommunications cable and associated apparatus)





Land Plans Sheet No.	Plot Ref	Description of Land	Names Of All Those Entitled to Enjoy Easements Or Other Private Rights Over Land (Including Private Rights Of Navigation Over Water) Which It is Proposed shall Be Extinguished, Suspended Or Interfered With
2	2/2d	All interests in land comprising approximately 5,106 square metres of highway (A5111), verge, trees and grassland	GTC Utility Construction Limited Energy House Woolpit Business Park Woolpit Bury St Edmunds Suffolk IP30 9UP (Co. No. 06271552) (in respect of a high voltage electricity cable and associated apparatus)  Openreach Limited Kelvin House 123 Judd Street London United Kingdom WC1H 9NP (Co. No. 10690039) (in respect of an underground telecommunications cable and associated apparatus)
2	2/2e	All interests in land comprising approximately 763 square metres of scrubland, footway, cycleway and trees (A38 Kingsway roundabout)	Western Power Distribution (West Midlands East Midlands) Plc Avonbank Feeder Road Bristol BS2 0TB (Co. No. 0360057402366923) (in respect of a high voltage electricity cable and associated apparatus)  National Grid Gas Plc 1-3 Strand London



Land Plans Sheet No.	Plot Ref	Description of Land	Names Of All Those Entitled to Enjoy Easements Or Other Private Rights Over Land (Including Private Rights Of Navigation Over Water) Which It is Proposed shall Be Extinguished, Suspended Or Interfered With
			WC2N 5EH (Co. No. 02006000) (in respect of a gas pipeline and associated apparatus)  Severn Trent Water Limited Severn Trent Centre 2 St John's Street Coventry CV1 2LZ (Co. No. 02366686) (in respect of a culverted watercourse, water main and associated apparatus)  Openreach Limited Kelvin House 123 Judd Street London United Kingdom WC1H 9NP (Co. No. 10690039) (in respect of an underground telecommunications cable and associated apparatus)
2	2/2f	All interests in land comprising approximately 22,457 square metres of public highway (A38 and Kingsway roundabout) together with scrubland, shrubs and trees between the carriageways and in the middle of the Kingsway roundabout	GTC Utility Construction Limited Energy House Woolpit Business Park Woolpit Bury St Edmunds Suffolk IP30 9UP (Co. No. 06271552) (in respect of a high voltage electricity cable and associated apparatus)



Land Plot Plans Ref Sheet No.	Description of Land	Names Of All Those Entitled to Enjoy Easements Or Other Private Rights Over Land (Including Private Rights Of Navigation Over Water) Which It is Proposed shall Be Extinguished, Suspended Or Interfered With
		Western Power Distribution (West Midlands East Midlands) Plc Avonbank Feeder Road Bristol BS2 0TB (Co. No. 0360057402366923) (in respect of a high voltage electricity cable and associated apparatus)  Severn Trent Water Limited Severn Trent Centre 2 St John's Street Coventry CV1 2LZ (Co. No. 02366686) (in respect of a sewer and associated apparatus)  Openreach Limited Kelvin House 123 Judd Street London Unite2/2fd Kingdom WC1H 9NP (Co. No. 10690039) (in respect of an underground telecommunications cable and associated apparatus)  Virgin Media Limited Media House Bartley Wood Business Park



Land Plans Sheet No.	Plot Ref	Description of Land	Names Of All Those Entitled to Enjoy Easements Or Other Private Rights Over Land (Including Private Rights Of Navigation Over Water) Which It is Proposed shall Be Extinguished, Suspended Or Interfered With
2	2/2g	All interests in land comprising approximately 54 square metres of scrubland and trees east of the southbound A38 carriageway	Hook Hampshire RG27 9UP (Co. No. 02591237) (in respect of an underground telecommunications cable and associated apparatus)  Hutchison 3G UK Limited Star House 20 Grenfell Road Maidenhead Berkshire SL6 1EH (Co. No. 03918124) (in respect of a telecommunications mast and associated apparatus)  Severn Trent Water Limited Severn Trent Centre 2 St John's Street Coventry CV1 2LZ (Co. No. 02366686) (in respect of a foul gravity sewer and associated apparatus)  Openreach Limited Kelvin House 123 Judd Street London United Kingdom WC1H 9NP



Land Plans Sheet No.	Plot Ref	Description of Land	Names Of All Those Entitled to Enjoy Easements Or Other Private Rights Over Land (Including Private Rights Of Navigation Over Water) Which It is Proposed shall Be Extinguished, Suspended Or Interfered With
			(Co. No. 10690039) (in respect of an underground telecommunications cable and associated apparatus)
2	2/2h	All interests in land comprising approximately 682 square metres of scrubland and trees east of the southbound A38 carriageway	National Grid Gas Plc  1-3 Strand London WC2N 5EH (Co. No. 02006000) (in respect of a gas pipeline and associated apparatus)  Western Power Distribution (West Midlands East Midlands) Plc Avonbank Feeder Road Bristol BS2 0TB (Co. No. 0360057402366923) (in respect of a high voltage electricity cable and associated apparatus)  Severn Trent Water Limited Severn Trent Centre 2 St John's Street Coventry CV1 2LZ (Co. No. 02366686) (in respect of a foul gravity sewer, water main and associated apparatus)  Openreach Limited Kelvin House 123 Judd Street London



Land Plans Sheet No.	Plot Ref	Description of Land	Names Of All Those Entitled to Enjoy Easements Or Other Private Rights Over Land (Including Private Rights Of Navigation Over Water) Which It is Proposed shall Be Extinguished, Suspended Or Interfered With
2	2/2i	All interests in land comprising approximately 12 square metres of footway (Lyttelton Street)	United Kingdom WC1H 9NP (Co. No. 10690039) (in respect of an underground telecommunications cable and associated apparatus)  Hutchison 3G UK Limited Star House 20 Grenfell Road Maidenhead Berkshire SL6 1EH (Co. No. 03918124) (in respect of a telecommunications mast and associated apparatus)  National Grid Gas Plc 1-3 Strand London WC2N 5EH (Co. No. 02006000) (in respect of a gas pipeline and associated apparatus)  Western Power Distribution (West Midlands East Midlands) Plc Avonbank Feeder Road Bristol BS2 0TB (Co. No. 0360057402366923) (in respect of a high voltage electricity cable and associated apparatus)



Land Plans Sheet No.	Plot Ref	Description of Land	Names Of All Those Entitled to Enjoy Easements Or Other Private Rights Over Land (Including Private Rights Of Navigation Over Water) Which It is Proposed shall Be Extinguished, Suspended Or Interfered With
			Openreach Limited Kelvin House 123 Judd Street London United Kingdom WC1H 9NP (Co. No. 10690039) (in respect of an underground telecommunications cable and associated apparatus)  Virgin Media Limited Media House Bartley Wood Business Park Hook Hampshire RG27 9UP (Co. No. 02591237) (in respect of an underground telecommunications cable and associated apparatus)
2	2/2j	All interests in land comprising approximately 37 square metres of footway (Lyttelton Street)	National Grid Gas Plc 1-3 Strand London WC2N 5EH (Co. No. 02006000) (in respect of a gas pipeline and associated apparatus)  Western Power Distribution (West Midlands East Midlands) Plc Avonbank Feeder Road Bristol BS2 0TB

Land Plans Sheet No.	Plot Ref	Description of Land	Names Of All Those Entitled to Enjoy Easements Or Other Private Rights Over Land (Including Private Rights Of Navigation Over Water) Which It is Proposed shall Be Extinguished, Suspended Or Interfered With
			(Co. No. <del>03600574</del> 02366923)
			(in respect of a high voltage electricity cable and associated apparatus)
			Severn Trent Water Limited
			Severn Trent Centre
			2 St John's Street
			Coventry
			CV1 2LZ (Co. No. 02366686)
			(in respect of a water main and associated apparatus)
			(in respect of a water main and associated apparatus)
			Openreach Limited
			Kelvin House
			123 Judd Street
			London
			United Kingdom WC1H 9NP
			(Co. No. 10690039)
			(in respect of an underground telecommunications cable and associated apparatus)
			(in respect of an analogicana tolecommunications subto and accordated apparatus)
			Virgin Media Limited
			Media House
			Bartley Wood Business Park
			Hook
			Hampshire
			RG27 9UP (Co. No. 02591237)
			(in respect of an underground telecommunications cable and associated apparatus)



Land Plans Sheet No.	Plot Ref	Description of Land	Names Of All Those Entitled to Enjoy Easements Or Other Private Rights Over Land (Including Private Rights Of Navigation Over Water) Which It is Proposed shall Be Extinguished, Suspended Or Interfered With
2	2/2k	All interests in land comprising approximately 42 square metres of adopted highway (Lyttelton Street) footway, cycleway and verge	Severn Trent Water Limited Severn Trent Centre 2 St John's Street Coventry CV1 2LZ (Co. No. 02366686) (in respect of a water main and associated apparatus)
2	2/21	All interests in land comprising approximately 309 square metres of adopted highway (Lyttelton Street), verge, cycleway and trees	National Grid Gas Plc  1-3 Strand London WC2N 5EH (Co. No. 02006000) (in respect of a gas pipeline and associated apparatus)  Western Power Distribution (West Midlands East Midlands) Plc Avonbank Feeder Road Bristol BS2 0TB (Co. No. 0360057402366923) (in respect of a high voltage electricity cable and associated apparatus)  Severn Trent Water Limited Severn Trent Centre 2 St John's Street Coventry CV1 2LZ (Co. No. 02366686)



 Plot Ref	Description of Land	Names Of All Those Entitled to Enjoy Easements Or Other Private Rights Over Land (Including Private Rights Of Navigation Over Water) Which It is Proposed shall Be Extinguished, Suspended Or Interfered With
		(in respect of a water main, sewer and associated apparatus)  Openreach Limited Kelvin House 123 Judd Street London United Kingdom WC1H 9NP (Co. No. 10690039) (in respect of an underground telecommunications cable and associated apparatus)  Virgin Media Limited Media House Bartley Wood Business Park Hook Hampshire RG27 9UP (Co. No. 02591237) (in respect of an underground telecommunications cable and associated apparatus)  CityFibre Limited 15 Bedford Street London England WC2E 9HE (Co. No. 09759465) (in respect of telecommunications apparatus)



2	2/2m	All interests in land comprising approximately 413 square metres of scrubland, footway, cycleway and trees to the east of the A38	National Grid Gas Plc 1-3 Strand London WC2N 5EH (Co. No. 02006000) (in respect of a gas pipeline and associated apparatus)
			Western Power Distribution (West-Midlands East Midlands) Plc Avonbank Feeder Road Bristol BS2 0TB (Co. No. 0360057402366923) (in respect of a high voltage electricity cable and associated apparatus)  Severn Trent Water Limited Severn Trent Centre 2 St John's Street Coventry CV1 2LZ (Co. No. 02366686) (in respect of a sewer, water mains and associated apparatus)  Openreach Limited Kelvin House 123 Judd Street London United Kingdom WC1H 9NP (Co. No. 10690039)
			(in respect of an underground telecommunications cable and associated apparatus)



Land Plans Sheet No.	Plot Ref	Description of Land	Names Of All Those Entitled to Enjoy Easements Or Other Private Rights Over Land (Including Private Rights Of Navigation Over Water) Which It is Proposed shall Be Extinguished, Suspended Or Interfered With
2	2/2n	All interests in land comprising approximately 393 square metres of scrubland, footway, cycleway and trees to the east of the A38	Western Power Distribution (West Midlands East Midlands) Plc Avonbank Feeder Road Bristol BS2 0TB (Co. No. 0360057402366923) (in respect of a high voltage electricity cable and associated apparatus)  Openreach Limited Kelvin House 123 Judd Street London United Kingdom WC1H 9NP (Co. No. 10690039) (in respect of an underground telecommunications cable and associated apparatus)
2	2/20	All interests in land comprising approximately 311 square metres of adopted highway (Brackensdale Avenue) and cycleway	National Grid Gas Plc  1-3 Strand London WC2N 5EH (Co. No. 02006000) (in respect of a gas pipeline and associated apparatus)  Western Power Distribution (West Midlands East Midlands) Plc Avonbank Feeder Road Bristol BS2 0TB



Land Plans Sheet No.	Plot Ref	Description of Land	Names Of All Those Entitled to Enjoy Easements Or Other Private Rights Over Land (Including Private Rights Of Navigation Over Water) Which It is Proposed shall Be Extinguished, Suspended Or Interfered With
			(Co. No. 0360057402366923) (in respect of a high voltage electricity cable and associated apparatus)  Severn Trent Water Limited Severn Trent Centre 2 St John's Street Coventry CV1 2LZ (Co. No. 02366686) (in respect of a water main, sewer and associated apparatus)  Virgin Media Limited Media House Bartley Wood Business Park Hook Hampshire RG27 9UP (Co. No. 02591237) (in respect of an underground telecommunications cable and associated apparatus)  CityFibre Limited 15 Bedford Street London England WC2E 9HE (Co No. 09759465) (in respect of telecommunications apparatus)
2	2/2p	All interests in land comprising approximately 211 square metres	Severn Trent Water Limited Severn Trent Centre



Land Plans Sheet No.	Plot Ref	Description of Land	Names Of All Those Entitled to Enjoy Easements Or Other Private Rights Over Land (Including Private Rights Of Navigation Over Water) Which It is Proposed shall Be Extinguished, Suspended Or Interfered With
		of a38 northbound carriageway slip road, footways, grassland and trees (Brackensdale Avenue)	2 St John's Street Coventry CV1 2LZ (Co. No. 02366686) (in respect of a sewer and associated apparatus)
2	2/2q	All interests in land comprising approximately 1,375 square metres of A38 northbound slip road, footways, grassland and trees (Brackensdale Avenue)	Openreach Limited Kelvin House 123 Judd Street London United Kingdom WC1H 9NP (Co. No. 10690039) (in respect of an underground telecommunications cable and associated apparatus)  Virgin Media Limited Media House Bartley Wood Business Park Hook Hampshire RG27 9UP (Co. No. 02591237) (in respect of underground telecommunications cable and associated apparatus)



Land Plans Sheet No.	Plot Ref	Description of Land	Names Of All Those Entitled to Enjoy Easements Or Other Private Rights Over Land (Including Private Rights Of Navigation Over Water) Which It is Proposed shall Be Extinguished, Suspended Or Interfered With
2	2/2r	All interests in land comprising approximately 434 square metres of grassland and trees (Brackensdale Avenue)	Western Power Distribution (West Midlands East Midlands) Plc Avonbank Feeder Road Bristol BS2 0TB (Co. No. 0360057402366923) (in respect of a high voltage electricity cable and associated apparatus)
2	2/2s	All interests in land comprising approximately 439 square metres of northbound A38 slip road and verge (Brackensdale Avenue)	Western Power Distribution (West Midlands East Midlands) Plc Avonbank Feeder Road Bristol BS2 0TB (Co. No. 0360057402366923) (in respect of a high voltage electricity cable and associated apparatus)  Openreach Limited Kelvin House 123 Judd Street London United Kingdom WC1H 9NP (Co. No. 10690039) (in respect of an underground telecommunications cable and associated apparatus)
2	2/2t	All interests in land comprising approximately 3,397 square metres of northbound highway (A38), scrubland and trees	Western Power Distribution (West Midlands East Midlands) Plc Avonbank Feeder Road Bristol BS2 0TB (Co. No. 0360057402366923)



Land Plans Sheet No.	Plot Ref	Description of Land	Names Of All Those Entitled to Enjoy Easements Or Other Private Rights Over Land (Including Private Rights Of Navigation Over Water) Which It is Proposed shall Be Extinguished, Suspended Or Interfered With
2	2/2u	All interests in land comprising approximately 872 square metres of grassland and trees between the southbound A38 carriageway and Kingsway	(in respect of a high voltage electricity cable and associated apparatus)  Openreach Limited Kelvin House 123 Judd Street London United Kingdom WC1H 9NP (Co. No. 10690039) (in respect of an underground telecommunications cable and associated apparatus) Western Power Distribution (West-MidlandsEast Midlands) Plc Avonbank Feeder Road Bristol BS2 0TB (Co. No. 0360057402366923) (in respect of a high voltage electricity cable and associated apparatus)  Severn Trent Water Limited Severn Trent Centre 2 St John's Street Coventry CV1 2LZ (Co. No. 02366686) (in respect of a sewer and associated apparatus)  Openreach Limited Kelvin House 123 Judd Street



Land Plans Sheet No.	Plot Ref	Description of Land	Names Of All Those Entitled to Enjoy Easements Or Other Private Rights Over Land (Including Private Rights Of Navigation Over Water) Which It is Proposed shall Be Extinguished, Suspended Or Interfered With
			London United Kingdom WC1H 9NP (Co. No. 10690039) (in respect of an underground telecommunications cable and associated apparatus)
2	2/3	Temporary possession and use of land comprising approximately 14,766 square metres of grassland, shrubs and trees south of Kingsway roundabout	Derbyshire Healthcare NHS Foundation Trust Trust HQ Ashbourne Centre Kingsway Hospital Kingsway Derby DE2 3LZ (in respect of a deed of release and grant with rights dated 13 September 2013 registered under title DY272875)  Kier Community Living Arpley House 110 Birchwood Boulevard Birchwood Warrington WA3 7QH (in respect of a deed of release and grant with rights dated 13.09.2013, registered under title DY272875)  Openreach Limited Kelvin House 123 Judd Street London United Kingdom



Land Plans Sheet No.	Plot Ref	Description of Land	Names Of All Those Entitled to Enjoy Easements Or Other Private Rights Over Land (Including Private Rights Of Navigation Over Water) Which It is Proposed shall Be Extinguished, Suspended Or Interfered With
			WC1H 9NP
			(Co. No. 10690039) (in respect of an underground telecommunications cable and associated apparatus)
2	2/7a	Temporary possession and use of land and acquisition of rights over	Western Power Distribution (West Midlands East Midlands) Plc Avonbank
		land comprising 482 square	Feeder Road
		metres of woodland south of	Bristol
		Greenwich Drive South and west of the A38 Kingsway roundabout	BS2 0TB (Co. No. 0360057402366923) (in respect of a high voltage electricity cable and associated apparatus)
2	2/7b	All interests in land comprising approximately 837 square metres of woodland and cycleway south of Greenwich Drive South and	Western Power Distribution (West Midlands East Midlands) Plc Avonbank Feeder Road Bristol
		west of the A38 Kingsway roundabout	BS2 0TB (Co. No. 0360057402366923) (in respect of high voltage electricity cable and associated apparatus)
2	2/9	Temporary possession and use of land and acquisition of rights over land comprising approximately 18 square metres of footway, parkland and woodland south of	Western Power Distribution (West Midlands East Midlands) Plc Avonbank Feeder Road Bristol BS2 0TB
		Greenwich Drive South	(Co. No. 0360057402366923) (in respect of high voltage electricity cable and associated apparatus)





Land Plans Sheet No.	Plot Ref	Description of Land	Names Of All Those Entitled to Enjoy Easements Or Other Private Rights Over Land (Including Private Rights Of Navigation Over Water) Which It is Proposed shall Be Extinguished, Suspended Or Interfered With
2	2/10	All interests in land comprising approximately 337 square metres of footway, parkland, cycleway and woodland south of Greenwich Drive South and west of the A38 Kingsway roundabout	Western Power Distribution (West Midlands East Midlands) Plc Avonbank Feeder Road Bristol BS2 0TB (Co. No. 0360057402366923) (in respect of high voltage electricity cable and associated apparatus)
2	2/11	All interests in land comprising approximately 210 square metres of verge, scrubland, shrubs and trees (Kingsway roundabout A38)	National Grid Gas Plc  1-3 Strand London WC2N 5EH (Co. No. 02006000) (in respect of a gas pipeline and associated apparatus)  Severn Trent Water Limited Severn Trent Centre 2 St John's Street Coventry CV1 2LZ (Co. No. 02366686) (in respect of a sewer and associated apparatus)
2	2/12	All interests in land comprising approximately 4,833 square metres of highway (A5111), footway, cycleway, shrubs, trees and verge	GTC Utility Construction Limited Energy House Woolpit Business Park Woolpit Bury St Edmunds Suffolk IP30 9UP (Co. No. 06271552)



Land Plans Sheet No.	Plot Ref	Description of Land	Names Of All Those Entitled to Enjoy Easements Or Other Private Rights Over Land (Including Private Rights Of Navigation Over Water) Which It is Proposed shall Be Extinguished, Suspended Or Interfered With
			(in respect of a high voltage electricity cable and associated apparatus)  National Grid Gas Plc 1-3 Strand London WC2N 5EH (Co. No. 02006000) (in respect of a gas pipeline and associated apparatus)  Western Power Distribution (West Midlands East Midlands) Plc Avonbank Feeder Road Bristol BS2 0TB (Co. No. 0360057402366923) (in respect of a high voltage electricity cable and associated apparatus)  Severn Trent Water Limited Severn Trent Centre 2 St John's Street Coventry CV1 2LZ (Co. No. 02366686) (in respect of a water main, sewer and associated apparatus)  Openreach Limited Kelvin House 123 Judd Street London



Land Plans Sheet No.	Plot Ref	Description of Land	Names Of All Those Entitled to Enjoy Easements Or Other Private Rights Over Land (Including Private Rights Of Navigation Over Water) Which It is Proposed shall Be Extinguished, Suspended Or Interfered With
			United Kingdom WC1H 9NP (Co. No. 10690039) (in respect of an underground telecommunications cable and associated apparatus)
2	2/13a	Temporary possession and use of land and acquisition of rights over land comprising approximately 2,043 square metres of grassland, footway and trees (Kingsway Retail Park)	Western Power Distribution (West Midlands East Midlands) Plc Avonbank Feeder Road Bristol BS2 0TB (Co. No. 0360057402366923) (in respect of a high voltage electricity cable and associated apparatus)
2	2/13b	All interests in land comprising approximately 3,788 square metres of grassland, footway and trees (Kingsway Retail Park)	Western Power Distribution (West Midlands East Midlands) Plc Avonbank Feeder Road Bristol BS2 0TB (Co. No. 0360057402366923) (in respect of a high voltage electricity cable and associated apparatus)
2	2/13c	Temporary possession and use of land comprising approximately 947 square metres of grassland and trees (A38 Kingsway roundabout)	Western Power Distribution (West Midlands East Midlands) Plc Avonbank Feeder Road Bristol BS2 0TB (Co. No. 0360057402366923) (in respect of a high voltage electricity cable and associated apparatus)



Land Plans Sheet No.	Plot Ref	Description of Land	Names Of All Those Entitled to Enjoy Easements Or Other Private Rights Over Land (Including Private Rights Of Navigation Over Water) Which It is Proposed shall Be Extinguished, Suspended Or Interfered With
2	2/14	All interests in land comprising approximately 40 square metres of trees and shrubs south of Unit B2, Kingsway Industrial Park	Western Power Distribution (West Midlands East Midlands) Plc Avonbank Feeder Road Bristol BS2 0TB (Co. No. 0360057402366923) (in respect of a high voltage electricity cable and associated apparatus)
2	2/15	All interests in land comprising approximately 15 square metres of highway (Kingsway Park Close), verge, trees and shrubs	Western Power Distribution (West Midlands East Midlands) Plc Avonbank Feeder Road Bristol BS2 0TB (Co. No. 0360057402366923) (in respect of a high voltage electricity cable and associated apparatus)
2	2/18	All interests in land comprising approximately 287 square metres of carpark, trees and shrubs south of Unit B2, Kingsway Industrial Park	Cambridge & Counties Bank Limited Charnwood Court 5B New Walk Leicester Leicestershire LE1 6TE (in respect of a charge that requires no disposition of registered estate without written consent, registered under title DY352320)  National Grid Gas Plc 1-3 Strand London WC2N 5EH (Co. No. 02006000) (in respect of a gas pipeline and associated apparatus)



Land Plans Sheet No.	Plot Ref	Description of Land	Names Of All Those Entitled to Enjoy Easements Or Other Private Rights Over Land (Including Private Rights Of Navigation Over Water) Which It is Proposed shall Be Extinguished, Suspended Or Interfered With
2	2/19a	Temporary possession and use of land and acquisition of rights over land comprising approximately 870 square metres of highway (Kingsway Park Close) and verge	Severn Trent Water Limited Severn Trent Centre 2 St John's Street Coventry CV1 2LZ (Co. No. 02366686) (in respect of a culverted watercourse)  Openreach Limited Kelvin House 123 Judd Street London United Kingdom WC1H 9NP (Co. No. 10690039) (in respect of an underground telecommunications cable and associated apparatus)  National Grid Gas Plc 1-3 Strand London WC2N 5EH (Co. No. 02006000) (in respect of a gas pipeline and associated apparatus)  Western Power Distribution (West Midlands East Midlands) Plc Avonbank Feeder Road Bristol BS2 0TB



Land Plans Sheet No.	Plot Ref	Description of Land	Names Of All Those Entitled to Enjoy Easements Or Other Private Rights Over Land (Including Private Rights Of Navigation Over Water) Which It is Proposed shall Be Extinguished, Suspended Or Interfered With
2	2/19b	Temporary possession and use of land and acquisition of rights over land comprising approximately 2,136 square metres of highway (northbound carriageway of Kingsway Park Close)	(Co. No. 0360057402366923) (in respect of a high voltage electricity cable and associated apparatus)  Openreach Limited Kelvin House 123 Judd Street London United Kingdom WC1H 9NP (Co. No. 10690039) (in respect of an underground telecommunications cable and associated apparatus)  Severn Trent Water Limited Severn Trent Centre 2 St John's Street Coventry CV1 2LZ (Co. No. 0236686) (in respect of a deed of grant with pipeline and inspection rights dated 28 December 1988 and in respect of a water main, sewer and associated apparatus)  Severn Trent Centre 2 St John's Street Coventry CV1 2LZ (in relation to a deed of grant granting rights for pipes and inspection dated 28 December 1988)
			National Grid Gas Plc 1-3 Strand



Land Plans Sheet No.	Plot Ref	Description of Land	Names Of All Those Entitled to Enjoy Easements Or Other Private Rights Over Land (Including Private Rights Of Navigation Over Water) Which It is Proposed shall Be Extinguished, Suspended Or Interfered With
			London WC2N 5EH (Co. No. 02006000) (in respect of a gas pipeline and associated apparatus)
			Western Power Distribution (West Midlands East Midlands) Plc Avonbank Feeder Road Bristol BS2 0TB (Co. No. 0360057402366923) (in respect of a high voltage electricity cable and associated apparatus)
			Severn Trent Water Limited Severn Trent Centre 2 St John's Street Coventry CV1 2LZ (Co. No. 02366686) (in respect of a water main, sewer and associated apparatus)
			Openreach Limited Kelvin House 123 Judd Street London United Kingdom WC1H 9NP (Co. No. 10690039) (in respect of an underground telecommunications cable and associated apparatus)



Land Plans Sheet No.	Plot Ref	Description of Land	Names Of All Those Entitled to Enjoy Easements Or Other Private Rights Over Land (Including Private Rights Of Navigation Over Water) Which It is Proposed shall Be Extinguished, Suspended Or Interfered With
2	2/19c	All interests in land comprising approximately 112 square metres of footway and amenity land (Kingsway Park Close)	E.ON UK Plc Westwood Way Westwood Business Park Coventry CV4 8LG (in respect of a transfer of the site of an electricity substation dated 20 July 1982 registered under title DY291353)  National Grid Gas Plc 1-3 Strand London WC2N 5EH (Co. No. 02006000) (in respect of a gas pipeline and associated apparatus)  Western Power Distribution (West Midlands East Midlands) Plc Avonbank Feeder Road Bristol BS2 0TB (Co. No. 0360057402366923) (in respect of a high voltage electricity cable and associated apparatus)  Openreach Limited Kelvin House 123 Judd Street London United Kingdom WC1H 9NP





Land Plans Sheet No.	Plot Ref	Description of Land	Names Of All Those Entitled to Enjoy Easements Or Other Private Rights Over Land (Including Private Rights Of Navigation Over Water) Which It is Proposed shall Be Extinguished, Suspended Or Interfered With
2	2/20	All interests in land comprising approximately 6,682 square metres of scrubland, cycleway, footways and trees to the east of the A38	(Co. No. 10690039) (in respect of an underground telecommunications cable and associated apparatus)  Severn Trent Water Limited Severn Trent Centre 2 St John's Street Coventry CV1 2LZ (Co. No. 02366686) (in respect of a deed of grant with pipeline and inspection rights dated 28 December 1988 and in respect of a water main, sewer and associated apparatus)  Western Power Distribution (West Midlands East Midlands) Plc Avonbank Feeder Road Bristol BS2 0TB (Co. No. 0360057402366923) (in respect of a high voltage electricity cable and associated apparatus)  National Grid Gas Plc 1-3 Strand London WC2N 5EH (Co. No. 02006000) (in respect to a gas pipeline and associated apparatus)  Severn Trent Water Limited Severn Trent Centre 2 St John's Street



Land Plans Sheet No.	Plot Ref	Description of Land	Names Of All Those Entitled to Enjoy Easements Or Other Private Rights Over Land (Including Private Rights Of Navigation Over Water) Which It is Proposed shall Be Extinguished, Suspended Or Interfered With
			Coventry CV1 2LZ (Co. No. 02366686) (in respect of a culverted watercourse, water main and associated apparatus)  Openreach Limited Kelvin House 123 Judd Street London
			United Kingdom WC1H 9NP (Co. No. 10690039) (in respect of an underground telecommunications cable and associated apparatus)  Hutchison 3G UK Limited
			Star House 20 Grenfell Road Maidenhead Berkshire SL6 1EH
			(Co. No. 03918124) (in respect of a telecommunications mast and associated apparatus)
2	2/21	All interests in land comprising approximately 4,045 square metres of highway (A38 southbound carriageway) together with scrubland, shrubs and trees between the	Severn Trent Water Limited Severn Trent Centre 2 St John's Street Coventry CV1 2LZ (Co. No. 02366686)
1		carriageways	(in respect of a culverted watercourse, sewer and associated apparatus)



Land Plans Sheet No.	Plot Ref	Description of Land	Names Of All Those Entitled to Enjoy Easements Or Other Private Rights Over Land (Including Private Rights Of Navigation Over Water) Which It is Proposed shall Be Extinguished, Suspended Or Interfered With
			Openreach Limited Kelvin House 123 Judd Street London United Kingdom WC1H 9NP (Co. No. 10690039) (in respect of an underground telecommunications cable and associated apparatus)
3	3/1c	Temporary possession and use of land comprising approximately 6 square metres of footway (Greenwich Drive North)	Severn Trent Water Limited Severn Trent Centre 2 St John's Street Coventry CV1 2LZ (Co. No. 02366686) (in respect of a foul gravity sewer and associated apparatus)
3	3/1d	Temporary possession and use of land comprising approximately 2,214 square metres of highway (Greenwich Drive North), footway, verge, grassland and trees	National Grid Gas Plc  1-3 Strand London WC2N 5EH (Co. No. 02006000) (in respect of a gas pipeline and associated apparatus)  Western Power Distribution (West Midlands East Midlands) Plc Avonbank Feeder Road Bristol BS2 0TB



Land Plans Sheet No.	Plot Ref	Description of Land	Names Of All Those Entitled to Enjoy Easements Or Other Private Rights Over Land (Including Private Rights Of Navigation Over Water) Which It is Proposed shall Be Extinguished, Suspended Or Interfered With
			(Co. No. 0360057402366923) (in respect of a high voltage electricity cable and associated apparatus)
			Severn Trent Water Limited Severn Trent Centre 2 St John's Street Coventry CV1 2LZ (Co. No. 02366686) (in respect of a water main, sewer and associated apparatus)
			Openreach Limited Kelvin House 123 Judd Street London United Kingdom WC1H 9NP (Co. No. 10690039) (in respect of an underground telecommunications cable and associated apparatus)
			Virgin Media Limited Media House Bartley Wood Business Park Hook Hampshire RG27 9UP (Co. No. 02591237) (in respect of an underground telecommunications cable and associated apparatus)





Land Plans Sheet No.	Plot Ref	Description of Land	Names Of All Those Entitled to Enjoy Easements Or Other Private Rights Over Land (Including Private Rights Of Navigation Over Water) Which It is Proposed shall Be Extinguished, Suspended Or Interfered With
3	3/1e	All interests in land comprising approximately 148 square metres of grassland and trees (A38)	Western Power Distribution (West Midlands East Midlands) Plc Avonbank Feeder Road Bristol BS2 0TB (Co. No. 0360057402366923) (in respect of a high voltage electricity cable and associated apparatus)  Severn Trent Water Limited Severn Trent Centre 2 St John's Street Coventry CV1 2LZ (Co. No. 02366686) (in respect of a sewer and associated apparatus)  Openreach Limited Kelvin House 123 Judd Street London United Kingdom WC1H 9NP (Co. No. 10690039) (in respect of an underground telecommunications cable and associated apparatus)
3	3/1f	All interests in land comprising approximately 6,476 square metres of highway (A38) and verge	National Grid Gas Plc 1-3 Strand London WC2N 5EH (Co. No. 02006000)





Land Plans Sheet No.	Plot Ref	Description of Land	Names Of All Those Entitled to Enjoy Easements Or Other Private Rights Over Land (Including Private Rights Of Navigation Over Water) Which It is Proposed shall Be Extinguished, Suspended Or Interfered With
3	3/1g	Temporary possession and use of land comprising approximately 685 square metres of highway (Kingsway and Raleigh Street), cycleway and verge	(in respect of a gas pipeline and associated apparatus)  Western Power Distribution (West Midlands East Midlands) Plc Avonbank Feeder Road Bristol BS2 0TB (Co. No. 0360057402366923) (in respect of a high voltage electricity cable and associated apparatus)  Openreach Limited Kelvin House 123 Judd Street London United Kingdom WC1H 9NP (Co. No. 10690039) (in respect of an underground telecommunications cable and associated apparatus)  National Grid Gas Plc 1-3 Strand London WC2N 5EH (Co. No. 02006000) (in respect of a gas pipeline and associated apparatus)  Western Power Distribution (West Midlands East Midlands) Plc Avonbank Feeder Road Bristol



Land Plans Sheet No.	Plot Ref	Description of Land	Names Of All Those Entitled to Enjoy Easements Or Other Private Rights Over Land (Including Private Rights Of Navigation Over Water) Which It is Proposed shall Be Extinguished, Suspended Or Interfered With
			BS2 0TB
			(Co. No. <del>03600574</del> 02366923) (in respect of a high voltage electricity cable and associated apparatus)
			Severn Trent Water Limited
			Severn Trent Centre
			2 St John's Street
			Coventry
			CV1 2LZ
			(Co. No. 02366686)
			(in respect of a water main, sewer and associated apparatus)
			Openreach Limited
			Kelvin House
			123 Judd Street
			London
			United Kingdom WC1H 9NP
			(Co. No. 10690039)
			(in respect of an underground telecommunications cable and associated apparatus)
			( respect of all alliand great alliand allia allia allia apparatus)
			Virgin Media Limited
			Media House
			Bartley Wood Business Park
			Hook
			Hampshire
			RG27 9UP
			(Co. No. 02591237)
			(in respect of an underground telecommunications cable and associated apparatus)



3	3/1h	Temporary possession and use of land comprising approximately 230 square metres of highway (Raleigh Street and Thurcroft Close), verge, cycleway and footway	National Grid Gas Plc 1-3 Strand London WC2N 5EH (Co. No. 02006000) (in respect of a gas pipeline and associated apparatus)  Western Power Distribution (West Midlands East Midlands) Plc Avonbank Feeder Road Bristol BS2 0TB (Co. No. 0360057402366923) (in respect of a high voltage electricity cable and associated apparatus)  Severn Trent Water Limited Severn Trent Centre 2 St John's Street Coventry CV1 2LZ (Co. No. 02366686) (in respect of a water main and associated apparatus)  Openreach Limited Kelvin House 123 Judd Street London United Kingdom WC1H 9NP (Co. No. 10690039)
3	3/1i	Temporary possession and use of land comprising approximately	(in respect of an underground telecommunications cable and associated apparatus)  National Grid Gas Plc  1-3 Strand
		1,779 square metres of highway	London



Land Plans Sheet No.	Plot Ref	Description of Land	Names Of All Those Entitled to Enjoy Easements Or Other Private Rights Over Land (Including Private Rights Of Navigation Over Water) Which It is Proposed shall Be Extinguished, Suspended Or Interfered With
		(Thurcroft Close and Windmill Hill Lane), verge, footway and cycleway	WC2N 5EH (Co. No. 02006000) (in respect of a gas pipeline and associated apparatus)  Western Power Distribution (West Midlands East Midlands) Plc Avonbank Feeder Road Bristol BS2 0TB (Co. No. 0360057402366923) (in respect of a high voltage electricity cable and associated apparatus)  Severn Trent Water Limited Severn Trent Centre 2 St John's Street Coventry CV1 2LZ (Co. No. 02366686) (in respect of a water main and associated apparatus)  Openreach Limited Kelvin House 123 Judd Street London United Kingdom WC1H 9NP (Co. No. 10690039) (in respect of an underground telecommunications cable and associated apparatus)



Land Plans Sheet No.	Plot Ref	Description of Land	Names Of All Those Entitled to Enjoy Easements Or Other Private Rights Over Land (Including Private Rights Of Navigation Over Water) Which It is Proposed shall Be Extinguished, Suspended Or Interfered With
			Virgin Media Limited Media House Bartley Wood Business Park Hook Hampshire RG27 9UP (Co. No. 02591237)
3	3/1k	All interests in land comprising approximately 30 square metres of grassland (Greenwich Drive North)	(in respect of an underground telecommunications cable and associated apparatus)  National Grid Gas Plc 1-3 Strand London WC2N 5EH (Co. No. 02006000) (in respect of a gas pipeline and associated apparatus)  Severn Trent Water Limited Severn Trent Centre 2 St John's Street Coventry CV1 2LZ (Co. No. 02366686) (in respect of a sewer and associated apparatus)



	3	3/1m	All interests in land comprising approximately 5,540 square metres of highway (A38 and Enfield Road), verge, footway, cycleway, grassland and trees  Temporary possession and use of	National Grid Gas Plc 1-3 Strand London WC2N 5EH (Co. No. 02006000) (in respect of a gas pipeline and associated apparatus)  Western Power Distribution (West Midlands East Midlands) Plc Avonbank Feeder Road Bristol BS2 0TB (Co. No. 0360057402366923) (in respect of a high voltage electricity cable and associated apparatus)  Severn Trent Water Limited Severn Trent Centre 2 St John's Street Coventry CV1 2LZ (Co. No. 02366686) (in respect of a sewer, water main and associated apparatus)  Openreach Limited Kelvin House 123 Judd Street London United Kingdom WC1H 9NP (Co. No. 10690039) (in respect of an underground telecommunications cable and associated apparatus)  National Grid Gas Plc
1,684 square metres of highway   London			land comprising approximately 1.684 square metres of highway	1-3 Strand London
1,684 square metres of highway   London			1,684 square metres of highway	London





Land Plans Sheet No.	Plot Ref	Description of Land	Names Of All Those Entitled to Enjoy Easements Or Other Private Rights Over Land (Including Private Rights Of Navigation Over Water) Which It is Proposed shall Be Extinguished, Suspended Or Interfered With
		(Greenwich Drive North) and footway	WC2N 5EH (Co. No. 02006000) (in respect of a gas pipeline and associated apparatus)  Western Power Distribution (West Midlands East Midlands) Plc Avonbank Feeder Road Bristol BS2 0TB (Co. No. 0360057402366923) (in respect of a high voltage electricity cable and associated apparatus)  Severn Trent Water Limited Severn Trent Centre 2 St John's Street Coventry CV1 2LZ (Co. No. 02366686) (in respect of a water main, sewer and associated apparatus)  Virgin Media Limited Media House Bartley Wood Business Park Hook Hampshire RG27 9UP (Co. No. 02591237) (in respect of an underground telecommunications cable and associated apparatus)
3	3/10	All interests in land comprising	National Grid Gas Plc



Land Plans Sheet No.	Plot Ref	Description of Land	Names Of All Those Entitled to Enjoy Easements Or Other Private Rights Over Land (Including Private Rights Of Navigation Over Water) Which It is Proposed shall Be Extinguished, Suspended Or Interfered With
		approximately 1,247 square metres of grassland and trees (Greenwich Drive North)	1-3 Strand London WC2N 5EH (Co. No. 02006000) (in respect of a gas pipeline and associated apparatus)  Western Power Distribution (West Midlands East Midlands) Plc Avonbank Feeder Road Bristol BS2 0TB (Co. No. 0360057402366923) (in respect of a high voltage electricity cable and associated apparatus)  Severn Trent Water Limited Severn Trent Centre 2 St John's Street Coventry CV1 2LZ (Co. No. 02366686) (in respect of a sewer and associated apparatus)  Openreach Limited Kelvin House 123 Judd Street London United Kingdom WC1H 9NP (Co. No. 10690039)



Land Plans Sheet No.	Plot Ref	Description of Land	Names Of All Those Entitled to Enjoy Easements Or Other Private Rights Over Land (Including Private Rights Of Navigation Over Water) Which It is Proposed shall Be Extinguished, Suspended Or Interfered With
3	3/1p	Temporary possession and use of	(in respect of an underground telecommunications cable and associated apparatus) National Grid Gas Plc
		land and acquisition of rights over land comprising approximately	1-3 Strand London
		999 square metres of highway	WC2N 5EH
		(Enfield Road), verge and footway	(Co. No. 02006000) (in respect of a gas pipeline and associated apparatus)
			Western Power Distribution (West Midlands East Midlands) Plc
			Avonbank Feeder Road
			Bristol BS2 0TB
			(Co. No. <u>0360057402366923</u> )
			(in respect of a high voltage electricity cable and associated apparatus)
			Severn Trent Water Limited
			Severn Trent Centre 2 St John's Street
			Coventry
			CV1 2LZ (Co. No. 02366686)
			(in respect of a water main, sewer and associated apparatus)
			Openreach Limited
			Kelvin House 123 Judd Street
			London
			United Kingdom



Land Plans Sheet No.	Plot Ref	Description of Land	Names Of All Those Entitled to Enjoy Easements Or Other Private Rights Over Land (Including Private Rights Of Navigation Over Water) Which It is Proposed shall Be Extinguished, Suspended Or Interfered With
			WC1H 9NP (Co. No. 10690039) (in respect of an underground telecommunications cable and associated apparatus)
3	3/1q	Temporary possession and use of land and acquisition of rights over land comprising approximately 553 square metres of highway (Enfield Road), footway and grassland	National Grid Gas Plc 1-3 Strand London WC2N 5EH (Co. No. 02006000) (in respect of a gas pipeline and associated apparatus)  Western Power Distribution (West Midlands East Midlands) Plc Avonbank Feeder Road Bristol BS2 0TB (Co. No. 0360057402366923) (in respect of a high voltage electricity cable and associated apparatus)  Severn Trent Water Limited Severn Trent Centre 2 St John's Street Coventry CV1 2LZ (Co. No. 02366686) (in respect of a water main, sewer and associated apparatus)  Openreach Limited Kelvin House 123 Judd Street



Land Plans Sheet No.	Plot Ref	Description of Land	Names Of All Those Entitled to Enjoy Easements Or Other Private Rights Over Land (Including Private Rights Of Navigation Over Water) Which It is Proposed shall Be Extinguished, Suspended Or Interfered With
3	3/1r	All interests in land comprising approximately 467 square metres of grassland (A38 and Enfield Road)	London United Kingdom WC1H 9NP (Co. No. 10690039) (in respect of an underground telecommunications cable and associated apparatus)  Virgin Media Limited Media House Bartley Wood Business Park Hook Hampshire RG27 9UP (Co. No. 02591237) (in respect of an underground telecommunications cable and associated apparatus)  Western Power Distribution (West Midlands East Midlands) Plc Avonbank Feeder Road Bristol BS2 0TB (Co. No. 0360057402366923) (in respect of a high voltage electricity cable and associated apparatus)  Severn Trent Water Limited Severn Trent Centre 2 St John's Street Coventry CV1 2LZ (Co. No. 02366686) (in respect of a water main, sewer and associated apparatus)



Land Plans Sheet No.	Plot Ref	Description of Land	Names Of All Those Entitled to Enjoy Easements Or Other Private Rights Over Land (Including Private Rights Of Navigation Over Water) Which It is Proposed shall Be Extinguished, Suspended Or Interfered With
3	3/1s	All interests in land comprising approximately 7,837 square metres of highway (A38, Markeaton roundabout and Enfield Road), verge, footway and cycleway	National Grid Gas Plc 1-3 Strand London WC2N 5EH (Co. No. 02006000) (in respect of a gas pipeline and associated apparatus) Western Power Distribution (West-MidlandsEast Midlands) Plc Avonbank Feeder Road Bristol BS2 0TB (Co. No. 0360057402366923) (in respect of a high voltage electricity cable and associated apparatus)  Severn Trent Water Limited Severn Trent Centre 2 St John's Street Coventry CV1 2LZ (Co. No. 02366686) (in respect of a water main, sewer and associated apparatus)  Openreach Limited Kelvin House 123 Judd Street London United Kingdom





Land Plans Sheet No.	Plot Ref	Description of Land	Names Of All Those Entitled to Enjoy Easements Or Other Private Rights Over Land (Including Private Rights Of Navigation Over Water) Which It is Proposed shall Be Extinguished, Suspended Or Interfered With
3	3/1t	Temporary possession and use of land comprising approximately 136 square metres of verge, access and footway (A52)	WC1H 9NP (Co. No. 10690039) (in respect of an underground telecommunications cable and associated apparatus)  Virgin Media Limited Media House Bartley Wood Business Park Hook Hampshire RG27 9UP (Co. No. 02591237) (in respect of an underground telecommunications cable and associated apparatus)  Western Power Distribution (West Midlands East Midlands) Plc Avonbank Feeder Road Bristol BS2 0TB (Co. No. 0360057402366923) (in respect of a high voltage electricity cable and associated apparatus)  Severn Trent Water Limited Severn Trent Centre 2 St John's Street Coventry CV1 2LZ (Co. No. 02366686) (in respect of a foul gravity sewer and associated apparatus)  Openreach Limited
			Openreach Limited



Land Plans Sheet No.	Plot Ref	Description of Land	Names Of All Those Entitled to Enjoy Easements Or Other Private Rights Over Land (Including Private Rights Of Navigation Over Water) Which It is Proposed shall Be Extinguished, Suspended Or Interfered With
			Kelvin House 123 Judd Street London United Kingdom WC1H 9NP (Co. No. 10690039) (in respect of an underground telecommunications cable and associated apparatus)
3	3/1u	All interests in land comprising approximately 725 square metres of boundary wall, parkland, trees and access road (Markeaton Park)	Western Power Distribution (West-MidlandsEast Midlands) Plc Avonbank Feeder Road Bristol BS2 0TB (Co. No. 0360057402366923) (in respect of a high voltage electricity cable and associated apparatus)  Hutchison 3G UK Limited Star House 20 Grenfell Road Maidenhead Berkshire SL6 1EH (Co. No. 03918124) (in respect of a telecommunications mast and associated apparatus)



Land Plans Sheet No.	Plot Ref	Description of Land	Names Of All Those Entitled to Enjoy Easements Or Other Private Rights Over Land (Including Private Rights Of Navigation Over Water) Which It is Proposed shall Be Extinguished, Suspended Or Interfered With
3	3/1v	Temporary possession and use of land comprising approximately 11,374 square metres of parkland (Markeaton Park)	Western Power Distribution (West Midlands East Midlands) Plc Avonbank Feeder Road Bristol BS2 0TB (Co. No. 0360057402366923) (in respect of a high voltage electricity cable and associated apparatus)  Openreach Limited Kelvin House 123 Judd Street London United Kingdom WC1H 9NP (Co. No. 10690039) (in respect of an underground telecommunications cable and associated apparatus)



Land Plans Sheet No.	Plot Ref	Description of Land	Names Of All Those Entitled to Enjoy Easements Or Other Private Rights Over Land (Including Private Rights Of Navigation Over Water) Which It is Proposed shall Be Extinguished, Suspended Or Interfered With
3	3/1w	Temporary possession and use of land and acquisition of rights over land comprising approximately 2,269 square metres of access road, footway parkland and public toilets (Markeaton Park)	Western Power Distribution (West-MidlandsEast Midlands) Plc Avonbank Feeder Road Bristol BS2 0TB (Co. No. 0360057402366923) (in respect of a high voltage electricity cable and associated apparatus)  Severn Trent Water Limited Severn Trent Centre 2 St John's Street Coventry CV1 2LZ (Co. No. 02366686) (in respect of a water main and associated apparatus)  Openreach Limited Kelvin House 123 Judd Street London United Kingdom WC1H 9NP (Co. No. 10690039) (in respect of an underground telecommunications cable and associated apparatus)
3	3/1x	Temporary possession and use of land and acquisition of rights over land comprising approximately in land comprising approximately 198 square metres of highway	Western Power Distribution (West Midlands East Midlands) Plc Avonbank Feeder Road Bristol BS2 0TB



Land Plans Sheet No.	Plot Ref	Description of Land	Names Of All Those Entitled to Enjoy Easements Or Other Private Rights Over Land (Including Private Rights Of Navigation Over Water) Which It is Proposed shall Be Extinguished, Suspended Or Interfered With
		verge and footway (Markeaton Park)	(Co. No. 0360057402366923) (in respect of a high voltage electricity cable and associated apparatus)  Severn Trent Water Limited Severn Trent Centre 2 St John's Street Coventry CV1 2LZ (Co. No. 02366686) (in respect of a water main, foul gravity sewer and associated apparatus)



3	3/1y	All interests in land comprising approximately 9,205 square metres of highway (A38) and Queensway footway, cycleway, verge, and trees (Markeaton Roundabout)	National Grid Gas Plc 1-3 Strand London WC2N 5EH (Co. No. 02006000) (in respect of a gas pipeline and associated apparatus)  Western Power Distribution (West-MidlandsEast Midlands) Plc Avonbank Feeder Road Bristol BS2 0TB (Co. No. 0360057402366923) (in respect of high voltage electricity cable and associated apparatus)  Severn Trent Water Limited Severn Trent Centre 2 St John's Street Coventry CV1 2LZ (Co. No. 02366686) (in respect of a water main, sewer and associated apparatus)  Openreach Limited Kelvin House 123 Judd Street London United Kingdom WC1H 9NP (Co. No. 10690039) (in respect of an underground telecommunications cable and associated apparatus)  Virgin Media Limited Media House
L			IVICUIA LIUUSC

Planning Inspectorate Scheme Ref: TR010022 Application Document Ref: TR010022/APP/4.3



Land Plans Sheet No.	Plot Ref	Description of Land	Names Of All Those Entitled to Enjoy Easements Or Other Private Rights Over Land (Including Private Rights Of Navigation Over Water) Which It is Proposed shall Be Extinguished, Suspended Or Interfered With
			Bartley Wood Business Park
			Hook
			Hampshire
			RG27 9UP
			(Co. No. 02591237) (in respect of an underground telecommunications cable and associated apparatus)
3	3/1aa	Temporary possession and use of	Western Power Distribution (West Midlands) Plc
3	J/ Taa	land and acquisition of rights over	Avonbank
		land comprising approximately	Feeder Road
		649 square metres of parkland	Bristol
		(Markeaton Park) and access	BS2 0TB
		,	(Co. No. 0360057402366923)
			(in respect of a high voltage electricity cable and associated apparatus)
			Openreach Limited
			Kelvin House
			123 Judd Street
			London
			United Kingdom
			WC1H 9NP
			(Co. No. 10690039)
			(in respect of an underground telecommunications cable and associated apparatus)



3	3/2a	All interests in land comprising approximately 4,665 square metres of highway (northbound carriageway of A38), verge and footway	National Grid Gas Plc 1-3 Strand London WC2N 5EH (Co. No. 02006000) (in respect of a gas pipeline and associated apparatus) Western Power Distribution (West Midlands East Midlands) Plc Avonbank Feeder Road Bristol BS2 0TB (Co. No. 0360057402366923) (in respect of a high voltage electricity cable and associated apparatus)  Severn Trent Water Limited Severn Trent Centre 2 St John's Street Coventry CV1 2LZ (Co. No. 02366686) (in respect of a foul gravity sewer and associated apparatus)  Openreach Limited Kelvin House 123 Judd Street London United Kingdom WC1H 9NP (Co. No. 10690039) (in respect of underground telecommunications cable and associated apparatus)
3	3/2b	All interests in land comprising approximately 700 square metres	Western Power Distribution ( <del>West Midlands</del> <u>East Midlands</u> ) Plc Avonbank
		of highway (southbound	Feeder Road
	<u> </u>	or nignway (southbound	reedel Road



Land Plot Plans Ref Sheet No.	Description of Land	Names Of All Those Entitled to Enjoy Easements Or Other Private Rights Over Land (Including Private Rights Of Navigation Over Water) Which It is Proposed shall Be Extinguished, Suspended Or Interfered With
	carriageway of A38) and verge	Bristol BS2 0TB (Co. No. 0360057402366923) (in respect of a high voltage electricity cable and associated apparatus)  Severn Trent Water Limited Severn Trent Centre 2 St John's Street Coventry CV1 2LZ (Co. No. 02366686) (in respect of a water main and associated apparatus)  Openreach Limited Kelvin House 123 Judd Street London United Kingdom WC1H 9NP (Co. No. 10690039) (in respect of an underground telecommunications cable and associated apparatus)



3	3/2c	All interests in land comprising approximately 46 square metres of highway (A38), cycleway and footway	National Grid Gas Plc 1-3 Strand London WC2N 5EH (Co. No. 02006000) (in respect of a gas pipeline and associated apparatus)  Western Power Distribution (West Midlands East Midlands) Plc Avonbank Feeder Road Bristol BS2 0TB (Co. No. 0360057402366923) (in respect of a high voltage electricity cable and associated apparatus)  Severn Trent Water Limited Severn Trent Centre 2 St John's Street Coventry CV1 2LZ (Co. No. 02366686) (in respect of a water main and associated apparatus)  Openreach Limited Kelvin House 123 Judd Street London United Kingdom WC1H 9NP (Co. No. 10690039) (in respect of an underground telecommunications cable and associated apparatus)
3	3/2d	All interests in land comprising approximately 31 square metres of footway (Raleigh Street)	Openreach Limited Kelvin House 123 Judd Street



Land Plans Sheet No.	Plot Ref	Description of Land	Names Of All Those Entitled to Enjoy Easements Or Other Private Rights Over Land (Including Private Rights Of Navigation Over Water) Which It is Proposed shall Be Extinguished, Suspended Or Interfered With
			London United Kingdom WC1H 9NP (Co. No. 10690039) (in respect of an underground telecommunications cable and associated apparatus)
3	3/2e	All interests in land comprising approximately 261 square metres of highway (Raleigh Street), verge, cycleway and footway	National Grid Gas Plc 1-3 Strand London WC2N 5EH (Co. No. 02006000) (in respect of a gas pipeline and associated apparatus)  Western Power Distribution (West-MidlandsEast Midlands) Plc Avonbank Feeder Road Bristol BS2 0TB (Co. No. 0360057402366923) (in respect of a high voltage electricity cable and associated apparatus)  Severn Trent Water Limited Severn Trent Centre 2 St John's Street Coventry CV1 2LZ (Co. No. 02366686) (in respect of a water main and associated apparatus)  Openreach Limited



Land Plans Sheet No.	Plot Ref	Description of Land	Names Of All Those Entitled to Enjoy Easements Or Other Private Rights Over Land (Including Private Rights Of Navigation Over Water) Which It is Proposed shall Be Extinguished, Suspended Or Interfered With
			Kelvin House
			123 Judd Street
			London
			United Kingdom WC1H 9NP
			(Co. No. 10690039)
			(in respect of an underground telecommunications cable and associated apparatus)
3	3/2f	All interests in land comprising	Western Power Distribution (West Midlands East Midlands) Plc
		approximately 550 square metres	Avonbank
		of highway (southbound	Feeder Road
		carriageway of A38 and Thurcroft	Bristol
		Close) and verge	BS2 0TB
			(Co. No. 0360057402366923)
			(in respect of a high voltage electricity cable and associated apparatus)
			Severn Trent Water Limited
			Severn Trent Centre
			2 St John's Street
			Coventry
			CV1 2LZ
			(Co. No. 02366686)
			(in respect of a water main and associated apparatus)



Land Plans Sheet No.	Plot Ref	Description of Land	Names Of All Those Entitled to Enjoy Easements Or Other Private Rights Over Land (Including Private Rights Of Navigation Over Water) Which It is Proposed shall Be Extinguished, Suspended Or Interfered With
3	3/2g	All interests in land comprising approximately 372 square metres of footway, cycleway and verge (A38)	Western Power Distribution (West Midlands East Midlands) Plc Avonbank Feeder Road Bristol BS2 0TB (Co. No. 9369057402366923) (in respect of a high voltage electricity cable and associated apparatus)  Openreach Limited Kelvin House 123 Judd Street London United Kingdom WC1H 9NP (Co. No. 10690039) (in respect of an underground telecommunications cable and associated apparatus)  Virgin Media Limited Media House Bartley Wood Business Park Hook Hampshire RG27 9UP (Co. No. 02591237) (in respect of an underground telecommunications cable and associated apparatus)



Land Plans Sheet No.	Plot Ref	Description of Land	Names Of All Those Entitled to Enjoy Easements Or Other Private Rights Over Land (Including Private Rights Of Navigation Over Water) Which It is Proposed shall Be Extinguished, Suspended Or Interfered With
3	3/2h	All interests in land comprising approximately 3,082 square metres of highway (A52) and Markeaton roundabout), verge, footway and cycleway	National Grid Gas Plc 1-3 Strand London WC2N 5EH (Co. No. 02006000) (in respect of a gas pipeline and associated apparatus) Western Power Distribution (West-MidlandsEast Midlands) Plc Avonbank Feeder Road Bristol BS2 0TB (Co. No. 0360057402366923) (in respect of a high voltage electricity cable and associated apparatus)  Severn Trent Water Limited Severn Trent Centre 2 St John's Street Coventry CV1 2LZ (Co. No. 02366686) (in respect of a water main and associated apparatus)  Openreach Limited Kelvin House 123 Judd Street London United Kingdom WC1H 9NP



Land Plans Sheet No.	Plot Ref	Description of Land	Names Of All Those Entitled to Enjoy Easements Or Other Private Rights Over Land (Including Private Rights Of Navigation Over Water) Which It is Proposed shall Be Extinguished, Suspended Or Interfered With
			(Co. No. 10690039)
3	3/2i	All interests in land comprising approximately 119 square metres of footway and verge (A52)	(in respect of an underground telecommunications cable and associated apparatus)  National Grid Gas Plc 1-3 Strand London WC2N 5EH (Co. No. 02006000) (in respect of a gas pipeline and associated apparatus)  Severn Trent Water Limited Severn Trent Centre 2 St John's Street Coventry CV1 2LZ (Co. No. 02366686) (in respect of a water main and associated apparatus)  Openreach Limited Kelvin House 123 Judd Street London
			United Kingdom WC1H 9NP (Co. No. 10690039) (in respect of an underground telecommunications cable and associated apparatus)



Land Plans Sheet No.	Plot Ref	Description of Land	Names Of All Those Entitled to Enjoy Easements Or Other Private Rights Over Land (Including Private Rights Of Navigation Over Water) Which It is Proposed shall Be Extinguished, Suspended Or Interfered With
3	3/2j	All interests in land comprising approximately 183 square metres of verge (A52)	Openreach Limited Kelvin House 123 Judd Street London United Kingdom WC1H 9NP (Co. No. 10690039) (in respect of an underground telecommunications cable and associated apparatus)
3	3/2k	All interests in land comprising approximately 531 square metres of highway (A52), verge and bus stop	National Grid Gas Plc 1-3 Strand London WC2N 5EH (Co. No. 02006000) (in respect of a gas pipeline and associated apparatus)  Openreach Limited Kelvin House 123 Judd Street London United Kingdom WC1H 9NP (Co. No. 10690039) (in respect of an underground telecommunications cable and associated apparatus)
3	3/21	All interests in land comprising approximately 171 square metres of verge and access road (Markeaton Park)	Openreach Limited Kelvin House 123 Judd Street London United Kingdom WC1H 9NP



Land Plans Sheet No.	Plot Ref	Description of Land	Names Of All Those Entitled to Enjoy Easements Or Other Private Rights Over Land (Including Private Rights Of Navigation Over Water) Which It is Proposed shall Be Extinguished, Suspended Or Interfered With
			(Co. No. 10690039) (in respect of an underground telecommunications cable and associated apparatus)  Hutchison 3G UK Limited Star House 20 Grenfell Road Maidenhead Berkshire SL6 1EH (Co. No. 03918124) (in respect of a telecommunications mast and associated apparatus)  Cornerstone Telecommunications Infrastructure Limited Arlington Business Park Building 1530 Theale Reading RG7 4SA (Co. No. 08087551) (in respect of a telecommunications mast and associated apparatus)
3	3/20	All interests in land comprising approximately 39 square metres of highway (A52), footway and cycleway	National Grid Gas Plc 1-3 Strand London WC2N 5EH (Co. No. 02006000) (in respect of a gas pipeline and associated apparatus) Western Power Distribution (West Midlands East Midlands) Plc



Land Plans Sheet No.	Plot Ref	Description of Land	Names Of All Those Entitled to Enjoy Easements Or Other Private Rights Over Land (Including Private Rights Of Navigation Over Water) Which It is Proposed shall Be Extinguished, Suspended Or Interfered With
			Avonbank
			Feeder Road
			Bristol BS2 0TB
			(Co. No. 0360057402366923) (in respect of a high voltage electricity cable and associated apparatus)
			(iii respect of a flight voltage electricity cable and associated apparatus)
			Openreach Limited
			Kelvin House
			123 Judd Street
			London
			United Kingdom
			WC1H 9NP
			(Co. No. 10690039)
			(in respect of an underground telecommunications cable and associated apparatus)
			Virgin Media Limited
			Media House
			Bartley Wood Business Park
			Hook
			Hampshire
			RG27 9UP
			(Co. No. 02591237)
			(in respect of an underground telecommunications cable and associated apparatus)



3	3/2p	All interests in land comprising approximately 8 square metres of footway (A52)	National Grid Gas Plc 1-3 Strand London WC2N 5EH (Co. No. 02006000) (in respect of a gas pipeline and associated apparatus)  Western Power Distribution (West-MidlandsEast Midlands) Plc Avonbank Feeder Road Bristol BS2 0TB (Co. No. 0360057402366923) (in respect of a high voltage electricity cable and associated apparatus)  Openreach Limited Kelvin House 123 Judd Street London United Kingdom WC1H 9NP (Co. No. 10690039) (in respect of an underground telecommunications cable and associated apparatus)  Virgin Media Limited Media House Bartley Wood Business Park Hook Hampshire RG27 9UP (Co. No. 02591237) (in respect of an underground telecommunications cable and associated apparatus)  Western Power Distribution (West Midlands Foot Midlands) Pla
3	3/2q	All interests in land comprising	Western Power Distribution (West Midlands East Midlands) Plc
		approximately 79 square metres	Avonbank





Land Plans Sheet No.	Plot Ref	Description of Land	Names Of All Those Entitled to Enjoy Easements Or Other Private Rights Over Land (Including Private Rights Of Navigation Over Water) Which It is Proposed shall Be Extinguished, Suspended Or Interfered With
		of highway (A38)	Feeder Road Bristol BS2 0TB (Co. No. 0360057402366923) (in respect of a high voltage electricity cable and associated apparatus)  Openreach Limited Kelvin House 123 Judd Street London United Kingdom WC1H 9NP (Co. No. 10690039)
3	3/2r	All interests in land comprising approximately 356 square metres of highway (A38), verge and footway	(in respect of an underground telecommunications cable and associated apparatus)  Western Power Distribution (West Midlands East Midlands) Plc  Avonbank Feeder Road Bristol BS2 0TB (Co. No. 0360057402366923) (in respect of a high voltage electricity cable and associated apparatus)  Openreach Limited Kelvin House 123 Judd Street London United Kingdom WC1H 9NP (Co. No. 10690039)





Land Plans Sheet No.	Plot Ref	Description of Land	Names Of All Those Entitled to Enjoy Easements Or Other Private Rights Over Land (Including Private Rights Of Navigation Over Water) Which It is Proposed shall Be Extinguished, Suspended Or Interfered With
3	3/3	All interests in land comprising approximately 404 square metres of highway (A38) and verge	(in respect of an underground telecommunications cable and associated apparatus)  National Grid Gas Plc  1-3 Strand  London  WC2N 5EH  (Co. No. 02006000)  (in respect of a gas pipeline and associated apparatus)
3	3/4	Temporary possession and use of land comprising approximately 364 square metres of highway (Windmill Hill Lane), cycleway and footway	National Grid Gas Plc  1-3 Strand London WC2N 5EH (Co. No. 02006000) (in respect of a gas pipeline and associated apparatus)  Western Power Distribution (West MidlandsEast Midlands) Plc Avonbank Feeder Road Bristol BS2 0TB (Co. No. 0360057402366923) (in respect of a high voltage electricity cable and associated apparatus)  Severn Trent Water Limited Severn Trent Centre 2 St John's Street Coventry CV1 2LZ (Co. No. 02366686) (in respect of a water main and associated apparatus)




Land Plans Sheet No.	Plot Ref	Description of Land	Names Of All Those Entitled to Enjoy Easements Or Other Private Rights Over Land (Including Private Rights Of Navigation Over Water) Which It is Proposed shall Be Extinguished, Suspended Or Interfered With
			Openreach Limited Kelvin House 123 Judd Street London United Kingdom WC1H 9NP (Co. No. 10690039) (in respect of an underground telecommunications cable and associated apparatus)  Virgin Media Limited Media House Bartley Wood Business Park Hook Hampshire RG27 9UP (Co. No. 02591237) (in respect of an underground telecommunications cable and associated apparatus)
3	3/5b	Temporary possession and use of land comprising approximately 242 square metres of hardstanding (Army Reserve Centre, Windmill Hill Lane)  (excluding all interests of the Crown)	Openreach Limited Kelvin House 123 Judd Street London United Kingdom WC1H 9NP (Co. No. 10690039) (in respect of an underground telecommunications cable and associated apparatus)
3	3/5c	All interests in land comprising approximately 6,101 square metres of amenity land (Army	Openreach Limited  Kelvin House  123 Judd Street



Land Plans Sheet No.	Plot Ref	Description of Land	Names Of All Those Entitled to Enjoy Easements Or Other Private Rights Over Land (Including Private Rights Of Navigation Over Water) Which It is Proposed shall Be Extinguished, Suspended Or Interfered With
		Reserve Centre, Windmill Hill	London
		Lane)	United Kingdom WC1H 9NP
		(excluding all interests of the	(Co. No. 10690039)
		Crown)	(in respect of an underground telecommunications cable and associated apparatus)
3	3/7	All interests in land comprising	Western Power Distribution (West Midlands East Midlands) Plc
		approximately 2,783 square metres of grassland and trees	Avonbank Feeder Road
		(south east of A38)	Bristol
		(Sodin cast of 7100)	BS2 0TB
		(excluding all interests of the	(Co. No. 0360057402366923)
		Crown)	(in respect of a high voltage electricity cable and associated apparatus)
			Severn Trent Water Limited
			Severn Trent Centre
			2 St John's Street
			Coventry CV1.2L7
			(Co. No. 02366686)
			(in respect of a water main and associated apparatus)
			(iii respect of a mater main and assessation apparatus)
			Openreach Limited
			Kelvin House
			123 Judd Street
			London United Kingdom
			WC1H 9NP
			(Co. No. 10690039)
			(in respect of an underground telecommunications cable and associated apparatus)



Land Plans Sheet No.	Plot Ref	Description of Land	Names Of All Those Entitled to Enjoy Easements Or Other Private Rights Over Land (Including Private Rights Of Navigation Over Water) Which It is Proposed shall Be Extinguished, Suspended Or Interfered With
			Virgin Media Limited Media House Bartley Wood Business Park Hook Hampshire RG27 9UP (Co. No. 02591237) (in respect of an underground telecommunications cable and associated apparatus)
3	3/8a	Temporary possession and use of land comprising approximately 235 square metres of access road (A38)	Severn Trent Water Limited Severn Trent Centre 2 St John's Street Coventry CV1 2LZ (Co. No. 02366686) (in respect of a sewer and associated apparatus)
3	3/8b	Temporary possession and use of land comprising approximately 277 square metres of access road and verge (A52)	Severn Trent Water Limited Severn Trent Centre 2 St John's Street Coventry CV1 2LZ (Co. No. 02366686) (in respect of a sewer and associated apparatus)  Openreach Limited Kelvin House 123 Judd Street London





Land Plans Sheet No.	Plot Ref	Description of Land	Names Of All Those Entitled to Enjoy Easements Or Other Private Rights Over Land (Including Private Rights Of Navigation Over Water) Which It is Proposed shall Be Extinguished, Suspended Or Interfered With
			WC1H 9NP (Co. No. 10690039) (in respect of an underground telecommunications cable and associated apparatus)
3	3/9b	Temporary possession and use of land and acquisition of rights over land comprising approximately 181 square metres of petrol filling station forecourt, access road and verge (A52)	Severn Trent Water Limited Severn Trent Centre 2 St John's Street Coventry CV1 2LZ (Co. No. 02366686) (in respect of a foul gravity sewer and associated apparatus)  Openreach Limited Kelvin House 123 Judd Street London United Kingdom WC1H 9NP (Co. No. 10690039) (in respect of an underground telecommunications cable and associated apparatus)
3	3/10	All interests in land comprising approximately 30 square metres of verge (A52)	Severn Trent Water Limited Severn Trent Centre 2 St John's Street Coventry CV1 2LZ (Co. No. 02366686) (in respect of a water main and associated apparatus)
3	3/11	All interests in land comprising approximately 3190 square metres of public highway (A52),	Western Power Distribution (West Midlands East Midlands) Plc Avonbank Feeder Road



Land Plans Sheet No.	Plot Ref	Description of Land	Names Of All Those Entitled to Enjoy Easements Or Other Private Rights Over Land (Including Private Rights Of Navigation Over Water) Which It is Proposed shall Be Extinguished, Suspended Or Interfered With
		footway and verge	Bristol BS2 0TB (Co. No. 0360057402366923) (in respect of a high voltage electricity cable and associated apparatus)  Severn Trent Water Limited Severn Trent Centre 2 St John's Street Coventry CV1 2LZ (Co. No. 02366686) (in respect of a water main and associated apparatus)  Openreach Limited Kelvin House 123 Judd Street London United Kingdom WC1H 9NP (Co. No. 10690039) (in respect of an underground telecommunications cable and associated apparatus)  Hutchison 3G UK Limited Star House 20 Grenfell Road Maidenhead Berkshire SL6 1EH (Co. No. 03918124)



Land Plans Sheet No.	Plot Ref	Description of Land	Names Of All Those Entitled to Enjoy Easements Or Other Private Rights Over Land (Including Private Rights Of Navigation Over Water) Which It is Proposed shall Be Extinguished, Suspended Or Interfered With
			(in respect of a telecommunications mast and associated apparatus)
3	3/12	All interests in land comprising approximately 236 square metres of highway (Markeaton Roundabout)	Severn Trent Water Limited Severn Trent Centre 2 St John's Street Coventry CV1 2LZ (Co. No. 02366686) (in respect of a water main and associated apparatus)  Openreach Limited Kelvin House 123 Judd Street London United Kingdom WC1H 9NP (Co. No. 10690039) (in respect of an underground telecommunications cable and associated apparatus)
3	3/13a	All interests in land comprising approximately 100 square metres of garden (259 Ashbourne Road)	Western Power Distribution (West Midlands East Midlands) Plc Avonbank Feeder Road Bristol BS2 0TB (Co. No. 0360057402366923) (in respect of a high voltage electricity cable and associated apparatus)  Openreach Limited Kelvin House 123 Judd Street London



Land Plot Plans Ref Sheet No.	Description of Land	Names Of All Those Entitled to Enjoy Easements Or Other Private Rights Over Land (Including Private Rights Of Navigation Over Water) Which It is Proposed shall Be Extinguished, Suspended Or Interfered With
		United Kingdom WC1H 9NP (Co. No. 10690039) (in respect of an underground telecommunications cable and associated apparatus)
3 3/13b	All interests in land comprising approximately 68 square metres of garden (259 Ashbourne Road)	Western Power Distribution (West Midlands East Midlands) Plc Avonbank Feeder Road Bristol BS2 0TB (Co. No. 9360957402366923) (in respect of a high voltage electricity cable and associated apparatus)  Openreach Limited Kelvin House 123 Judd Street London United Kingdom WC1H 9NP (Co. No. 10690039) (in respect of an underground telecommunications cable and associated apparatus)  Virgin Media Limited Media House Bartley Wood Business Park Hook Hampshire RG27 9UP (Co. No. 02591237) (in respect of an underground telecommunications cable and associated apparatus)



Land Plans Sheet No.	Plot Ref	Description of Land	Names Of All Those Entitled to Enjoy Easements Or Other Private Rights Over Land (Including Private Rights Of Navigation Over Water) Which It is Proposed shall Be Extinguished, Suspended Or Interfered With
3	3/18	All interests in land comprising approximately 39 square metres of access road footway, verge and hedgerow (A52 and Sutton Close)	National Grid Gas Plc 1-3 Strand London WC2N 5EH (Co. No. 02006000) (in respect of a gas pipeline and associated apparatus)  Openreach Limited Kelvin House 123 Judd Street London United Kingdom WC1H 9NP (Co. No. 10690039) (in respect of an underground telecommunications cable and associated apparatus)
3	3/19	All interests in land comprising approximately 313 square metres of garden and access road (1 Sutton Close)	Openreach Limited Kelvin House 123 Judd Street London United Kingdom WC1H 9NP (Co. No. 10690039) (in respect of an underground telecommunications cable and associated apparatus)



Land Plans Sheet No.	Plot Ref	Description of Land	Names Of All Those Entitled to Enjoy Easements Or Other Private Rights Over Land (Including Private Rights Of Navigation Over Water) Which It is Proposed shall Be Extinguished, Suspended Or Interfered With
3	3/20	All interests in land comprising approximately 9 square metres of footway (A52)	National Grid Gas Plc 1-3 Strand London WC2N 5EH (Co. No. 02006000) (in respect of an underground gas pipeline and associated apparatus)  Openreach Limited Kelvin House 123 Judd Street London United Kingdom WC1H 9NP (Co. No. 10690039) (in respect of an underground telecommunications cable and associated apparatus)
3	3/21	All interests in land comprising approximately 2,573 square metres of highway (Markeaton Roundabout and A52)	National Grid Gas Plc 1-3 Strand London WC2N 5EH (Co. No. 02006000) (in respect of a gas pipeline and associated apparatus)  Western Power Distribution (West Midlands East Midlands) Plc Avonbank Feeder Road Bristol BS2 0TB (Co. No. 0360057402366923) (in respect of a high voltage electricity cable and associated apparatus)



Land Plans Sheet No.	Plot Ref	Description of Land	Names Of All Those Entitled to Enjoy Easements Or Other Private Rights Over Land (Including Private Rights Of Navigation Over Water) Which It is Proposed shall Be Extinguished, Suspended Or Interfered With
			Severn Trent Water Limited
			Severn Trent Centre
			2 St John's Street
			Coventry
			CV1 2LZ
			(Co. No. 02366686) (in respect of a water main, sewer and associated apparatus)
			(in respect of a water main, sewer and associated apparatus)
			Openreach Limited
			Kelvin House
			123 Judd Street
			Linited Kingdom
			United Kingdom WC1H 9NP
			(Co. No. 10690039)
			(in respect of an underground telecommunications cable and associated apparatus)
			Virgin Media Limited
			Media House
			Bartley Wood Business Park
			Hook
			Hampshire
			RG27 9UP (Co. No. 02591237)
			(in respect of an underground telecommunications cable and associated apparatus)



Land Plans Sheet No.	Plot Ref	Description of Land	Names Of All Those Entitled to Enjoy Easements Or Other Private Rights Over Land (Including Private Rights Of Navigation Over Water) Which It is Proposed shall Be Extinguished, Suspended Or Interfered With
3	3/26	All interests in land comprising approximately 498 square metres of garden and building (8 Queensway)	The Mortgage Works (UL) Plc Nationwide House Pipers Way Swindon SN38 1NW (in respect of a charge relating to bank lending dated 3 April 2018 registered under title DY481335)
4	4/1a	All interests in land comprising approximately 20,275 square metres of highway (A38, southbound slip-road to Keddleston Road), footway, cycleway, parkland, verge, and trees	National Grid Gas Plc 1-3 Strand London WC2N 5EH (Co. No. 02006000) (in respect of a gas pipeline and associated apparatus)  Western Power Distribution (West Midlands East Midlands) Plc Avonbank Feeder Road Bristol BS2 0TB (Co. No. 0360057402366923) (in respect of a high voltage electricity cable and associated apparatus)  Severn Trent Water Limited Severn Trent Centre 2 St John's Street Coventry CV1 2LZ (Co. No. 02366686) (in respect of a water main, sewer and associated apparatus)



Land Plans Sheet No.	Plot Ref	Description of Land	Names Of All Those Entitled to Enjoy Easements Or Other Private Rights Over Land (Including Private Rights Of Navigation Over Water) Which It is Proposed shall Be Extinguished, Suspended Or Interfered With
4	4/1b	Temporary possession and use of land and acquisition of rights over land comprising approximately 3,693 square metres of parkland, verge, trees and footway (A38 Queensway)	Openreach Limited Kelvin House 123 Judd Street London United Kingdom WC1H 9NP (Co. No. 10690039) (in respect of an underground telecommunications cable and associated apparatus)  Virgin Media Limited Media House Bartley Wood Business Park Hook Hampshire RG27 9UP (Co. No. 02591237) (in respect of an underground telecommunications cable and associated apparatus)  Western Power Distribution (West Midlands East Midlands) Plc Avonbank Feeder Road Bristol BS2 0TB (Co. No. 0360057402366923) (in respect of a high voltage electricity cable and associated apparatus)  Severn Trent Water Limited Severn Trent Centre 2 St John's Street



Land Plans Sheet No.	Plot Ref	Description of Land	Names Of All Those Entitled to Enjoy Easements Or Other Private Rights Over Land (Including Private Rights Of Navigation Over Water) Which It is Proposed shall Be Extinguished, Suspended Or Interfered With
			Coventry CV1 2LZ (Co. No. 02366686) (in respect of a sewer, water main and associated apparatus)
4	4/1c	Temporary possession and use of land comprising approximately 4,110 square metres of parkland and trees (Markeaton Park)	Western Power Distribution (West Midlands East Midlands) Plc Avonbank Feeder Road Bristol BS2 0TB (Co. No. 0360057402366923) (in respect of a high voltage electricity cable and associated apparatus)  Severn Trent Water Limited Severn Trent Centre 2 St John's Street Coventry CV1 2LZ (Co. No. 02366686) (in respect of a sewer and associated apparatus)
4	4/1d	Temporary possession and use of land and acquisition of rights over land comprising approximately 1,915 square metres of parkland and trees (A38)	Severn Trent Water Limited Severn Trent Centre 2 St John's Street Coventry CV1 2LZ (Co. No. 02366686) (in respect of a sewer and associated apparatus)



Land Plans Sheet No.	Plot Ref	Description of Land	Names Of All Those Entitled to Enjoy Easements Or Other Private Rights Over Land (Including Private Rights Of Navigation Over Water) Which It is Proposed shall Be Extinguished, Suspended Or Interfered With
4	4/1e	All interests in land comprising approximately 376 square metres of parkland, footway and trees (Markeaton Park)	Severn Trent Water Limited Severn Trent Centre 2 St John's Street Coventry CV1 2LZ (Co. No. 02366686) (in respect of a sewer and associated apparatus)
4	4/1f	Temporary possession and use of land comprising approximately 6,220 square metres of grassland, trees, cycleway and footway (Markeaton Lodge)	National Grid Gas Plc 1-3 Strand London WC2N 5EH (Co. No. 02006000) (in respect of a gas pipeline and associated apparatus)  Severn Trent Water Limited Severn Trent Centre 2 St John's Street Coventry CV1 2LZ (Co. No. 02366686) (in respect of a culverted watercourse, sewer and associated apparatus)  Openreach Limited Kelvin House 123 Judd Street London United Kingdom WC1H 9NP (Co. No. 10690039)





Land Plans Sheet No.	Plot Ref	Description of Land	Names Of All Those Entitled to Enjoy Easements Or Other Private Rights Over Land (Including Private Rights Of Navigation Over Water) Which It is Proposed shall Be Extinguished, Suspended Or Interfered With
4	4/1i	All interests in land comprising approximately 26 square metres of footway and verge (A38)	(in respect of an underground telecommunications cable and associated apparatus)  Severn Trent Water Limited  Severn Trent Centre  2 St John's Street  Coventry  CV1 2LZ  (Co. No. 02366686)  (in respect of a water main and associated apparatus)  Openreach Limited  Kelvin House
			123 Judd Street London United Kingdom WC1H 9NP (Co. No. 10690039) (in respect of an underground telecommunications cable and associated apparatus)
4	4/2a	All interests in land comprising approximately 9,929 square metres of highway (A38 and northbound slip-road to Keddleston Road) and verge	National Grid Gas Plc  1-3 Strand London WC2N 5EH (Co. No. 02006000) (in respect of a gas pipeline and associated apparatus)  Western Power Distribution (West-MidlandsEast Midlands) Plc Avonbank Feeder Road Bristol BS2 0TB





Land Plans Sheet No.	Plot Ref	Description of Land	Names Of All Those Entitled to Enjoy Easements Or Other Private Rights Over Land (Including Private Rights Of Navigation Over Water) Which It is Proposed shall Be Extinguished, Suspended Or Interfered With
			(Co. No. 0360057402366923) (in respect of a high voltage electricity cable and associated apparatus)  Severn Trent Water Limited Severn Trent Centre 2 St John's Street Coventry CV1 2LZ (Co. No. 02366686) (in respect of a sewer, water main and associated apparatus)
4	4/2c	All interests in land comprising approximately 591 square metres of garden and buildings (22 Queensway)	Western Power Distribution (West Midlands East Midlands) Plc Avonbank Feeder Road Bristol BS2 0TB (Co. No. 0360057402366923) (in respect of a high voltage electricity cable and associated apparatus)
4	4/2h	All interests in land comprising approximately 80 square metres of ramp to pedestrian bridge (A38)	Severn Trent Water Limited Severn Trent Centre 2 St John's Street Coventry CV1 2LZ (Co. No. 02366686) (in respect of a sewer and associated apparatus)
4	4/2k	All interests in land comprising approximately 111 square metres of pedestrian bridge and ramp (A38)	National Grid Gas Plc 1-3 Strand London WC2N 5EH (Co. No. 02006000)



Land Plans Sheet No.	Plot Ref	Description of Land	Names Of All Those Entitled to Enjoy Easements Or Other Private Rights Over Land (Including Private Rights Of Navigation Over Water) Which It is Proposed shall Be Extinguished, Suspended Or Interfered With
			(in respect of a gas pipeline and associated apparatus)  Severn Trent Water Limited Severn Trent Centre 2 St John's Street Coventry CV1 2LZ (Co. No. 02366686) (in respect of a water main and associated apparatus)  Openreach Limited Kelvin House 123 Judd Street London United Kingdom WC1H 9NP (Co. No. 10690039) (in respect of an underground telecommunications cable and associated apparatus)
4	4/2q	All interests in land comprising approximately 1,450 square metres of highway (southbound slip-road of the A38 and Kedleston Road), cycleway and footway	Severn Trent Water Limited Severn Trent Centre 2 St John's Street Coventry CV1 2LZ (Co. No. 02366686) (in respect of an abandoned sewer and associated apparatus)



Land Plans Sheet No.	Plot Ref	Description of Land	Names Of All Those Entitled to Enjoy Easements Or Other Private Rights Over Land (Including Private Rights Of Navigation Over Water) Which It is Proposed shall Be Extinguished, Suspended Or Interfered With
4	4/7a	All interests in land comprising approximately 524 square metres of access and school grounds between Queensway and the Royal School for the Deaf Derby	Derby City Council Council House Corporation Street Derby DE1 2FS. (in respect of a conveyance of land with restrictive covenants relating to use of the land dated 7 February 1936 registered under title DY289543)  National Grid Gas Plc 1-3 Strand London WC2N 5EH (Co. No. 02006000) (in respect of a gas pipeline and associated apparatus)  Severn Trent Water Limited Severn Trent Centre 2 St John's Street Coventry CV1 2LZ (Co. No. 02366686) (in respect of a water main and associated apparatus)
4	4/7b	Temporary possession and use of land and acquisition of rights over land comprising approximately 1,086 square metres of school grounds (Royal School for the Deaf Derby)	Openreach Limited Kelvin House 123 Judd Street London United Kingdom WC1H 9NP (Co. No. 10690039)



Land Plans Sheet No.	Plot Ref	Description of Land	Names Of All Those Entitled to Enjoy Easements Or Other Private Rights Over Land (Including Private Rights Of Navigation Over Water) Which It is Proposed shall Be Extinguished, Suspended Or Interfered With
4	4/13a	All interests in land comprising approximately 1,264 square metres of grassland and trees (Markeaton Lodge)	(in respect of an underground telecommunications cable and associated apparatus)  Charity Commission  PO Box 211  Bootle  L20 7YX  (in respect of rights granted by a deed of grant dated 13 May 2008 registered under title DY490176)
4	4/13b	Temporary possession and use of land comprising approximately 704 square metres of land and trees (Markeaton Lodge)	Charity Commission PO Box 211 Bootle L20 7YX (in respect of rights granted by a deed of grant dated 13 May 2008 registered under title DY490176)
4	4/14	All interests in land comprising approximately 1,360 square metres of land, footway and ramp to pedestrian bridge (A38)	Severn Trent Water Limited Severn Trent Centre 2 St John's Street Coventry CV1 2LZ (Co. No. 02366686) (in respect of a sewer, water main and associated apparatus)
4	4/15	All interests in land comprising approximately 598 square metres of land, footway and ramp to pedestrian bridge (A38)	National Grid Gas Plc 1-3 Strand London WC2N 5EH (Co. No. 02006000) (in respect of a gas pipeline and associated apparatus)



Land Plans Sheet No.	Plot Ref	Description of Land	Names Of All Those Entitled to Enjoy Easements Or Other Private Rights Over Land (Including Private Rights Of Navigation Over Water) Which It is Proposed shall Be Extinguished, Suspended Or Interfered With
			Severn Trent Water Limited Severn Trent Centre 2 St John's Street Coventry CV1 2LZ (Co. No. 02366686) (in respect of a water main and associated apparatus)  Openreach Limited Kelvin House 123 Judd Street London United Kingdom WC1H 9NP (Co. No. 10690039) (in respect of an underground telecommunications cable and associated apparatus)
5	5/1	Tomporary passassion and use of	Severn Trent Water I imited
J	3/1	Temporary possession and use of land comprising approximately 85,363 square metres of lake and parkland (Markeaton Park)	Severn Trent Water Limited Severn Trent Centre 2 St John's Street Coventry CV1 2LZ (Co. No. 02366686) (in respect of an abandoned sewer and associated apparatus)
5	5/2	Temporary possession and use of land comprising approximately 506 square metres of parkland (Markeaton Park)	Severn Trent Water Limited Severn Trent Centre 2 St John's Street Coventry CV1 2LZ



Land Plans Sheet No.	Plot Ref	Description of Land	Names Of All Those Entitled to Enjoy Easements Or Other Private Rights Over Land (Including Private Rights Of Navigation Over Water) Which It is Proposed shall Be Extinguished, Suspended Or Interfered With
			(Co. No. 02366686)
5	5/3a	All interests in land comprising approximately 4,236 square metres of open parkland, highway (A38) and verge	(in respect of an abandoned sewer and associated apparatus)  Western Power Distribution (West Midlands East Midlands) Plc Avonbank Feeder Road Bristol BS2 0TB (Co. No. 0360057402366923) (in respect of a high voltage electricity cable and associated apparatus)  Severn Trent Water Limited Severn Trent Centre 2 St John's Street Coventry CV1 2LZ (Co. No. 02366686) (in respect of a sewer, water main and associated apparatus)
6	6/2	Temporary possession and use of land and acquisition of rights over land comprising approximately 46,221 square metres of agricultural land (Holm Nook Farm)	Severn Trent Water Limited Severn Trent Centre 2 St John's Street Coventry CV1 2LZ (Co. No. 02366686) (in respect of an abandoned sewer and associated apparatus) Severn Trent Water Limited Severn Trent Centre 2 St John's Street



Land Plans Sheet No.	Plot Ref	Description of Land	Names Of All Those Entitled to Enjoy Easements Or Other Private Rights Over Land (Including Private Rights Of Navigation Over Water) Which It is Proposed shall Be Extinguished, Suspended Or Interfered With
			Coventry CV1 2LZ (Co. No. 02366686) (in respect of a water main and associated apparatus)
7	7/1a	Temporary possession and use of land comprising approximately 487 square metres of highway (junction of A6 Duffield Road and Ford Lane), footway and verge	National Grid Gas Plc 1-3 Strand London WC2N 5EH (Co. No. 02006000) (in respect of a gas pipeline and associated apparatus)  Western Power Distribution (West Midlands East Midlands) Plc Avonbank Feeder Road Bristol BS2 0TB (Co. No. 0360057402366923) (in respect of a high voltage electricity cable and associated apparatus)  Severn Trent Water Limited Severn Trent Centre 2 St John's Street Coventry CV1 2LZ (Co. No. 02366686) (in respect of a water main, sewer and associated apparatus)



Land Plans Sheet No.	Plot Ref	Description of Land	Names Of All Those Entitled to Enjoy Easements Or Other Private Rights Over Land (Including Private Rights Of Navigation Over Water) Which It is Proposed shall Be Extinguished, Suspended Or Interfered With
			Openreach Limited Kelvin House 123 Judd Street London United Kingdom WC1H 9NP (Co. No. 10690039) (in respect of an underground telecommunications cable and associated apparatus)  Virgin Media Limited Media House Bartley Wood Business Park Hook Hampshire RG27 9UP (Co. No. 02591237) (in respect of an underground telecommunications cable and associated apparatus)
7	7/1b	Temporary possession and use of land comprising approximately 448 square metres of highway (junction of A6 Duffield Road and Ford Lane), footway and verge	National Grid Gas Plc  1-3 Strand  London  WC2N 5EH  (Co. No. 02006000)  (in respect of a gas pipeline and associated apparatus)  Western Power Distribution (West Midlands East Midlands) Plc  Avonbank Feeder Road  Bristol  BS2 0TB

Land Plans Sheet No.	Plot Ref	Description of Land	Names Of All Those Entitled to Enjoy Easements Or Other Private Rights Over Land (Including Private Rights Of Navigation Over Water) Which It is Proposed shall Be Extinguished, Suspended Or Interfered With
			(Co. No. 0360057402366923) (in respect of a high voltage electricity cable and associated apparatus)
			Severn Trent Water Limited Severn Trent Centre 2 St John's Street Coventry CV1 2LZ (Co. No. 02366686) (in respect of a water main, sewer and associated apparatus)
			Openreach Limited Kelvin House 123 Judd Street London United Kingdom WC1H 9NP (Co. No. 10690039) (in respect of an underground telecommunications cable and associated apparatus)
			Virgin Media Limited Media House Bartley Wood Business Park Hook Hampshire RG27 9UP (Co. No. 02591237) (in respect of an underground telecommunications cable and associated apparatus)



7	7/1c	Temporary possession and use of	National Grid Gas Plc
		land comprising approximately	1-3 Strand
		171 square metres of highway	London
		(junction of A6 Duffield Road and	WC2N 5EH
		Ford Lane) and verge	(Co. No. 02006000)
			(in respect of a gas pipeline and associated apparatus)
			Western Power Distribution (West Midlands East Midlands) Plc
			Avonbank
			Feeder Road
			Bristol
			BS2 0TB
			(Co. No. <del>03600574</del> 02366923)
			(in respect of a high voltage electricity cable and associated apparatus)
			Severn Trent Water Limited
			Severn Trent Centre
			2 St John's Street
			Coventry
			CV1 2LZ
			(Co. No. 02366686)
			(in respect of a water main, sewer and associated apparatus)
			Openreach Limited
			Kelvin House
			123 Judd Street
			London
			United Kingdom
			WC1H 9NP
			(Co. No. 10690039) (in respect of an underground telecommunications cable and associated apparatus)
			(in respect of an underground teleconfindincations cable and associated apparatus)
			Virgin Media Limited
			Media House

Planning Inspectorate Scheme Ref: TR010022 Application Document Ref: TR010022/APP/4.3



Land Plans Sheet No.	Plot Ref	Description of Land	Names Of All Those Entitled to Enjoy Easements Or Other Private Rights Over Land (Including Private Rights Of Navigation Over Water) Which It is Proposed shall Be Extinguished, Suspended Or Interfered With
			Bartley Wood Business Park Hook Hampshire RG27 9UP (Co. No. 02591237) (in respect of an underground telecommunications cable and associated apparatus)
7	7/1d	Temporary possession and use of land comprising approximately 127 square metres of highway (junction of A6 Duffield Road and Ford Lane) footway and verge	National Grid Gas Plc  1-3 Strand London WC2N 5EH (Co. No. 02006000) (in respect of a gas pipeline and associated apparatus)  Western Power Distribution (West Midlands East Midlands) Plc Avonbank Feeder Road Bristol BS2 0TB (Co. No. 0360057402366923) (in respect of a high voltage electricity cable and associated apparatus)  Severn Trent Water Limited Severn Trent Centre 2 St John's Street Coventry CV1 2LZ (Co. No. 02366686) (in respect of a water main, sewer and associated apparatus)



Land Plans Sheet No.	Plot Ref	Description of Land	Names Of All Those Entitled to Enjoy Easements Or Other Private Rights Over Land (Including Private Rights Of Navigation Over Water) Which It is Proposed shall Be Extinguished, Suspended Or Interfered With
7	7/1f	Tomporary possession and use of	Openreach Limited Kelvin House 123 Judd Street London United Kingdom WC1H 9NP (Co. No. 10690039) (in respect of an underground telecommunications cable and associated apparatus)  Virgin Media Limited Media House Bartley Wood Business Park Hook Hampshire RG27 9UP (Co. No. 02591237) (in respect of an underground telecommunications cable and associated apparatus)  National Grid Gas Plc
,	7/11	Temporary possession and use of land comprising approximately 332 square metres of highway (Ford Lane) and verge	National Grid Gas Pic 1-3 Strand London WC2N 5EH (Co. No. 02006000) (in respect of a gas pipeline and associated apparatus) Western Power Distribution (West Midlands East Midlands) Pic Avonbank Feeder Road Bristol BS2 0TB



Land Plans Sheet No.	Plot Ref	Description of Land	Names Of All Those Entitled to Enjoy Easements Or Other Private Rights Over Land (Including Private Rights Of Navigation Over Water) Which It is Proposed shall Be Extinguished, Suspended Or Interfered With
7	7/1g	Temporary possession and use of land comprising approximately 16,736 square metres of scrubland, shrubs, trees and river bank of the River Derwent	(Co. No. 0360057402366923) (in respect of a high voltage electricity cable and associated apparatus)  Openreach Limited Kelvin House 123 Judd Street London United Kingdom WC1H 9NP (Co. No. 10690039) (in respect of an underground telecommunications cable and associated apparatus)  Severn Trent Water Limited Severn Trent Centre 2 St John's Street Coventry CV1 2LZ (Co. No. 02366686) (in respect of a water main, sewer and associated apparatus)  Openreach Limited Kelvin House 123 Judd Street London United Kingdom WC1H 9NP (Co. No. 10690039) (in respect of an underground telecommunications cable and associated apparatus)
7	7/1h	Temporary possession and use of land comprising approximately 60	National Grid Gas Plc 1-3 Strand



Land Plans Sheet No.	Plot Ref	Description of Land	Names Of All Those Entitled to Enjoy Easements Or Other Private Rights Over Land (Including Private Rights Of Navigation Over Water) Which It is Proposed shall Be Extinguished, Suspended Or Interfered With
		square metres of highway (Ford Lane) and verge	London WC2N 5EH (Co. No. 02006000) (in respect of a gas pipeline and associated apparatus)  Western Power Distribution (West Midlands East Midlands) Plc Avonbank Feeder Road Bristol BS2 0TB (Co. No. 0360057402366923) (in respect of a high voltage electricity cable and associated apparatus)
7	7/1i	Temporary possession and use of land comprising approximately 9 square metres of footway and verge (Ford Lane)	National Grid Gas Plc  1-3 Strand London WC2N 5EH (Co. No. 02006000) (in respect of a gas pipeline and associated apparatus)  Western Power Distribution (West Midlands East Midlands) Plc Avonbank Feeder Road Bristol BS2 0TB (Co. No. 0360057402366923) (in respect of a high voltage electricity cable and associated apparatus)
7	7/1j	Temporary possession and use of land comprising approximately 40 square metres of highway (Ford	Openreach Limited Kelvin House 123 Judd Street



Land Plans Sheet No.	Plot Ref	Description of Land	Names Of All Those Entitled to Enjoy Easements Or Other Private Rights Over Land (Including Private Rights Of Navigation Over Water) Which It is Proposed shall Be Extinguished, Suspended Or Interfered With
		Lane)	London United Kingdom WC1H 9NP (Co. No. 10690039) (in respect of an underground telecommunications cable and associated apparatus)
7	7/2	Temporary possession and use of land comprising approximately 1,670 square metres of highway (junction of A6 Duffield Road and Ford Lane) and verge	National Grid Gas Plc  1-3 Strand London WC2N 5EH (Co. No. 02006000) (in respect of a gas pipeline and associated apparatus)  Western Power Distribution (West Midlands East Midlands) Plc Avonbank Feeder Road Bristol BS2 0TB (Co. No. 0360057402366923) (in respect of a high voltage electricity cable and associated apparatus)  Severn Trent Water Limited Severn Trent Centre 2 St John's Street Coventry CV1 2LZ (Co. No. 02366686) (in respect of a water main, sewer and associated apparatus)  Openreach Limited



Land Plans Sheet No.	Plot Ref	Description of Land	Names Of All Those Entitled to Enjoy Easements Or Other Private Rights Over Land (Including Private Rights Of Navigation Over Water) Which It is Proposed shall Be Extinguished, Suspended Or Interfered With
7	7/3b	All interests in land comprising approximately 4,609 square metres of highway (A38), layby, verge and bridge over River Derwent (excluding interests owned by the Environment Agency)	Kelvin House 123 Judd Street London United Kingdom WC1H 9NP (Co. No. 10690039) (in respect of an underground telecommunications cable and associated apparatus)  Virgin Media Limited Media House Bartley Wood Business Park Hook Hampshire RG27 9UP (Co. No. 02591237) (in respect of an underground telecommunications cable and associated apparatus)  Severn Trent Water Limited Severn Trent Centre 2 St John's Street Coventry CV1 2LZ (Co. No. 02366686) (in respect of a water main, sewer and associated apparatus)  Openreach Limited Kelvin House
			123 Judd Street London United Kingdom



Land Plans Sheet No.	Plot Ref	Description of Land	Names Of All Those Entitled to Enjoy Easements Or Other Private Rights Over Land (Including Private Rights Of Navigation Over Water) Which It is Proposed shall Be Extinguished, Suspended Or Interfered With
			WC1H 9NP (Co. No. 10690039) (in respect of an underground telecommunications cable and associated apparatus)
7	7/3c	All interests in land comprising approximately 7,379 square metres of highway (A38) embankment, verge and bridge over River Derwent  (excluding interests owned by the Environment Agency)	Severn Trent Water Limited Severn Trent Centre 2 St John's Street Coventry CV1 2LZ (Co. No. 02366686) (in respect of a water main and associated apparatus)
7	7/3d	All interests in land comprising approximately 9,877 square metres of highway (A38 and Ford Lane) verge, embankment, footway and cycleway	Openreach Limited Kelvin House 123 Judd Street London United Kingdom WC1H 9NP (Co. No. 10690039) (in respect of an underground telecommunications cable and associated apparatus)
7	7/3e	All interests in land comprising approximately 269 square metres of highway (Ford Lane), verge and trees	Openreach Limited Kelvin House 123 Judd Street London United Kingdom WC1H 9NP (Co. No. 10690039) (in respect of an underground telecommunications cable and associated apparatus)
7	7/3f	All interests in land comprising approximately 150 square metres	National Grid Gas Plc 1-3 Strand



Land Plans Sheet No.	Plot Ref	Description of Land	Names Of All Those Entitled to Enjoy Easements Or Other Private Rights Over Land (Including Private Rights Of Navigation Over Water) Which It is Proposed shall Be Extinguished, Suspended Or Interfered With
		of footway, highway (Ford Lane) and verge	London WC2N 5EH (Co. No. 02006000) (in respect of a gas pipeline and associated apparatus)  Western Power Distribution (West Midlands East Midlands) Plc Avonbank Feeder Road Bristol BS2 0TB (Co. No. 0360057402366923) (in respect of a high voltage electricity cable and associated apparatus)  Openreach Limited Kelvin House 123 Judd Street London United Kingdom WC1H 9NP (Co. No. 10690039) (in respect of an underground telecommunications cable and associated apparatus)



Land Plans Sheet No.	Plot Ref	Description of Land	Names Of All Those Entitled to Enjoy Easements Or Other Private Rights Over Land (Including Private Rights Of Navigation Over Water) Which It is Proposed shall Be Extinguished, Suspended Or Interfered With
7	7/3g	All interests in land comprising approximately 207 square metres of verge and trees to the north off Ford Lane	Western Power Distribution (West Midlands East Midlands) Plc Avonbank Feeder Road Bristol BS2 0TB (Co. No. 0360057402366923) (in respect of a high voltage electricity cable and associated apparatus)  Openreach Limited Kelvin House 123 Judd Street London United Kingdom WC1H 9NP (Co. No. 10690039) (in respect of an underground telecommunications cable and associated apparatus)
7	7/4	All interests in land comprising approximately 1,136 square metres of highway (southbound carriageway of the A38) and verge	Severn Trent Water Limited Severn Trent Centre 2 St John's Street Coventry CV1 2LZ (Co. No. 02366686) (in respect of an abandoned sewer and associated apparatus)
7	7/5	Temporary possession and use of land and acquisition of rights over land comprising approximately 28,598 square metres of agricultural land (Holm Nook Farm)	National Grid Gas Plc 1-3 Strand London WC2N 5EH (Co. No. 02006000) (in respect of a gas pipeline and associated apparatus)



Land Plans Sheet No.	Plot Ref	Description of Land	Names Of All Those Entitled to Enjoy Easements Or Other Private Rights Over Land (Including Private Rights Of Navigation Over Water) Which It is Proposed shall Be Extinguished, Suspended Or Interfered With
7	7/6	Tompromy passagion and use of	Severn Trent Water Limited Severn Trent Centre 2 St John's Street Coventry CV1 2LZ (Co. No. 02366686) (in respect of an abandoned sewer, water main and associated apparatus)
7	7/6	Temporary possession and use of land comprising approximately 2,664 square metres of agricultural land and River Derwent bank (Holme Nook Farm)	National Grid Gas Plc 1-3 Strand London WC2N 5EH (Co. No. 02006000) (in respect of a gas pipeline and associated apparatus)
7	7/7a	Temporary possession and use of land comprising approximately 8,876 square metres of pastureland, trees and shrubs between the A38 and River Derwent	Severn Trent Water Limited Severn Trent Centre 2 St John's Street Coventry CV1 2LZ (Co. No. 02366686) (in respect of an abandoned sewer, water main and associated apparatus)  Florence Ann Bannister 2 Sedgwick Street Langley Mill Derbyshire (in respect of a covenant not to use the property for residential development or any other purpose other than agriculture or equestrian registered under title DY150531)



Land Plans Sheet No.	Plot Ref	Description of Land	Names Of All Those Entitled to Enjoy Easements Or Other Private Rights Over Land (Including Private Rights Of Navigation Over Water) Which It is Proposed shall Be Extinguished, Suspended Or Interfered With
			Margaret Jean Payton 46 Chestnut Grove Etwall Derbyshire DE65 6NG (in respect of a transfer of land with a restriction of the use for agricultural or equestrian use only dated 14 January 2005 registered under title DY150531)
7	7/7b	Temporary possession and use of land comprising approximately 4,862 square metres of pastureland, trees and shrubs between the A38 and River Derwent	Severn Trent Water Limited Severn Trent Centre 2 St John's Street Coventry CV1 2LZ (Co. No. 02366686) (in respect of an abandoned sewer and water main and associated apparatus)
			Florence Ann Bannister 2 Sedgwick Street Langley Mill Derbyshire (in respect of a covenant not to use the property for residential development or any other purpose other than agriculture or equestrian registered under title DY150531)
			Margaret Jean Payton 46 Chestnut Grove Etwall Derbyshire DE65 6NG (in respect of a transfer of land with a restriction of the use for agricultural or equestrian use only dated 14 January 2005 registered under title DY150531)



Land Plans Sheet No.	Plot Ref	Description of Land	Names Of All Those Entitled to Enjoy Easements Or Other Private Rights Over Land (Including Private Rights Of Navigation Over Water) Which It is Proposed shall Be Extinguished, Suspended Or Interfered With
7	7/9	Temporary possession and use of land comprising approximately 688 square metres of highway (Ford Lane) and verge adjacent to the junction with Lambourn Drive	Western Power Distribution (West Midlands East Midlands) Plc Avonbank Feeder Road Bristol BS2 0TB (Co. No. 0360057402366923) (in respect of a high voltage electricity cable and associated apparatus)
7	7/10	Temporary possession and use of land comprising approximately 1,190 square metres of highway (Ford Lane and Lambourn Drive) footway, verge and grassland	Western Power Distribution (West Midlands East Midlands) Plc Avonbank Feeder Road Bristol BS2 0TB (Co. No. 0360057402366923) (in respect of a high voltage electricity cable and associated apparatus)  Openreach Limited Kelvin House 123 Judd Street London United Kingdom WC1H 9NP (Co. No. 10690039) (in respect of an underground telecommunications cable and associated apparatus)  Virgin Media Limited Media House Bartley Wood Business Park Hook Hampshire



Land Plans Sheet No.	Plot Ref	Description of Land	Names Of All Those Entitled to Enjoy Easements Or Other Private Rights Over Land (Including Private Rights Of Navigation Over Water) Which It is Proposed shall Be Extinguished, Suspended Or Interfered With
			RG27 9UP (Co. No. 02591237)
			(in respect of an underground telecommunications cable and associated apparatus)
7	7/12	Temporary possession and use of	National Grid Gas Plc
		land comprising approximately	1-3 Strand
		939 square metres of highway	London
		(Ford Lane) and verge	WC2N 5EH
			(Co. No. 02006000)
			(in respect of a gas pipeline and associated apparatus)
			Western Power Distribution (West Midlands East Midlands) Plc
			Avonbank
			Feeder Road
			Bristol
			BS2 0TB
			(Co. No. 0360057402366923)
			(in respect of a high voltage electricity cable and associated apparatus)
			Openreach Limited
			Kelvin House
			123 Judd Street
			London
			United Kingdom
			WC1H 9NP
			(Co. No. 10690039)
			(in respect of an underground telecommunications cable and associated apparatus)



Land Plans Sheet No.	Plot Ref	Description of Land	Names Of All Those Entitled to Enjoy Easements Or Other Private Rights Over Land (Including Private Rights Of Navigation Over Water) Which It is Proposed shall Be Extinguished, Suspended Or Interfered With
7	7/13	Temporary possession and use of land comprising approximately 1,388 square metres of footway, cycleway, highway (Ford Lane) and bridge over the River Derwent  (excluding interests owned by the Environment Agency)	National Grid Gas Plc 1-3 Strand London WC2N 5EH (Co. No. 02006000) (in respect of a gas pipeline and associated apparatus)  Western Power Distribution (West Midlands East Midlands) Plc Avonbank Feeder Road Bristol BS2 0TB (Co. No. 0360057402366923) (in respect of a high voltage electricity cable and associated apparatus)  Openreach Limited Kelvin House 123 Judd Street London United Kingdom WC1H 9NP (Co. No. 10690039) (in respect of an underground telecommunications cable and associated apparatus)
7	7/14	Temporary possession and use of land comprising approximately 2,621 square metres of scrubland and trees south of the A38 and east of the River Derwent	Severn Trent Water Limited Severn Trent Centre 2 St John's Street Coventry CV1 2LZ (Co. No. 02366686)



Land Plans Sheet No.	Plot Ref	Description of Land	Names Of All Those Entitled to Enjoy Easements Or Other Private Rights Over Land (Including Private Rights Of Navigation Over Water) Which It is Proposed shall Be Extinguished, Suspended Or Interfered With
7	7/45	All interests in lead commining	(in respect of a water main and associated apparatus)
7	7/15	All interests in land comprising approximately 335 square metres	Severn Trent Water Limited Severn Trent Centre
		of scrubland and trees south of	2 St John's Street
		the A38 and east of the River	Coventry
		Derwent	CV1 2LŽ
			(Co. No. 02366686)
			(in respect of a water main and associated apparatus)
7	7/17a	Temporary possession and use of	National Grid Gas Plc
		land comprising approximately	1-3 Strand
		2,016 square metres of	London WC2N 5EH
		grassland, access track, trees and scrubland south of the A38	(Co. No. 02006000)
		and east of the River Derwent	(in respect of a gas pipeline and associated apparatus)
			Severn Trent Water Limited
			Severn Trent Centre
			2 St John's Street
			Coventry
			CV1 2LZ (Co. No. 02366686)
			(in respect of a water main and associated apparatus)
7	7/17b	All interests in land comprising	Severn Trent Water I imited
	.,	approximately 2,250 square	Severn Trent Centre
		metres of grassland, access	2 St John's Street
		track, trees and scrubland south	Coventry
		of the A38 and east of the River	CV1 2LZ
		Derwent	(Co. No. 02366686)
			(in respect of a water main and associated apparatus)



Land Plans Sheet No.	Plot Ref	Description of Land	Names Of All Those Entitled to Enjoy Easements Or Other Private Rights Over Land (Including Private Rights Of Navigation Over Water) Which It is Proposed shall Be Extinguished, Suspended Or Interfered With
8	8/1	Temporary possession and use of land comprising approximately 40,721 square metres of open scrubland, and trees west of Alfreton Road (B6179)	Millennium Isle of Man Limited c/o D. M. Winterbotham Millennium House Victoria Road Douglas Isle of Man (Co. No. 098630C) (in respect of an Option Agreement dated 7 September 2018)
8	8/2	Temporary possession and use of land comprising approximately 682 square metres of highway (Ford Lane), verge and trees	National Grid Gas Plc  1-3 Strand London WC2N 5EH (Co. No. 02006000) (in respect of a gas pipeline and associated apparatus)  Western Power Distribution (West Midlands East Midlands) Plc Avonbank Feeder Road Bristol BS2 0TB (Co. No. 0360057402366923) (in respect of a high voltage electricity cable and associated apparatus)  Openreach Limited Kelvin House 123 Judd Street London





Land Plans Sheet No.	Plot Ref	Description of Land	Names Of All Those Entitled to Enjoy Easements Or Other Private Rights Over Land (Including Private Rights Of Navigation Over Water) Which It is Proposed shall Be Extinguished, Suspended Or Interfered With
			United Kingdom WC1H 9NP
			(Co. No. 10690039)
			(in respect of an underground telecommunications cable and associated apparatus)
8	8/3a	Temporary possession and use of	National Grid Gas Plc
		land comprising approximately	1-3 Strand
		6,766 square metres of works	London
		yard at Talbot Farm Nursery	WC2N 5EH
			(Co. No. 02006000)
	- /- :		(in respect of a gas pipeline and associated apparatus)
8	8/3b	All interests in land comprising	National Grid Gas Plc
		approximately 3,522 square	1-3 Strand London
		metres of grassland, trees and scrubland south of the A38 and	Condon   WC2N 5EH
		west of the Midlands Main Line	(Co. No. 02006000)
		railway	(in respect of a gas pipeline and associated apparatus)
8	8/3c	Temporary possession and use of	National Grid Gas Plc
		land comprising approximately	1-3 Strand
		1,507 square metres of	London
		grassland, access track, trees	WC2N 5EH
		and scrubland south of the A38	(Co. No. 02006000)
		and east of the River Derwent	(in respect of a gas pipeline and associated apparatus)
8	8/4a	All interests in land comprising	National Grid Gas Plc
		approximately 5,651 square	1-3 Strand
		metres of highway (A38),	London WC2N 5EH
		embankment and verge	(Co. No. 02006000)
			(in respect of a gas pipeline and associated apparatus)





Land Plans Sheet No.	Plot Ref	Description of Land	Names Of All Those Entitled to Enjoy Easements Or Other Private Rights Over Land (Including Private Rights Of Navigation Over Water) Which It is Proposed shall Be Extinguished, Suspended Or Interfered With
8	8/4d	All interests in land comprising approximately 13,004 square metres of highway (A38 and Little Eaton roundabout), embankment, footway, cycleway and verge	National Grid Gas Plc 1-3 Strand London WC2N 5EH (Co. No. 02006000) (in respect of a gas pipeline and associated apparatus)  Western Power Distribution (West Midlands East Midlands) Plc Avonbank Feeder Road Bristol BS2 0TB (Co. No. 0360057402366923) (in respect of a high voltage electricity cable and associated apparatus)  Openreach Limited Kelvin House 123 Judd Street London United Kingdom WC1H 9NP (Co. No. 10690039) (in respect of an underground telecommunications cable and associated apparatus)
8	8/4e	All interests in land comprising approximately 6,080 square metres of highway (B6179, A38, A61 and Little Eaton roundabout), verge, footway and cycleway	National Grid Gas Plc 1-3 Strand London WC2N 5EH (Co. No. 02006000) (in respect of a gas pipeline and associated apparatus)





Land Plans Sheet No.	Plot Ref	Description of Land	Names Of All Those Entitled to Enjoy Easements Or Other Private Rights Over Land (Including Private Rights Of Navigation Over Water) Which It is Proposed shall Be Extinguished, Suspended Or Interfered With
8	8/4f	All interests in land comprising approximately 36 square metres of highway (northbound carriageway A61) footway, cycleway, verge and culvert	Western Power Distribution (West-Midlands East Midlands) Plc Avonbank Feeder Road Bristol BS2 0TB (Co. No. 0360057402366923) (in respect of a high voltage electricity cable and associated apparatus)  Openreach Limited Kelvin House 123 Judd Street London United Kingdom WC1H 9NP (Co. No. 10690039) (in respect of an underground telecommunications cable and associated apparatus)  National Grid Gas Plc 1-3 Strand London WC2N 5EH (Co. No. 02006000) (in respect of a gas pipeline and associated apparatus)  Openreach Limited Kelvin House 123 Judd Street London United Kingdom



Land Plans Sheet No.	Plot Ref	Description of Land	Names Of All Those Entitled to Enjoy Easements Or Other Private Rights Over Land (Including Private Rights Of Navigation Over Water) Which It is Proposed shall Be Extinguished, Suspended Or Interfered With
			WC1H 9NP (Co. No. 10690039) (in respect of an underground telecommunications cable and associated apparatus)
8	8/4g	All interests in land comprising approximately 4,147 square metres of highway (A38, Little Eaton roundabout and A61), verge, cycleway and Dam Brook	Western Power Distribution (West Midlands East Midlands) Plc Avonbank Feeder Road Bristol BS2 0TB (Co. No. 0360057402366923) (in respect of a high voltage electricity cable and associated apparatus)  Severn Trent Water Limited Severn Trent Centre 2 St John's Street Coventry CV1 2LZ (Co. No. 02366686) (in respect of a water main and associated apparatus)
8	8/4i	All interests in land comprising approximately 1,399 square metres of highway (A38 and Little Eaton roundabout), verge and Dam Brook	Western Power Distribution (West Midlands East Midlands) Plc Avonbank Feeder Road Bristol BS2 0TB (Co. No. 0360057402366923) (in respect of a high voltage electricity cable and associated apparatus)
8	8/4j	All interests in land comprising approximately 3,939 square metres of highway (A38), verge, trees, footways, cycleways and	Western Power Distribution (West Midlands East Midlands) Plc Avonbank Feeder Road Bristol



Land Plans Sheet No.	Plot Ref	Description of Land	Names Of All Those Entitled to Enjoy Easements Or Other Private Rights Over Land (Including Private Rights Of Navigation Over Water) Which It is Proposed shall Be Extinguished, Suspended Or Interfered With
		Dam Brook	BS2 0TB (Co. No. 0360057402366923) (in respect of a high voltage electricity cable and associated apparatus)  Severn Trent Water Limited Severn Trent Centre 2 St John's Street Coventry CV1 2LZ (Co. No. 02366686) (in respect of a water main and associated apparatus)
8	8/4k	All interests in land comprising approximately 878 square metres of highway (B6179), verge, access, footway and cycleway	Western Power Distribution (West Midlands East Midlands) Plc Avonbank Feeder Road Bristol BS2 0TB (Co. No. 0360057402366923) (in respect of a high voltage electricity cable and associated apparatus)  Severn Trent Water Limited Severn Trent Centre 2 St John's Street Coventry CV1 2LZ (Co. No. 02366686) (in respect of water main and associated apparatus)



Land Plans Sheet No.	Plot Ref	Description of Land	Names Of All Those Entitled to Enjoy Easements Or Other Private Rights Over Land (Including Private Rights Of Navigation Over Water) Which It is Proposed shall Be Extinguished, Suspended Or Interfered With
8	8/41	All interests in land comprising approximately 412 square metres of highway (B6179), verge, footway and cycleway	National Grid Gas Plc 1-3 Strand London WC2N 5EH (Co. No. 02006000) (in respect of a gas pipeline and associated apparatus)  Western Power Distribution (West Midlands East Midlands) Plc Avonbank Feeder Road Bristol BS2 0TB (Co. No. 0360057402366923) (in respect of a high voltage electricity cable and associated apparatus)  Openreach Limited Kelvin House 123 Judd Street London United Kingdom WC1H 9NP (Co. No. 10690039) (in respect of an underground telecommunications cable and associated apparatus)
8	8/4m	All interests in land comprising approximately 597 square metres of grassland and scrubland between B6179 and A38	Western Power Distribution (West Midlands East Midlands) Plc Avonbank Feeder Road Bristol BS2 0TB (Co. No. 0360057402366923)





Land Plans Sheet No.	Plot Ref	Description of Land	Names Of All Those Entitled to Enjoy Easements Or Other Private Rights Over Land (Including Private Rights Of Navigation Over Water) Which It is Proposed shall Be Extinguished, Suspended Or Interfered With
			(in respect of a high voltage electricity cable and associated apparatus)  Severn Trent Water Limited Severn Trent Centre 2 St John's Street Coventry CV1 2LZ (Co. No. 02366686)
8	8/12	All interests in land comprising approximately 167 square metres of highway (A61)	(in respect of a sewer, water main and associated apparatus)  Severn Trent Water Limited  Severn Trent Centre  2 St John's Street  Coventry  CV1 2LZ  (Co. No. 02366686)  (in respect of a water main and associated apparatus)  Openreach Limited  Kelvin House  123 Judd Street  London  United Kingdom  WC1H 9NP  (Co. No. 10690039)  (in respect of an underground telecommunications cable and associated apparatus)



8	8/13	All interests in land comprising approximately 5,120 square metres of highway (B6179, A38, A61 and Little Eaton roundabout), verge, footway and cycleway	National Grid Gas Plc 1-3 Strand London WC2N 5EH (Co. No. 02006000) (in respect of a gas pipeline and associated apparatus)
			Western Power Distribution (West-Midlands East Midlands) Plc Avonbank Feeder Road Bristol
			BS2 0TB
			(Co. No. 0360057402366923)
			(in respect of a high voltage electricity cable and associated apparatus)
			Severn Trent Water Limited
			Severn Trent Centre
			2 St John's Street
			CV1 2LZ
			(Co. No. 02366686)
			(in respect of a water main and associated apparatus)
			Openreach Limited
			Kelvin House
			123 Judd Street
			London
			United Kingdom WC1H 9NP
			(Co. No. 10690039)
			(in respect of an underground telecommunications cable and associated apparatus)
8	8/14	All interests in land comprising	Severn Trent Water Limited
		approximately 1,576 square	Severn Trent Centre
		metres of trees and shrubs east	2 St John's Street





Land Plans Sheet No.	Plot Ref	Description of Land	Names Of All Those Entitled to Enjoy Easements Or Other Private Rights Over Land (Including Private Rights Of Navigation Over Water) Which It is Proposed shall Be Extinguished, Suspended Or Interfered With
		of the A61	Coventry CV1 2LZ (Co. No. 02366686) (in respect of a sewer and associated apparatus)
8	8/15	Temporary possession and use of land comprising approximately 1,764 square metres of agricultural land east of the A61	Severn Trent Water Limited Severn Trent Centre 2 St John's Street Coventry CV1 2LZ (Co. No. 02366686) (in respect of sewer and associated apparatus)
8	8/16a	All interests in land comprising approximately 22,936 square metres of agricultural land at Church Farm	Severn Trent Water Limited Severn Trent Centre 2 St John's Street Coventry CV1 2LZ (Co. No. 02366686) (in respect of sewer and associated apparatus)
8	8/17	All interests in land comprising approximately 1,950 square metres of highway (A38 and Little Eaton roundabout), verges and Dam Brook	Western Power Distribution (West Midlands East Midlands) Plc Avonbank Feeder Road Bristol BS2 0TB (Co. No. 0360057402366923) (in respect of a high voltage electricity cable and associated apparatus)
8	8/18	Temporary possession and use of land comprising approximately 311 square metres of highway (Ford Lane) and verge	National Grid Gas Plc 1-3 Strand London WC2N 5EH





Land Plans Sheet No.	Plot Ref	Description of Land	Names Of All Those Entitled to Enjoy Easements Or Other Private Rights Over Land (Including Private Rights Of Navigation Over Water) Which It is Proposed shall Be Extinguished, Suspended Or Interfered With
			(Co. No. 02006000) (in respect of a gas pipeline and associated apparatus)  Western Power Distribution (West Midlands East Midlands) Plc Avonbank Feeder Road Bristol BS2 0TB (Co. No. 0360057402366923) (in respect of a high voltage electricity cable and associated apparatus)  Openreach Limited Kelvin House 123 Judd Street London United Kingdom WC1H 9NP (Co. No. 10690039) (in respect of an underground telecommunications cable and associated apparatus)
8	8/19	Temporary possession and use of land comprising approximately 530 square metres of highway (Ford Lane), verge and grassland	National Grid Gas Plc 1-3 Strand London WC2N 5EH (Co. No. 02006000) (in respect of a gas pipeline and associated apparatus) Western Power Distribution (West Midlands East Midlands) Plc Avonbank Feeder Road



Land Plans Sheet No.	Plot Ref	Description of Land	Names Of All Those Entitled to Enjoy Easements Or Other Private Rights Over Land (Including Private Rights Of Navigation Over Water) Which It is Proposed shall Be Extinguished, Suspended Or Interfered With
8	8/20	All interests in land comprising approximately 2,588 square metres of highway (B6179 and A38), verge, access, footway, cycleway and trees	Bristol BS2 0TB (Co. No. 0360057402366923) (in respect of a high voltage electricity cable and associated apparatus)  Severn Trent Water Limited Severn Trent Centre 2 St John's Street Coventry CV1 2LZ (Co. No. 02366686) (in respect of a water main and associated apparatus)  National Grid Gas Plc 1-3 Strand London WC2N 5EH (Co. No. 02006000) (in respect of a gas pipeline and associated apparatus)  Western Power Distribution (West-MidlandsEast Midlands) Plc Avonbank Feeder Road Bristol BS2 0TB (Co. No. 0360057402366923) (in respect of a high voltage electricity cable and associated apparatus)  Severn Trent Water Limited Severn Trent Water Limited Severn Trent Centre



Description of Land	Names Of All Those Entitled to Enjoy Easements Or Other Private Rights Over Land (Including Private Rights Of Navigation Over Water) Which It is Proposed shall Be Extinguished, Suspended Or Interfered With
Temporary possession and use of land and acquisition of rights over land comprising approximately 1,492 square metres of trees and shrubs south of Derby Garden Centre between B6179 and A38	2 St John's Street Coventry CV1 2LZ (Co. No. 02366686) (in respect of a sewer, water main and associated apparatus)  Openreach Limited Kelvin House 123 Judd Street London United Kingdom WC1H 9NP (Co. No. 10690039) (in respect of an underground telecommunications cable and associated apparatus)  Severn Trent Water Limited Severn Trent Centre 2 St John's Street Coventry CV1 2LZ (Co. No. 02366686) (in respect of a sewer, water main and associated apparatus)  National Westminster Bank Plc 135 Bishopsgate London EC2M 3UR  Sarah Louise Hodgkinson Two Hoots
	Temporary possession and use of land and acquisition of rights over land comprising approximately 1,492 square metres of trees and shrubs south of Derby Garden



Land Plans Sheet No.	Plot Ref	Description of Land	Names Of All Those Entitled to Enjoy Easements Or Other Private Rights Over Land (Including Private Rights Of Navigation Over Water) Which It is Proposed shall Be Extinguished, Suspended Or Interfered With
			Vicarage Lane Little Eaton (in respect of a restriction under conveyance dated 30 December 1980)  The Royal Bank of Scotland International Limited trading as Natwest PO Box 64 Royal Bank House 71 Bath Street St Helier Jersey JE4 8PJ
9	9/1	Temporary possession and use of land comprising approximately 11,475 square metres of open scrubland and trees west of Alfreton Road (B6179)	Millennium Isle of Man Limited c/o D. M. Winterbotham Millennium House Victoria Road Douglas Isle of Man (Co. No. 098630C) (in respect of an Option Agreement dated 7 September 2018)



Land Plans Sheet No.	Plot Ref	Description of Land	Names Of All Those Entitled to Enjoy Easements Or Other Private Rights Over Land (Including Private Rights Of Navigation Over Water) Which It is Proposed shall Be Extinguished, Suspended Or Interfered With
9	9/3	Temporary possession and use of land comprising approximately 52,078 square metres of scrubland and trees west of Alfreton Road (B6179)	Millennium Isle of Man Limited c/o D. M. Winterbotham Millennium House Victoria Road Douglas Isle of Man (Co. No. 098630C) (in respect of an Option Agreement dated 7 September 2018)  Western Power Distribution (West Midlands East Midlands) Plc Avonbank Feeder Road Bristol BS2 0TB (Co. No. 0360057402366923) (in respect of a high voltage electricity cable and associated apparatus)  Openreach Limited Kelvin House 123 Judd Street London United Kingdom WC1H 9NP (Co. No. 10690039) (in respect of an underground telecommunications cable and associated apparatus)





Land Plans Sheet No.	Plot Ref	Description of Land	Names Of All Those Entitled to Enjoy Easements Or Other Private Rights Over Land (Including Private Rights Of Navigation Over Water) Which It is Proposed shall Be Extinguished, Suspended Or Interfered With
9	9/4	Temporary possession and use of land comprising approximately 756 square metres of highway (Alfreton Road B6179) and verge	National Grid Gas Plc 1-3 Strand London WC2N 5EH (Co. No. 02006000) (in respect of a gas pipeline and associated apparatus)  Openreach Limited Kelvin House 123 Judd Street London United Kingdom WC1H 9NP (Co. No. 10690039) (in respect of an underground telecommunications cable and associated apparatus)
9	9/5a	All interests in land comprising approximately 385 square metres of highway (Alfreton Road, B6179) and verge	National Grid Gas Plc 1-3 Strand London WC2N 5EH (Co. No. 02006000) (in respect to a gas pipeline and associated apparatus)
9	9/5b	All interests in land comprising approximately 19,888 square metres of highway (A38), trees, embankment and verge	Western Power Distribution (West Midlands East Midlands) Plc Avonbank Feeder Road Bristol BS2 0TB (Co. No. 0360057402366923) (in respect of a high voltage electricity cable and associated apparatus)



Land Plans Sheet No.	Plot Ref	Description of Land	Names Of All Those Entitled to Enjoy Easements Or Other Private Rights Over Land (Including Private Rights Of Navigation Over Water) Which It is Proposed shall Be Extinguished, Suspended Or Interfered With
			Severn Trent Water Limited Severn Trent Centre 2 St John's Street Coventry CV1 2LZ (Co. No. 02366686) (in respect of a water main and associated apparatus)
9	9/5c	All interests in land comprising approximately 2,318 square metres of highway (A38), trees, embankment and verge	Western Power Distribution (West Midlands East Midlands) Plc Avonbank Feeder Road Bristol BS2 0TB (Co. No. 0360057402366923) (in respect of a high voltage electricity cable and associated apparatus)  Severn Trent Water Limited Severn Trent Centre 2 St John's Street Coventry CV1 2LZ (Co. No. 02366686) (in respect of a water main and associated apparatus)  Openreach Limited Kelvin House 123 Judd Street London United Kingdom WC1H 9NP





Land Plans Sheet No.	Plot Ref	Description of Land	Names Of All Those Entitled to Enjoy Easements Or Other Private Rights Over Land (Including Private Rights Of Navigation Over Water) Which It is Proposed shall Be Extinguished, Suspended Or Interfered With
			(Co. No. 10690039) (in respect of an underground telecommunications cable and associated apparatus)
9	9/6a	All interests in land comprising approximately 5,931 square metres of agricultural land and hedgerows at Moor Farm	David Cox The White House Breadsall Priory Moor Road, Morley Derbyshire (in respect of rights to take water from a stream for the purpose of watering livestock dated 15 September 1995 registered under title DY126436)  National Westminster Bank Plc 135 Bishopsgate London EC2M 3UR (in respect of a charge relating to bank lending dated 8 July 2018 registered under title DY126436)  Western Power Distribution (West Midlands East Midlands) Plc Avonbank Feeder Road Bristol BS2 0TB (Co. No. 0360057402366923)
9	9/6b	Temporary possession and use of land and acquisition of rights over land comprising approximately 6,872 square metres of agricultural land and hedgerows (Moor Farm)	(in respect of a high voltage electricity cable and associated electricity apparatus)  David Cox The White House Breadsall Priory Moor Road Morley Derbyshire



Land Plans Sheet No.	Plot Ref	Description of Land	Names Of All Those Entitled to Enjoy Easements Or Other Private Rights Over Land (Including Private Rights Of Navigation Over Water) Which It is Proposed shall Be Extinguished, Suspended Or Interfered With
			(in respect of rights to take water from a stream for the purpose of watering livestock dated 15 September 1995 registered under title DY126436)
			National Westminster Bank Plc 135 Bishopsgate London EC2M 3UR (in respect of a charge relating to bank lending dated 8 July 2018 registered under title DY126436)
			Western Power Distribution (West Midlands East Midlands) Plc Avonbank Feeder Road Bristol BS2 0TB (Co. No. 0360057402366923) (in respect of a high voltage electricity cable and associated apparatus)



## **PART 4: Crown Land interests**

Land Plans Sheet No.	Plot Ref	Description Of Land	Extent of acquisition or use	Owner Of Any Crown Interest In The Land Which Is Proposed To Be Used For The Purposes Of The Order For Which The Application Is Being Made
3	3/5a	Land comprising approximately 113 square metres of grassland (Windmill Hill Lane)	Land to be acquired temporarily and rights to be acquired permanently	The East Midlands Reserve Forces and Cadets Association c/o The Secretary of State for Defence Ministry of Defence Whitehall London SW1A 2HB
3	3/5b	Land comprising approximately 242 square metres of hardstanding (Army Reserve Centre, Windmill Lane, Derby)	Land to be acquired temporarily and rights to be acquired permanently	The East Midlands Reserve Forces and Cadets Association c/o The Secretary of State for Defence Ministry of Defence Whitehall London SW1A 2HB
3	3/5c	Land comprising approximately 6,101 square metres of amenity land (Army Reserve Centre, Windmill Lane, Derby)	Land to be acquired permanently	The East Midlands Reserve Forces and Cadets Association c/o The Secretary of State for Defence Ministry of Defence Whitehall London SW1A 2HB



Land Plans Sheet No.	Plot Ref	Description Of Land	Extent of acquisition or use	Owner Of Any Crown Interest In The Land Which Is Proposed To Be Used For The Purposes Of The Order For Which The Application Is Being Made
3	3/5d	Land comprising approximately 5,410 square metres of amenity land (Army Reserve Centre, Windmill Lane, Derby)	Land to be acquired temporarily and rights to be acquired permanently	The East Midlands Reserve Forces and Cadets Association c/o The Secretary of State for Defence Ministry of Defence Whitehall London SW1A 2HB
3	3/6	Land comprising approximately 174 square metres of verge (Windmill Hill Lane and A38 Kingsway)	Land to be acquired permanently	The East Midlands Reserve Forces and Cadets Association c/o The Secretary of State for Defence Ministry of Defence Whitehall London SW1A 2HB
3	3/7	Land comprising approximately 2,783 square metres of verge (A38 Kingsway)	Land to be acquired permanently	The East Midlands Reserve Forces and Cadets Association c/o The Secretary of State for Defence Ministry of Defence Whitehall London SW1A 2HB



PART 5: Special Parliamentary Procedure, Special Category or Replacement Land

Land Plans Sheet No.	Plot Ref	Description of Land	Land The Acquisition of which Is Subject To Special Parliamentary Procedure, Is Special Category Land Or Is Replacement Land
1	Part of 1/1c	Temporary possession of 11 square metres of plot 1/1c (where all interests in land comprising approximately 9,837 square metres of highway (A38) and verge are sought)	Open Space
1	Part of 1/1d	Temporary possession of 34 square meters of plot 1/1d (where all interests in land comprising approximately 4,247 square metres of highway (A38) and verge are sought)	Open Space
1	Part of 1/2	Temporary possession of 49 square metres of plot 1/2 (where all interests in land comprising approximately 151 square metres of highway (A38) and verge over Bramble Brook are sought)	Open Space
1	Part of 1/4a	Temporary possession of 74,907 square metres of plot 1/4a (where temporary possession and use of land comprising approximately 74,908 square metres of parkland (Mackworth Park) and cycleway is sought)	Open Space
1	1/4b	Temporary possession and use of land and acquisition of rights over land comprising approximately 13,901 square metres of parkland and cycleway (Mackworth Park)	Open Space



Land Plans Sheet No.	Plot Ref	Description of Land	Land The Acquisition of which Is Subject To Special Parliamentary Procedure, Is Special Category Land Or Is Replacement Land
2	2/1a	Temporary possession and use of land comprising approximately 112 square metres of parkland (Mackworth Park) and trees	Open Space
2	2/1b	Temporary possession and use of land and acquisition of rights over land comprising approximately 19,494 square metres of parkland (Mackworth Park), trees, cycleway and footways	Open Space
2	Part of 2/1c	Temporary possession of 1,207 square metres of plot 2/1c (where temporary possession and use of land and acquisition of rights over land comprising approximately 1,276 square metres of parkland (Mackworth Park) and trees is sought)	Open Space
2	2/1d	Temporary possession and use of land comprising approximately 8 square metres of woodland and cycleway south of Greenwich Drive South and west of the A38 Kingsway roundabout	Open Space
2	Part of 2/1e	Permanent acquisition of 60 square metres and temporary possession of 376 square meters of plot 2/1e (where all interests in land comprising approximately 435 square metres of woodland and cycleway south of Greenwich Drive South and west of the A38 Kingsway roundabout are sought)	Open Space



Land Plans Sheet No.	Plot Ref	Description of Land	Land The Acquisition of which Is Subject To Special Parliamentary Procedure, Is Special Category Land Or Is Replacement Land
2	Part of 2/1f	Temporary possession of 2,814 square metres of plot 2/1f (where temporary possession and use of land and acquisition of rights over land comprising approximately 2,839 square metres of parkland, footways and cycleways between Greenwich Drive South and the A38 northbound carriageway is sought)	Open Space
2	2/1g	All interests in land comprising approximately 20 square metres of footway, cycleway and parkland south of Greenwich Drive South	Open Space
2	2/1h	All interests in land comprising approximately 549 square metres of footways, cycleway and parkland between Greenwich Drive South and the A38 northbound carriageway	Open Space
2	Part of 2/1i	Permanent acquisition of 399 square metres of plot 2/1i (where all interests in land comprising approximately 400 square metres of footway, trees and shrubs west of the A38 Kingsway roundabout are sought)	Open Space
2	Part of 2/1r	79 square metres of plot 2/1r (where temporary possession and use of land comprising approximately 1,159 square metres of highway (A38 northbound and southbound carriageways over Brackensdale Avenue) and cycleway is	Replacement Land





Land Plans Sheet No.	Plot Ref	Description of Land	Land The Acquisition of which Is Subject To Special Parliamentary Procedure, Is Special Category Land Or Is Replacement Land
2	Down of O/A o	sought)	Doubeconstant and
2	Part of 2/1s	198 square metres of plot 2/1s (where temporary possession and use of land comprising approximately 2,618 square metres of A38 northbound slip road, footway, grassland and trees at Brackensdale Avenue is sought)	Replacement Land
2	Part 2/2c	Permanent use of 20 square metres of plot 2/2c (where all interests in land comprising approximately 5,578 square metres of highway (A38 and Kingsway roundabout) together with scrubland, shrubs, Bramble Brook and trees between the carriageways and in the middle of the Kingsway roundabout are sought)	Open Space
2	Part 2/2p	23 square metres of plot 2/2p (where all interests in land comprising approximately 211 square metres of A38 northbound carriageway slip road, footways, grassland and trees at Brackensdale Avenue are sought)	Replacement Land
2	Part of 2/2q	462 square meters of plot 2/2q (where all interests in land comprising approximately 1,375 square metres of A38 northbound slip road, footways, grassland and trees at Brackensdale Avenue are sought)	Replacement Land



Land Plans Sheet No.	Plot Ref	Description of Land	Land The Acquisition of which Is Subject To Special Parliamentary Procedure, Is Special Category Land Or Is Replacement Land
2	Part of 2/2s	239 square metres of plot 2/2s (where all interests in land comprising approximately 439 square metres of northbound A38 slip road and verge at Brackensdale Avenue are sought)	Replacement Land
2	Part of 2/2t	383 square metres of plot 2/2t (where all interests in land comprising approximately 3,397 square metres of northbound highway (A38), scrubland and trees are sought)	Replacement Land
2	2/5	All interests in land comprising approximately 22 square metres of woodland and cycleway west of the A38 Kingsway roundabout	Open Space
2	2/6	Temporary possession and use of land comprising approximately 397 square metres of woodland and cycleway west of the A38 Kingsway roundabout	Open Space
2	Part of 2/7a	Temporary possession of 396 square metres of plot 2/6 (where temporary possession and use of land and acquisition of rights over land comprising 482 square metres of woodland south of Greenwich Drive South and west of the A38 Kingsway roundabout is sought)	Open Space





Land Plans Sheet No.	Plot Ref	Description of Land	Land The Acquisition of which Is Subject To Special Parliamentary Procedure, Is Special Category Land Or Is Replacement Land
2	Part of 2/7b	Permanent acquisition of 508 square metres and temporary occupation of 329 square metres of plot 2/7b (where all interests in land comprising approximately 837 square metres of woodland and cycleway south of Greenwich Drive South and west of the A38 Kingsway roundabout are sought)	Open Space
2	2/8	Temporary possession and use of land and acquisition of rights over land comprising approximately 96 square metres of amenity land and footway south of Greenwich Drive South	Open Space
2	Part of 2/10	Permanent acquisition of 258 square metres and temporary occupation of 79 square metres of plot 2/10 (where all interests in land comprising approximately 337 square metres of footway, parkland, cycleway and woodland south of Greenwich Drive South and west of the A38 Kingsway roundabout are sought)	Open Space
	0//		
3	3/1u	All interests in land comprising approximately 725 square metres of boundary wall, parkland, trees and access road (Markeaton Park)	Open Space



Land Plans Sheet No.	Plot Ref	Description of Land	Land The Acquisition of which Is Subject To Special Parliamentary Procedure, Is Special Category Land Or Is Replacement Land
3	3/1v	Temporary possession and use of land comprising approximately 11,374 square metres of parkland (Markeaton Park)	Open Space
3	Part of 3/1w	Temporary possession of 2,267 square metres of plot 3/1w (where temporary possession and use of land and acquisition of rights over land comprising approximately 2,269 square metres of access road, footway parkland and public toilets (Markeaton Park) is sought)	Open Space
3	3/1x	Temporary possession and use of land and acquisition of rights over land comprising approximately 198 square metres of highway verge and footway (Markeaton Park)	Open Space
3	Part of 3/1y	Permanent acquisition of 7 square metres and temporary occupation of 296 square metres of plot 3/1y (where all interests in land comprising approximately 9,205 square metres of highway (A38) and Queensway footway, cycleway, verge, and trees (Markeaton Roundabout) are sought)	Open Space
3	Part of 3/1y	605 square metres of plot 3/1y (where all interests in land comprising approximately 9,205 square metres of highway (A38) and Queensway footway, cycleway, verge, and trees (Markeaton Roundabout) are sought)	Replacement Land



Land Plans Sheet No.	Plot Ref	Description of Land	Land The Acquisition of which Is Subject To Special Parliamentary Procedure, Is Special Category Land Or Is Replacement Land
3	3/1z	All interests in land comprising approximately 10 square metres of footway (A38)	Open Space
3	3/1aa	Temporary possession and use of land and acquisition of rights over land comprising approximately 649 square metres of parkland (Markeaton Park) and access	Open Space
3	3/21	All interests in land comprising approximately 171 square metres of verge and access road (Markeaton Park)	Open Space
3	3/2m	All interests in land comprising approximately 3 square metres of footway (A52)	Open Space
3	3/2n	Permanent use of 1 square metre and temporary possession of 11 square metres of plot 3/2n (where all interests in land comprising approximately 12 square metres of footway (A52) are sought)	Open Space
3	3/2q	All interests in land comprising approximately 79 square metres of highway (A38)	Open Space
3	Part of 3/2r	Temporary acquisition of 206 square metres of plot 3/2r (where all interests in land comprising approximately 356 square metres of highway (A38), verge and footway are sought)	Open Space





Land Plans Sheet No.	Plot Ref	Description of Land	Land The Acquisition of which Is Subject To Special Parliamentary Procedure, Is Special Category Land Or Is Replacement Land
3	Part of 3/2r	98 square metres of plot 3/2r (where all interests in land comprising approximately 356 square metres of highway (A38), verge and footway are sought)	Replacement Land
3	3/22c	All interests in land comprising approximately 93 square metres of amenity land to the rear of 8 Queensway	Replacement Land
3	Part of 3/23	303 square metres of plot 3/23 (where all interests in land comprising approximately 1,022 square metres of garden and buildings (2 Queensway) are sought)	Replacement Land
3	Part of 3/24	248 square metres of plot 3/24 (where all interests in land comprising approximately 679 square metres of garden and buildings (4 Queensway) are sought)	Replacement Land
3	Part of 3/25	206 square metres of plot 3/25 (where all interests in land comprising approximately 507 square metres of garden and buildings (6 Queensway) are sought)	Replacement Land
3	Part of 3/26	146 square metres of plot 3/26 (where all interests in land comprising approximately 498 square metres of garden and building (8 Queensway) are sought)	Replacement Land





Land Plans Sheet No.	Plot Ref	Description of Land	Land The Acquisition of which Is Subject To Special Parliamentary Procedure, Is Special Category Land Or Is Replacement Land
3	Part of 3/27	389 square metres of plot 3/27 (where all interests in land comprising approximately 944 square metres of garden and buildings (10 Queensway) are sought)	Replacement Land
4	Part 4/1a	2,072 square metres of plot 4/1a (where all interests in land comprising approximately 20,273 square metres of highway (A38, southbound slip-road to Keddleston Road), footway, cycleway, parkland, verge, and trees are sought)	Open Space
4	Part 4/1a	4 square metres of plot 4/1a (where all interests in land comprising approximately 20,273 square metres of highway (A38, southbound slip-road to Keddleston Road), footway, cycleway, parkland, verge, and trees are sought)	Replacement Land
4	4/1b	Temporary possession and use of land and acquisition of rights over land comprising approximately 3,693 square metres of parkland, verge, trees and footway (A38 Queensway)	Open Space
4	4/1c	Temporary possession and use of land comprising approximately 4,110 square metres of parkland and trees (Markeaton Park)	Open Space



Land Plans Sheet No.	Plot Ref	Description of Land	Land The Acquisition of which Is Subject To Special Parliamentary Procedure, Is Special Category Land Or Is Replacement Land
4	4/1d	Temporary possession and use of land and acquisition of rights over land comprising approximately 1,915 square metres of parkland and trees (A38)	Open Space
4	4/1e	All interests in land comprising approximately 376 square metres of parkland, footway and trees (Markeaton Park) are sought)	Open Space
4	Part of 4/1e	Permanent acquisition of 122 square metres and temporary possession of 253 square metres of plot 4/1e (where all interests in land comprising approximately 376 square metres of parkland, footway and trees (Markeaton Park) are sought))	Open Space
4	Part of_4/1f	Temporary possession of 5,247 square metres of plot 4/1f (where temporary possession and use of land comprising approximately 6,220 square metres of grassland, trees, cycleway and footway (Markeaton Lodge) is sought)	Open Space
4	Part of 4/1g	Permanent acquisition of 131 square metres and temporary possession of 191 square metres of plot 4/1g (where all interests in land comprising approximately 322 square metres of parkland (Markeaton Park) are sought)	Open Space





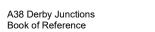
Land Plans Sheet No.	Plot Ref	Description of Land	Land The Acquisition of which Is Subject To Special Parliamentary Procedure, Is Special Category Land Or Is Replacement Land
4	Part of 4/1h	Temporary possession of 11,036 square metres of plot 4/1h (where temporary possession and use of land comprising approximately 11,037 square metres of parkland, trees, brook and lake (Markeaton Park) is sought)	Open Space
4	Part of 4/2a	Permanent acquisition of 1,036 square metres and temporary possession of 1,296 square metres of plot 4/2a (where all interests in land comprising approximately 9,929 square metres of highway (A38 and northbound slip-road Keddleston Road) and verge are sought)	Open Space
4	Part of 4/2a	45 square metres of plot 4/2a (where all interests in land comprising approximately 9,929 square metres of highway (A38 and northbound slip-road Keddleston Road) and verge are sought)	Replacement Land
4	Part of 4/2b	236 square metres of plot 4/2b (where all interests in land comprising approximately 553 square metres of garden and buildings (20 Queensway) are sought)	Replacement Land
4	Part of 4/2c	278 square metres of plot 4/2c (where all interests in land comprising approximately 591 square metres of garden and buildings (22 Queensway) are sought)	Replacement Land



Land Plans Sheet No.	Plot Ref	Description of Land	Land The Acquisition of which Is Subject To Special Parliamentary Procedure, Is Special Category Land Or Is Replacement Land
4	Part of 4/2d	322 square metres of plot 4/2d (where all interests in land comprising approximately 606 square metres of garden and buildings (24 Queensway) are sought)	Replacement Land
4	Part of 4/2e	Permanent acquisition of 6 square metres and temporary occupation of 2 square metres of plot 4/2e (where all interests in land comprising approximately 8 square metres of column supporting pedestrian bridge (A38) are sought)	Open Space
4	Part 4/2e	1 square metre of plot 4/2e (where all interests in land comprising approximately 8 square metres of column supporting pedestrian bridge (A38) are sought)	Replacement Land
4	4/2f	Permanent acquisition of 7 square metres and temporary occupation of 1 square metres of plot 4/2f (where all interests in land comprising approximately 8 square metres of column supporting pedestrian bridge (A38) are sought)	Open Space
4	Part of 4/2g	Permanent acquisition of 5 square metres and temporary occupation of 1 square metres of plot 4/2g (where all interests in land comprising approximately 8 square metres of	Open Space



Land Plans Sheet No.	Plot Ref	Description of Land	Land The Acquisition of which Is Subject To Special Parliamentary Procedure, Is Special Category Land Or Is Replacement Land
		column supporting pedestrian bridge (A38) are sought)	
4	Part of 4/2g	2 square metres of plot 4/2g (where all interests in land comprising approximately 8 square metres of column supporting pedestrian bridge (A38) are sought)	Replacement Land
4	Part of 4/2h	Permanent acquisition of 30 square metres and temporary occupation of 31 square metres of plot 4/2h (where all interests in land comprising approximately 80 square metres of ramp to pedestrian bridge (A38) are sought)	Open Space
4	Part of 4/2h	19 square metres of plot 4/2h (where all interests in land comprising approximately 80 square metres of ramp to pedestrian bridge (A38) are sought)	Replacement Land
4	Part of 4/2i	Permanent acquisition of 6 square metres and temporary occupation of 1 square metres of plot 4/2i (where all interests in land comprising approximately 7 square metres of column supporting pedestrian bridge (A38) are sought)	Open Space
4	Part of 4/2j	Permanent acquisition of 3 square metres and temporary occupation of 1 square metres of plot 4/2j (where all interests in land comprising approximately 8 square metres of	Open Space





Land Plans Sheet No.	Plot Ref	Description of Land	Land The Acquisition of which Is Subject To Special Parliamentary Procedure, Is Special Category Land Or Is Replacement Land
		column supporting pedestrian bridge (A38) are sought)	
4	Part of 4/2j	3 square metres of plot 4/2j (where all interests in land comprising approximately 8 square metres of column supporting pedestrian bridge (A38) are sought)	Replacement Land
4	Part of 4/2k	Permanent acquisition of 110 square metres of plot 4/2k (where all interests in land comprising approximately 111 square metres of pedestrian bridge and ramp (A38) are sought)	Open Space
4	4/21	All interests in land comprising approximately 8 square metres of column supporting pedestrian bridge (A38)	Open Space
4	Part of 4/2m	Temporary occupation of 2 square metres of plot 4/2m (where all interests in land comprising approximately 8 square metres of column supporting pedestrian bridge (A38) are sought)	Open Space
4	Part of 4/2m	6 square metres of the plot 4/2m (where all interests in land comprising approximately 8 square metres of column supporting pedestrian bridge (A38) are sought)	Replacement Land





Land Plans Sheet No.	Plot Ref	Description of Land	Land The Acquisition of which Is Subject To Special Parliamentary Procedure, Is Special Category Land Or Is Replacement Land
4	Part of 4/2n	Temporary occupation of 2 square metres of plot 4/2n (where all interests in land comprising approximately 8 square metres of column supporting pedestrian bridge (A38) are sought)	Open Space
4	Part of 4/2n	5 square metres of plot 4/2n (where all interests in land comprising approximately 8 square metres of column supporting pedestrian bridge (A38) are sought)	Replacement Land
4	Part of 4/2o	Permanent acquisition of 0.48 square metres and temporary occupation of 2 square metres of plot 4/2o (where all interests in land comprising approximately 8 square metres of column supporting pedestrian bridge (A38) are sought)	Open Space
4	Part of 4/2o	5 square metres of plot 4/2o (where all interests in land comprising approximately 8 square metres of column supporting pedestrian bridge (A38) are sought)	Replacement Land
4	Part of 4/2p	Permanent acquisition of 7 square metres of plot 4/2p (where all interests in land comprising approximately 7 square metres of column supporting pedestrian bridge (A38) are sought)	Open Space



Land Plans Sheet No.	Plot Ref	Description of Land	Land The Acquisition of which Is Subject To Special Parliamentary Procedure, Is Special Category Land Or Is Replacement Land
4	Part of 4/3	419 square metres of plot 4/3 (where all interests in land comprising approximately 1,071 square metres of garden and buildings (12 Queensway) are sought)	Replacement Land
4	Part of 4/4	154 square metres of plot 4/4 (where all interests in land comprising approximately 420 square metres of garden and buildings (14 Queensway) are sought)	Replacement Land
4	Part of 4/5	85 square metres of plot 4/5 (where all interests in land comprising approximately 515 square metres of garden and buildings (16 Queensway) are sought)	Replacement Land
4	Part of 4/6	73 square metres of plot 4/6 (where all interests in land comprising approximately 634 square metres of garden and buildings (18 Queensway) are sought)	Replacement Land
4	Part of 4/7a	223 square metres of plot 4/7a (where all interests in land comprising approximately 524 square metres of access and school grounds between Queensway and the Royal School for the Deaf Derby are sought)	Replacement Land
4	Part of 4/7b	50 square metres of plot 4/7b (where temporary possession and use of land and acquisition of rights over land	Replacement Land



Land Plans Sheet No.	Plot Ref	Description of Land	Land The Acquisition of which Is Subject To Special Parliamentary Procedure, Is Special Category Land Or Is Replacement Land
		comprising approximately 1,086 square metres of school grounds (Royal School for the Deaf Derby) are sought)	
4	Part of 4/7c	388 square metres of plot 4/7c (where all interests in land comprising approximately 388 square metres of sensory garden and school grounds to the south east of 26 Queensway are sought)	Replacement Land
4	4/7d	Temporary possession and use of land comprising approximately 1,129 square metres of parkland and pond (Markeaton Lodge)	Open Space
4	Part of 4/8	223 square metres of plot 4/8 (where all interests in land comprising approximately 537 square metres of garden and buildings (26 Queensway) are sought)	Replacement Land
4	Part of 4/9	190 square metres of plot 4/9 (where all interests in land comprising approximately 397 square metres of vacant building plot the east of 26 Queensway are sought)	Replacement Land
4	Part of 4/10	271 square metres of plot 4/10 (where all interests in land comprising approximately 466 square metres of garden and buildings (30 Queensway) are sought)	Replacement Land





Land Plans Sheet No.	Plot Ref	Description of Land	Land The Acquisition of which Is Subject To Special Parliamentary Procedure, Is Special Category Land Or Is Replacement Land
4	Part of 4/11	171 square metres of plot 4/11 (where all interests in land comprising approximately 172 square metres of school grounds to the south-east of 30 Queensway are sought)	Replacement Land
4	Part of 4/12	857 square metres of plot 4/12 (where all interests in land comprising approximately 1,067 square metres of garden and buildings (32 Queensway) are sought)	Replacement Land
4	Part of 4/13a	889 square metres of plot 4/13a (where all interests in land comprising approximately 1,264 square metres of grassland and trees (Markeaton Lodge) are sought)	Replacement Land
4	Part of 4/14	Permanent acquisition of 417 square metres and temporary possession of 906 square metres of plot 4/14 (where all interests in land comprising approximately 1,360 square metres of land, footway and ramp to pedestrian bridge (A38) are sought)	Open Space
4	Part of 4/14	37 square metres of plot 4/14 (where all interests in land comprising approximately 1,360 square metres of land, footway and ramp to pedestrian bridge (A38) are sought)	Replacement Land





Land Plans Sheet No.	Plot Ref	Description of Land	Land The Acquisition of which Is Subject To Special Parliamentary Procedure, Is Special Category Land Or Is Replacement Land
4	Part of 4/15	Permanent acquisition of 487 square metres and temporary possession of 414 square metres of plot 4/15 (where all interests in land comprising approximately 598 square metres of land, footway and ramp to pedestrian bridge (A38) are sought)	Open Space
4	Part of 4/15	57 square metres of plot 4/15 (where all interests in land comprising approximately 598 square metres of land, footway and ramp to pedestrian bridge (A38) are sought)	Replacement Land
5	5/1	Temporary possession and use of land comprising approximately 85,363 square metres of lake and parkland at Markeaton Park	Open Space
5	5/2	Temporary possession and use of land comprising approximately 506 square metres of parkland at Markeaton Park	Open Space
5	Part of 5/3a	Temporary possession of 2,831 square metres of plot 5/3a (where all interests in land comprising approximately 4,236 square metres of open parkland, highway (A38) and verge are sought)	Open Space
7	Part of 7/1g	Temporary possession of 8,017 square feet of plot 7/1g (where temporary possession and use of land comprising	Open Space

Formatted Table

Formatted Table



Land Plans Sheet No.	Plot Ref	Description of Land	Land The Acquisition of which Is Subject To Special Parliamentary Procedure, Is Special Category Land Or Is Replacement Land
		approximately 16,736 square metres of scrubland, shrubs, trees and river bank of the River Derwent are sought)	